

- Previous direction received from the BCC
- Status
- Current activities
- Options to consider
- Direction discussion/next steps



- Continue flood response activities initiated in March 2017
- Initiate the development of a Closed Basin Flood Response Plan
- Initiate a Closed Basin Flood Mitigation Plan
- Pursue the application for a Federal Emergency Management Agency Hazard Mitigation Grant Program (HMGP)



- Continue flood response activities initiated in March 2017
 - Ongoing efforts to operate and maintain the protections put into place in 2017
- Initiate the development of a Closed Basin Flood Response Plan
 - Closed Basin Flood Response Plan has been completed
- Initiate a Closed Basin Flood Mitigation Plan
 - Consultant engineer has been engaged and has begun the update of the Regional Hazard Mitigation Plan to include Closed Basin Flooding
- Pursue the application for a Federal Emergency Management Agency Hazard Mitigation Grant Program (HMGP)
 - Application is in the final stages of submission





- Continue maintenance of existing temporary flood barriers
- Additional barriers addressing rising waters along the unprotected section of Pompe Way
 - Installation of water filled bladder system
- Continue response to storm water impacts as weather dictates
- Continue additional Sewer Treatment Plant protections
 - Includes oversight and coordination with NDEP
- Relocation of barrier system to Lemmon Drive to re-open the roadway from February lake rise
- Work with State partners on applications for the HMGP
- Coordinate work by City of Reno around Silver Lake to address potential impacts to County residents

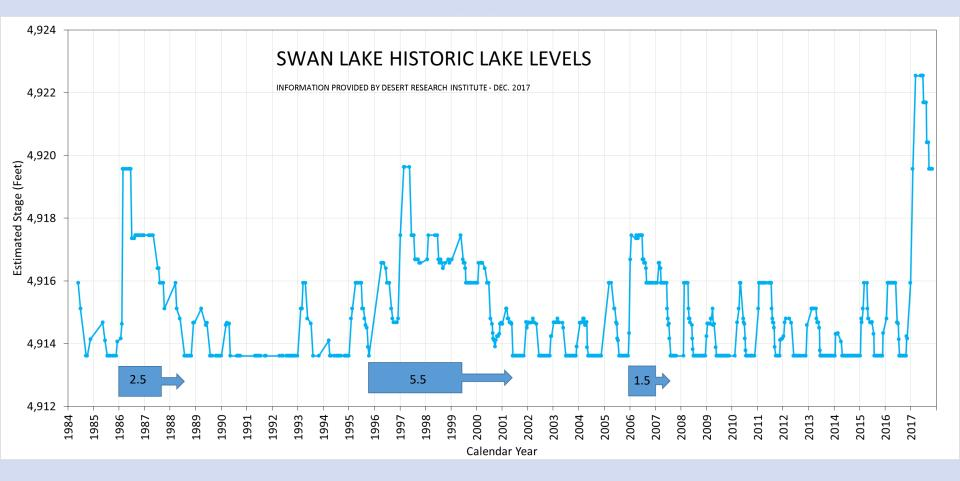




ment Peth: Securites/GISDATA/NorthValeveFlood/INPRASTRUCTURE FOR CSDVIESCO SURVEY ELEVATIONS 2019029.mid

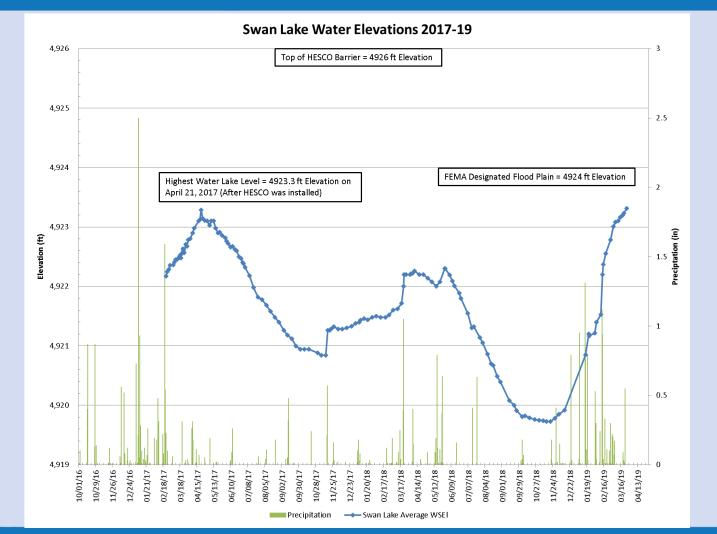


Historic lake elevations



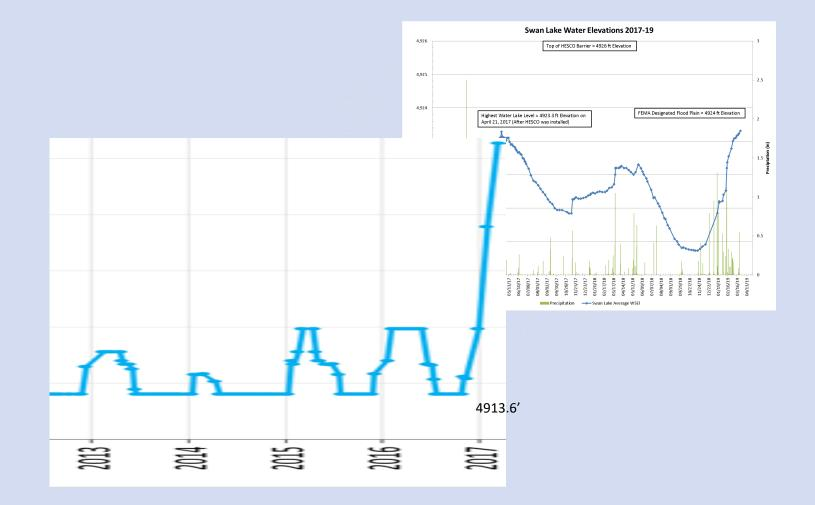


2017 event continued data collection





2017 event continued data collection





- Need policy direction so we can define the appropriate sustainable long term recommended solution
 - Necessary because not all variables are known
 - Example: Can anyone tell me how many apples I can buy if they cost \$0.45 each?
- Information to be vetted with Hazard Mitigation Plan engineers
- Plan to be brought back to the BCC which will include elements and their benefits, potential funding strategy/source, and schedule for completion



- Contain Swan Lake within a boundary created by Lemmon Drive on the east and north, Pompe Way to the west, and Lear Boulevard to the south
- Manage Swan Lake at an elevation to keep water off private property
- Allow Swan Lake to rise and fall with no interference



Discussion

- Discussion
- Direction
- Next Steps