

**TAX
DELINQUENT
PROPERTY
LIST
2018**

TAX DELINQUENT PROPERTIES - EXCLUSION FROM SALE

At the regular meeting of the Board of County Commissioners, Washoe County, Nevada, held on October 10, 2017, the Board ordered that the following tax delinquent parcels be excluded from sale due to their being existing streets, corridors to other properties, or related to drainage or subdivisions (Item No. BCC-5L)

<u>APN</u>	<u>STREET NAME</u>	<u>APN</u>	<u>STREET NAME</u>
001-122-20	Easement	083-471-22	Orr Ditch Easement
001-123-31	Easement	083-482-27	Orr Ditch Easement
001-161-17	Easement	083-491-17	Orr Ditch Easement
003-082-11	Sliver/Unbuildable	085-660-21	Unnamed Road
006-071-14	Sliver Parcel	085-660-34	Unnamed Road
007-083-52	Sliver Parcel	086-541-62	Sliver Parcel
010-361-48	Sliver Parcel	087-282-03	Drainage
017-241-05	Unbuildable	129-280-23	Easement
018-042-18	Walkway	129-280-24	Sliver lot
018-121-20	Unnamed Road	164-221-01	Drainage Easement
020-321-37	Neil Road	518-110-10	Unbuildable
027-341-28	Sliver Parcel	550-432-33	Sliver/Unbuildable
030-691-01	Easement/Drainage	552-164-14	Unnamed Road
031-241-33	Sliver Parcel	554-043-25	Sliver Parcel
031-392-29	Strip Parcel	568-031-01	Sliver/Unbuildable
033-152-07	Sliver		
039-490-14	Sliver Parcel		
040-720-20	Johnson Lane		
041-051-23	Unnamed Road		
050-220-02	Lake Drive		
050-234-48	Sliver Parcel		
051-313-07	Access Easement		
082-611-10	Sliver Parcel		

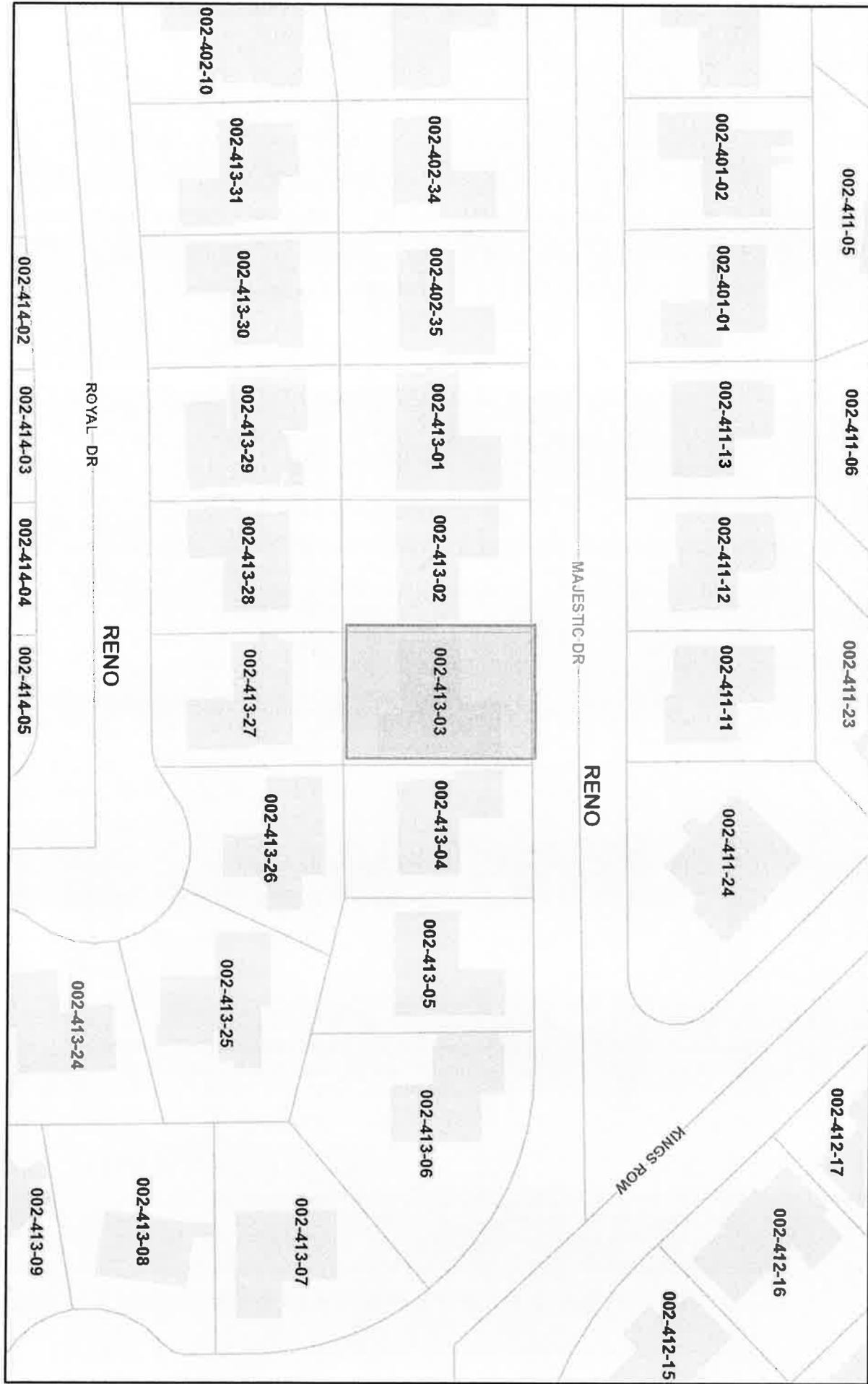
2018-2019 TAX SALE PARCEL LISTING

002-413-03 1290 MAJESTIC DR	066-260-02 UNSPECIFIED
002-433-14 2595 POLK ST	066-260-09 UNSPECIFIED
003-020-12 STOLTZ RD	074-201-45 UNSPECIFIED
003-020-42 VISTA RAFAEL PKWY	074-202-33 UNSPECIFIED
004-255-05 1502 OLIVER AVE	074-241-12 UNSPECIFIED
004-393-51 2146 CAMELLIA DR	074-441-39 UNSPECIFIED
004-402-07 2001 CITRON ST	074-441-66 UNSPECIFIED
005-083-11 2595 W 7TH ST	074-461-13 UNSPECIFIED
006-131-08 710 UNIVERSITY TER	074-530-08 PAIUTE LN
006-163-07 1565 CARLIN ST	074-530-09 PAIUTE LN
006-300-32 2300 DICKERSON RD	074-530-16 PARADISE LN
010-362-12 1505 W PLUMB LN	076-880-04 LESAKA RD
011-370-72 W COMMERCIAL ROW	076-880-08 LESAKA CT
013-384-20 825 BRENTWOOD DR	076-890-23 LESAKA RD
014-093-04 1325 NIXON AVE	076-890-32 EUSKERA DR
014-104-10 1461 LANDER ST	078-171-01 15800 RANCHO DR
015-281-34 ORANGE LN	078-211-11 185 APPALOOSA CIR
016-730-08 700 CLIFF TOP PARK WAY	078-271-24 CHOKECHERRY LN
016-762-04 GEIGER GRADE RD	078-361-12 2505 HAVEN WAY
016-764-11 GEIGER GRADE RD	080-315-09 11480 SITKA ST
017-320-14 16500 S VIRGINIA ST	080-431-05 458 COMPTON ST
020-421-09 1465 E PECKHAM LN	080-541-27 210 ARISTOCRAT WAY
021-132-05 2395 WALNUT ST	080-571-02 410 E PATRICIAN DR
021-321-04 4230 SPRING DR	082-083-10 N VIRGINIA ST
021-741-12 4559 CHINA ROSE CIR	082-615-12 NEWPORT LN
023-561-26 3055 CASHILL BLVD	084-180-02 293 5TH ST
024-242-08 4790 PINESPRINGS DR	085-281-38 210 BENT PINE CIR
025-180-70 595 SMITHRIDGE PARK	085-412-70 220 BRITTON LN
026-341-38 2365 SULLIVAN LN	085-432-10 212 PENELOPE DR
027-034-56 2657 16TH ST	085-542-16 185 STACI WAY
027-141-12 19TH ST	085-552-03 5530 PEARL DR
027-470-27 1727 YORK WAY	086-231-05 11570 OSAGE RD
028-163-04 381 ABBAY WAY	086-285-01 12200 JEAN WAY
028-301-07 2075 BUCKEY WAY	086-482-10 11210 WHITE SAGE DR
031-193-10 1832 H ST	086-754-11 13163 MOUNT LOGAN ST
031-222-31 1035 I ST	086-793-18 11192 GREEN MOUNTAIN ST
032-074-19 1715 D ST	087-113-01 17980 COLD SPRINGS DR
033-072-31 328 J ST	087-142-10 3625 HUMMINGBIRD DR
033-243-10 595 5TH ST	087-390-07 11177 SILVER KNOLLS BLVD
033-321-15 634 OAKWOOD DR	088-202-27 6955 PONTIAC DR
035-120-08 50 BUTTERCUP CIR	090-281-03 7874 TREASURE COVE CT
039-043-03 5225 CRYSTAL VISTA LN	122-090-29 549 LAKESHORE BLVD
049-351-13 752 ZOLEZZI LN	124-032-17 331 WINDING WAY
050-234-48 UNSPECIFIED	130-336-02 STATE ROUTE 28
055-168-11 32 BELLEVUE RD	130-336-06 STATE ROUTE 28
066-090-27 UNSPECIFIED	130-336-09 STATE ROUTE 28

2018-2019 TAX SALE PARCEL LISTING

130-337-03 STATE ROUTE 28	
142-321-62 17000 WEDGE PKWY 823	
152-181-05 5396 VENTANA PKWY	
162-082-02 12575 OAK GLEN DR	
200-363-08 6353 WALNUT CREEK RD	
204-513-02 2408 CRESTONE DR	
402-100-16 South D'ANDREA PKWY	
402-100-18 South D'ANDREA PKWY	
402-100-52 South D'ANDREA PKWY	
402-100-53 South D'ANDREA PKWY	
402-100-54 South D'ANDREA PKWY	
402-100-58 2351 South D'ANDREA PKWY	
506-030-08 5820 SUNDOWN DR	
512-143-13 4787 CHERT CT	
514-121-04 1495 GIANNOTTI DR	
522-491-04 2880 BILLIE DOVE CT	
524-081-09 3244 PALACIO CT	
534-471-04 9495 CORDOBA BLVD	
538-067-10 11885 ANTHEM DR	
550-072-09 11545 CAMEL ROCK DR	
550-532-07 9232 LONE WOLF CIR	
552-241-19 8780 PALOMA WAY	
554-075-25 6794 FLOWER ST	
560-012-04 7655 E KEY LARGO CT	
566-051-03 18181 LAKE HILLS CT	
570-241-01 350 MEDGAR AVE	

002-413-03

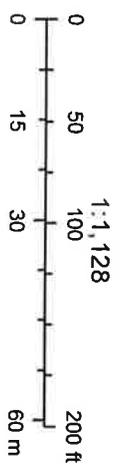


June 12, 2018

polygonLayer

Override 1

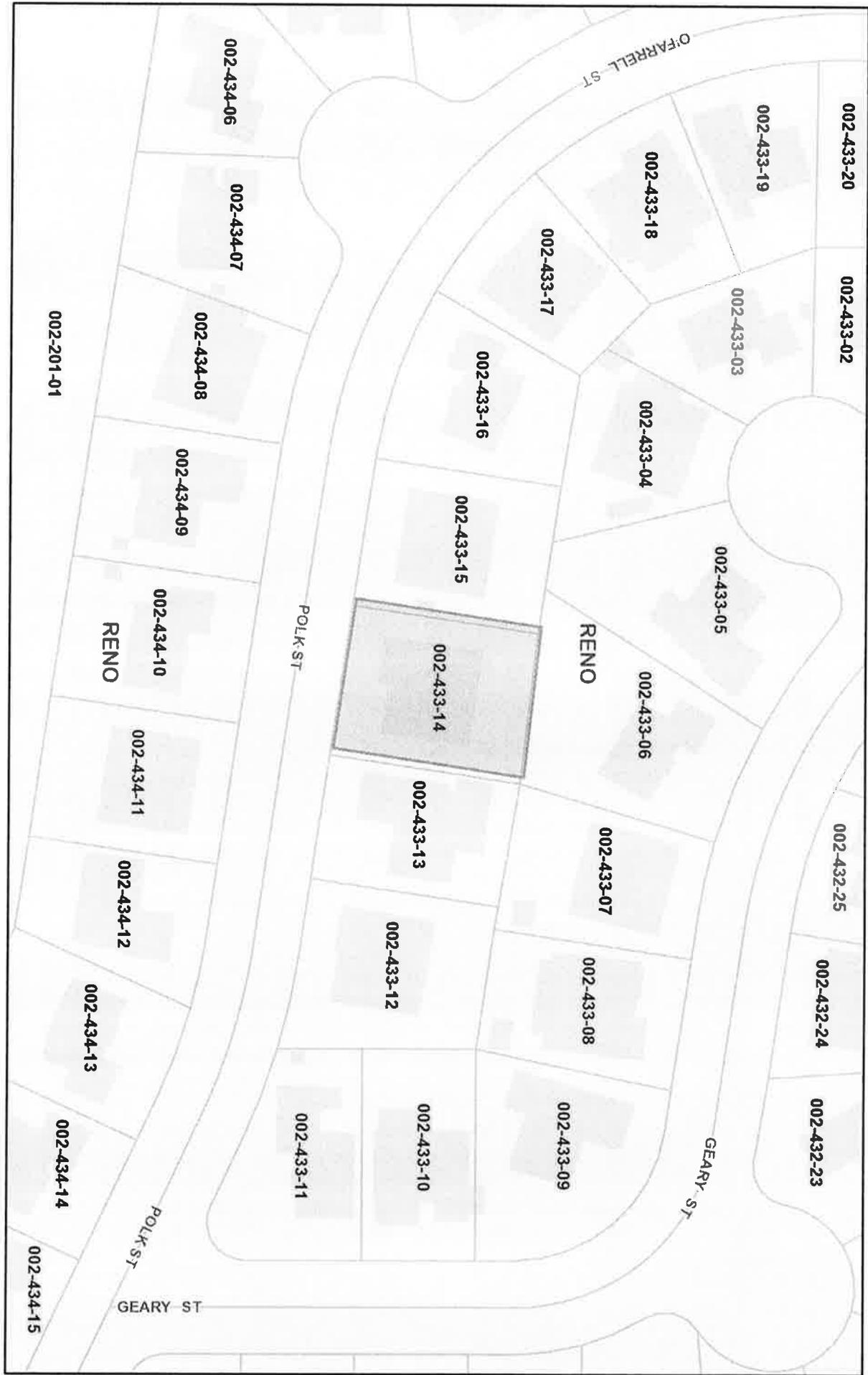
APN



This information for illustrative purposes only. Not be used for boundary resolution or location and not intended to be used for measurement, calculation, or delineation.

Washoe County GIS

002-433-14

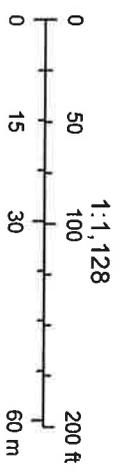


June 12, 2018

polygonLayer

Override 1

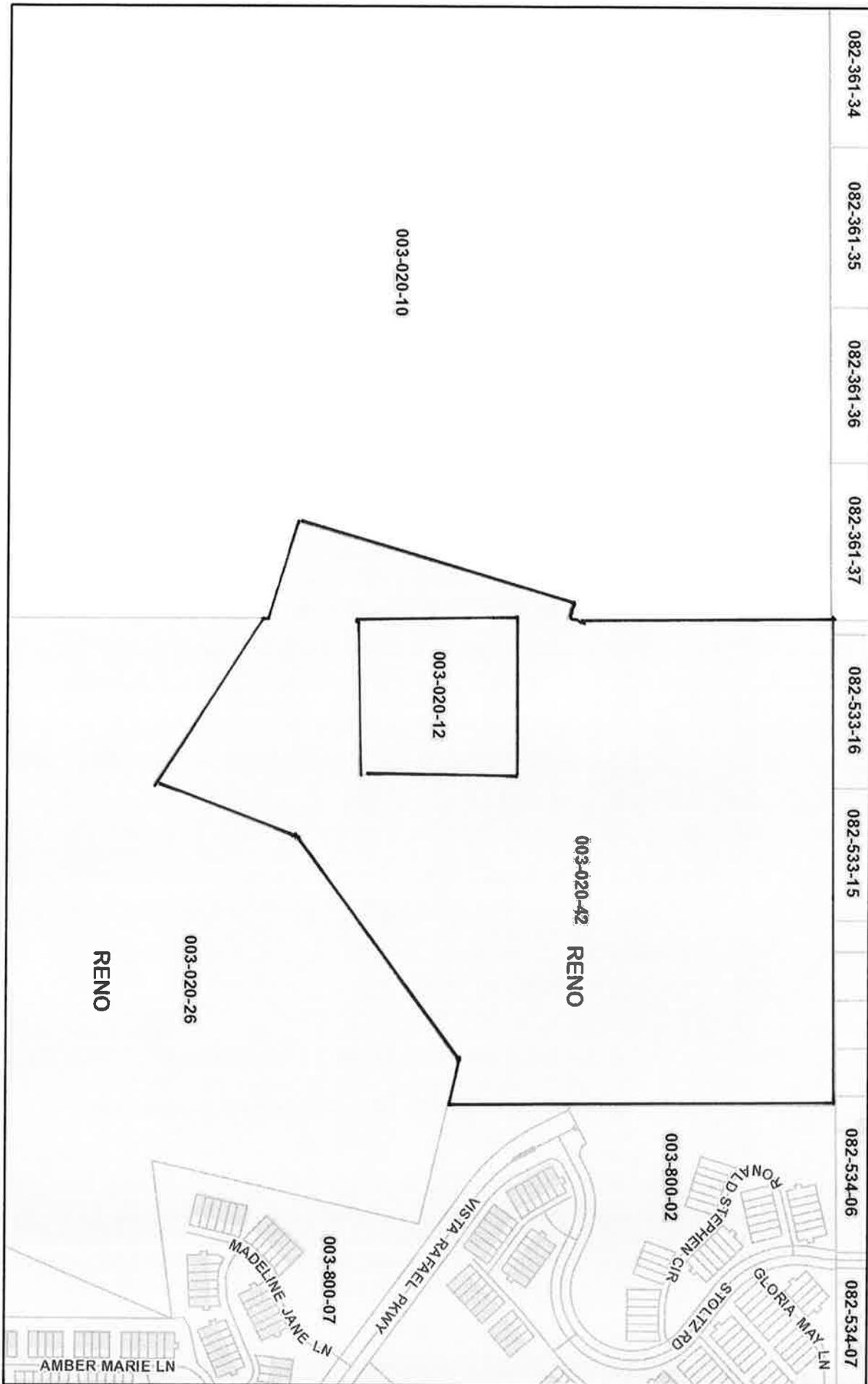
APN



Washoe County GIS

This information for illustrative purposes only. Not be used for boundary resolution or location and not intended to be used for measurement, calculation, or delineation.

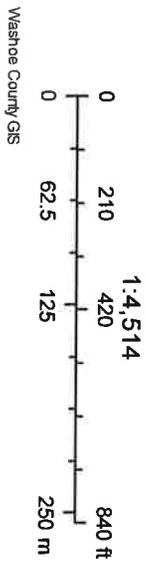
003-020-12 & 003-020-42



082-361-34	082-361-35	082-361-36	082-361-37	082-533-16	082-533-15	082-534-06	082-534-07
------------	------------	------------	------------	------------	------------	------------	------------

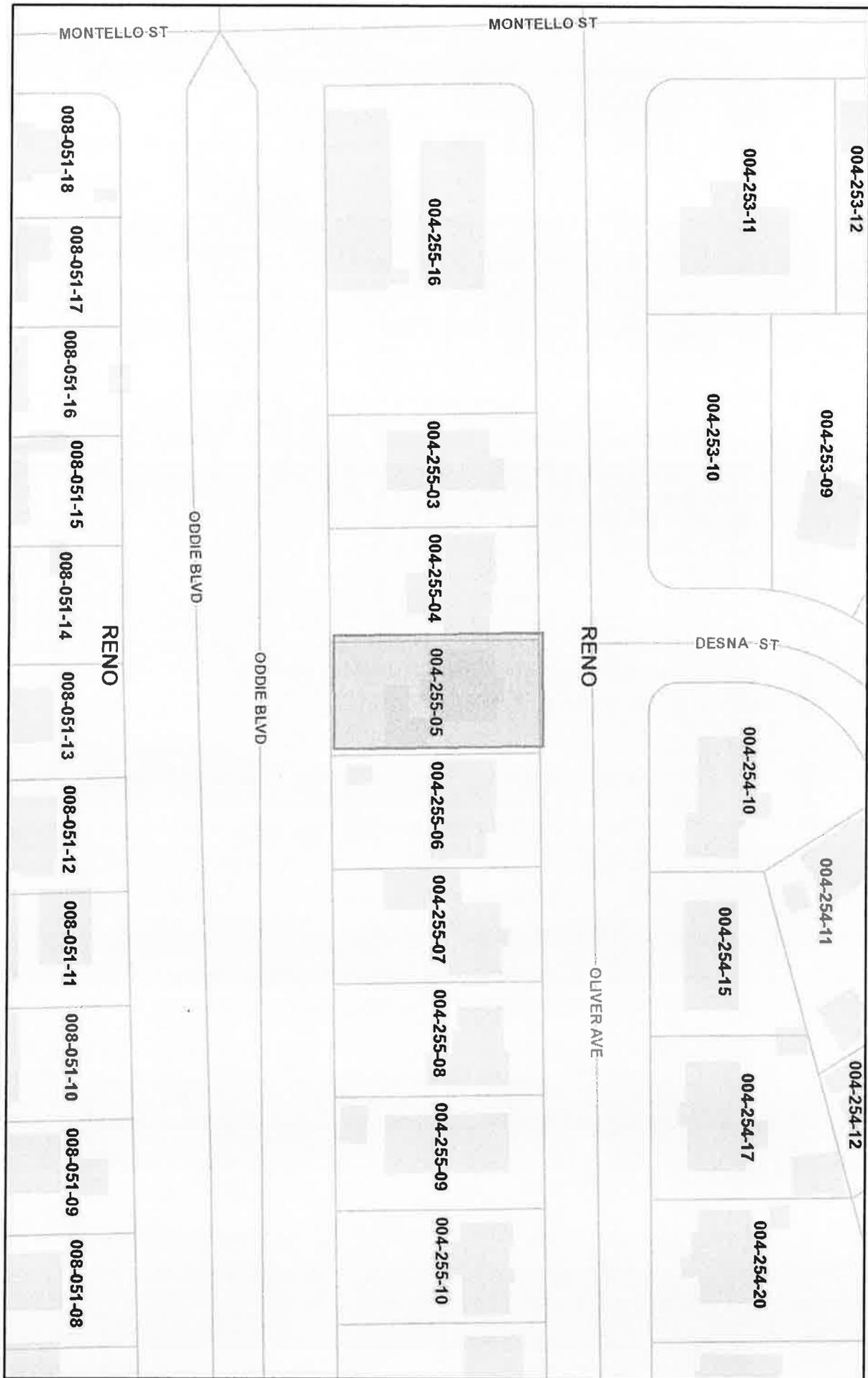
June 12, 2018

APN



This information for illustrative purposes only. Not be used for boundary resolution or location and not intended to be used for measurement, calculation, or delineation.

004-255-05

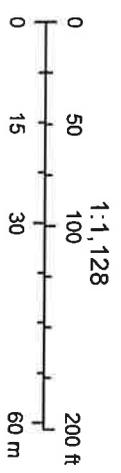


June 12, 2018

polygonLayer

Override 1

APN



Washoe County GIS

This information for illustrative purposes only. Not be used for boundary resolution or location and not intended to be used for measurement, calculation, or delineation.

004-393-51

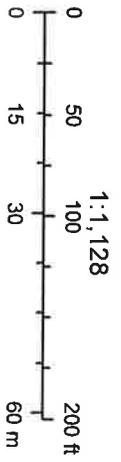


June 25, 2018

polygonLayer

Override 1

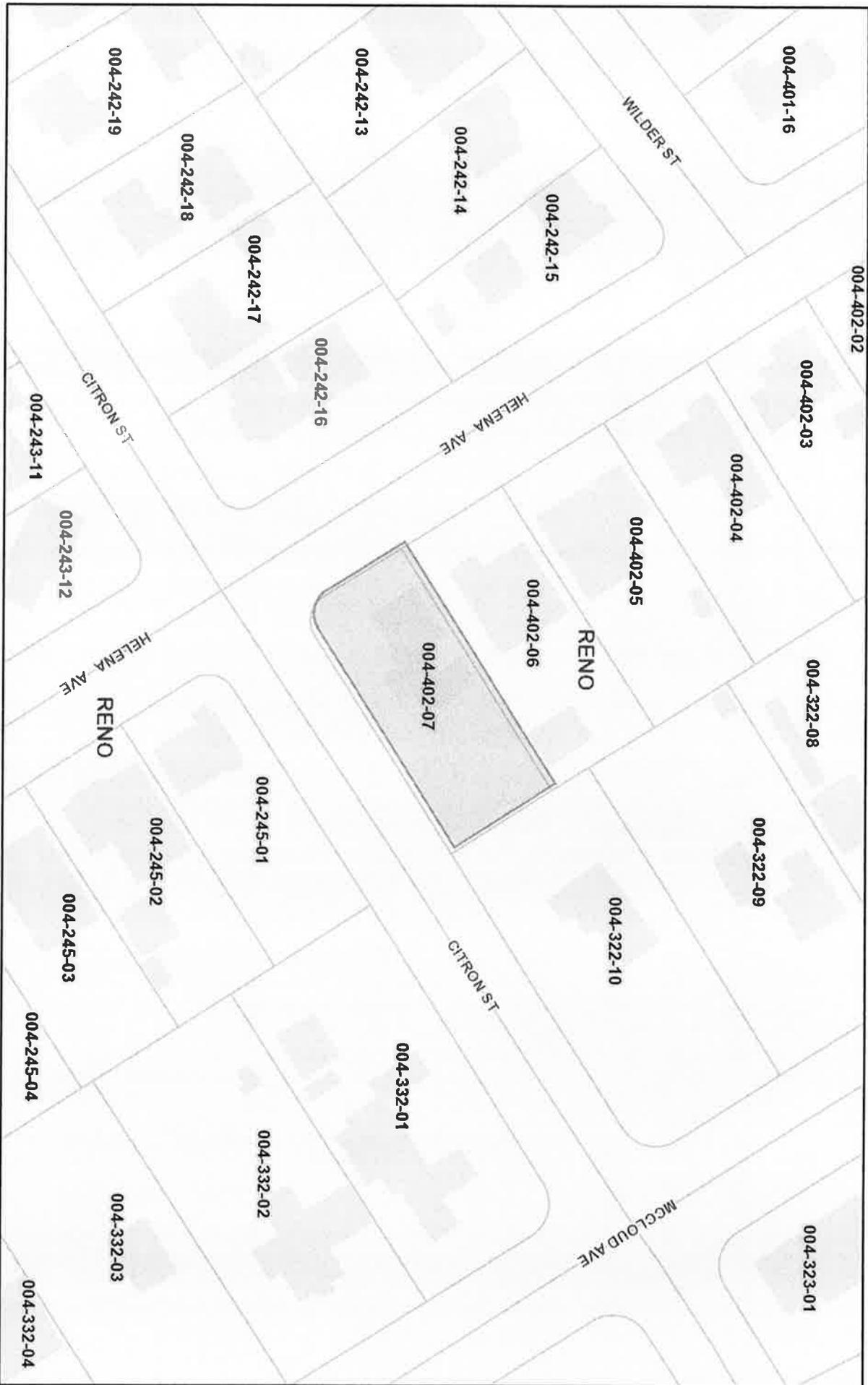
APN



This information for illustrative purposes only. Not be used for boundary resolution or location and not intended to be used for measurement, calculation, or delineation.

Washoe County GIS

004-402-07

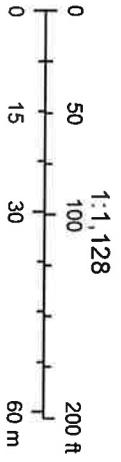


June 12, 2018

polygonLayer

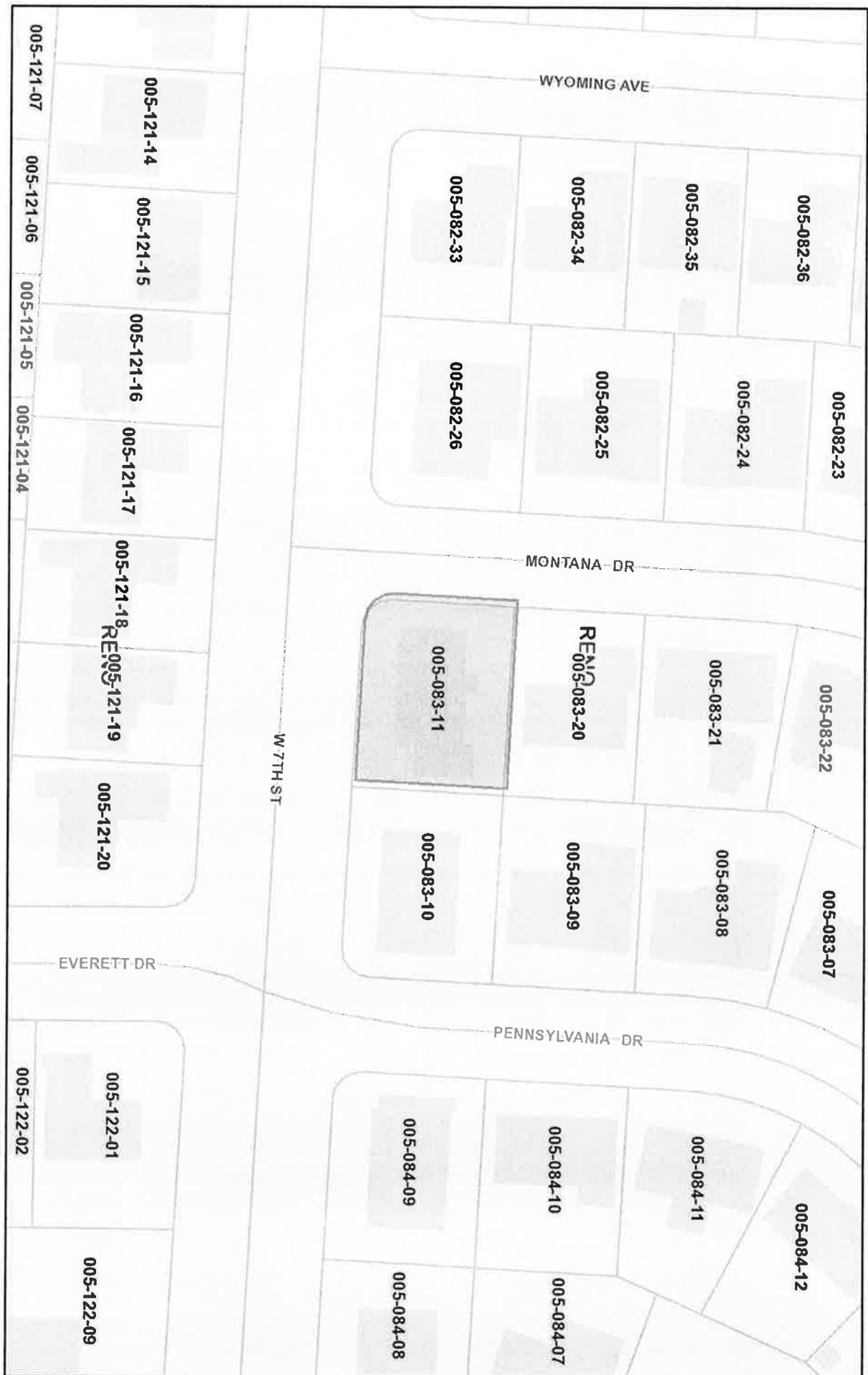
Override 1

APN



This information for illustrative purposes only. Not be used for boundary resolution or location and not intended to be used for measurement, calculation, or delineation.

005-083-11

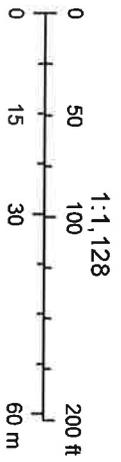


June 12, 2018

polygonLayer

Override 1

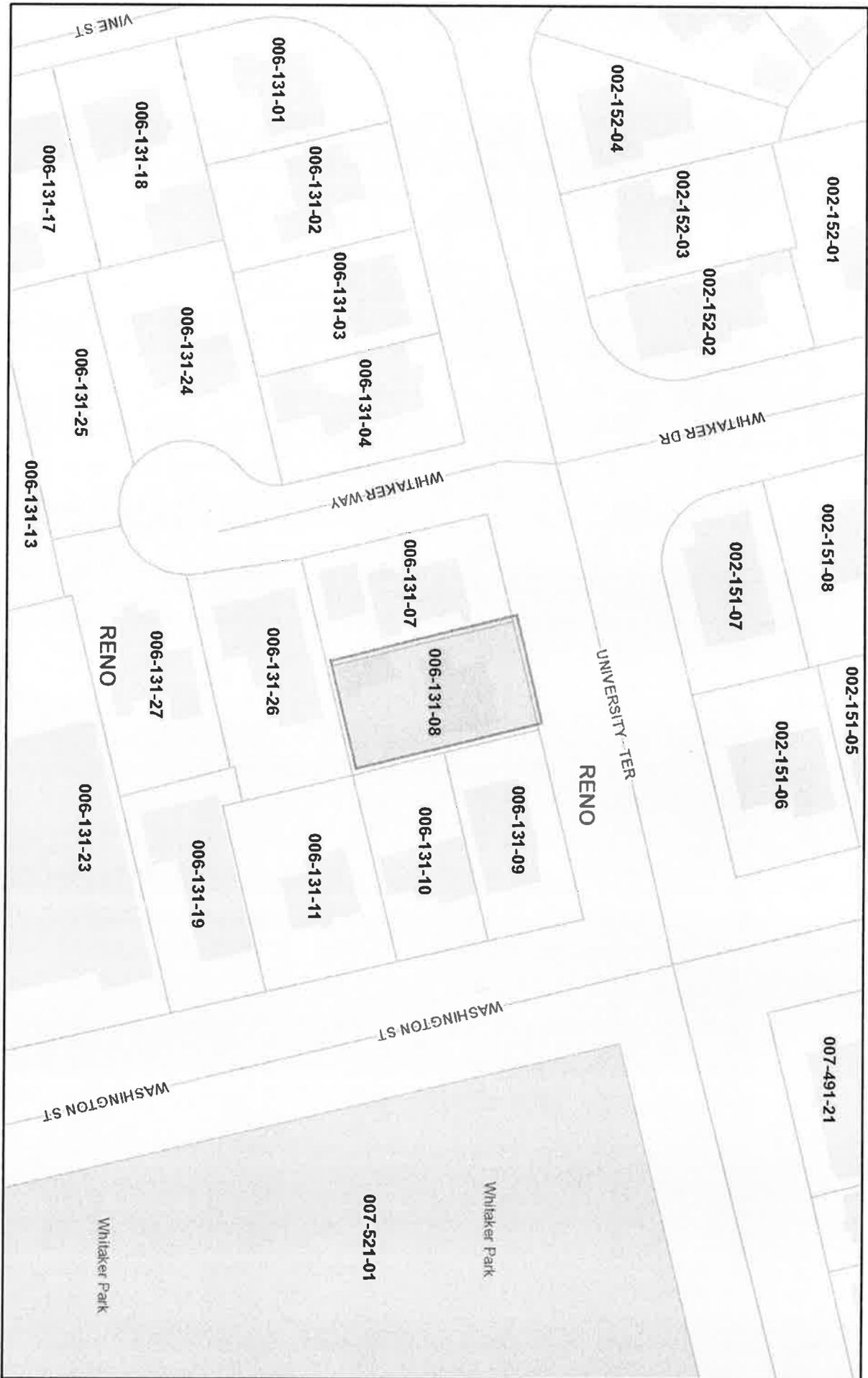
APN



Washoe County GIS

This information for illustrative purposes only. Not be used for boundary resolution or location and not intended to be used for measurement, calculation, or delineation.

006-131-08

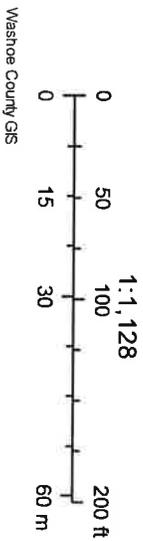


June 12, 2018

polygonLayer

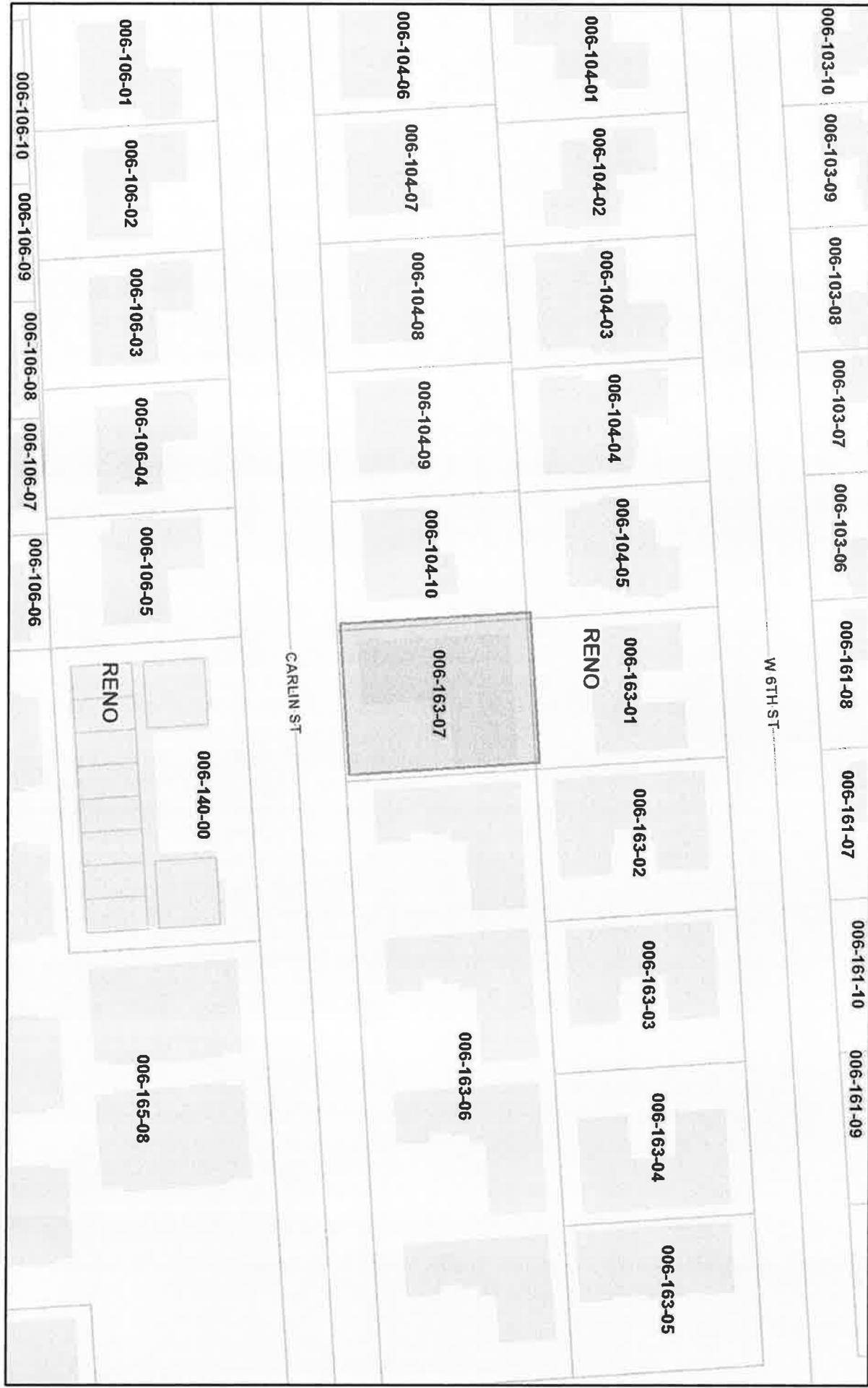
Override 1

APN



This information for illustrative purposes only. Not be used for boundary resolution or location and not intended to be used for measurement, calculation, or delineation.

006-163-07

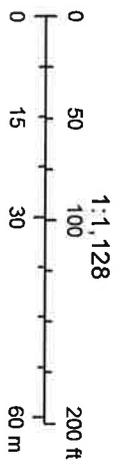


June 12, 2018

polygonLayer

Override 1

APN



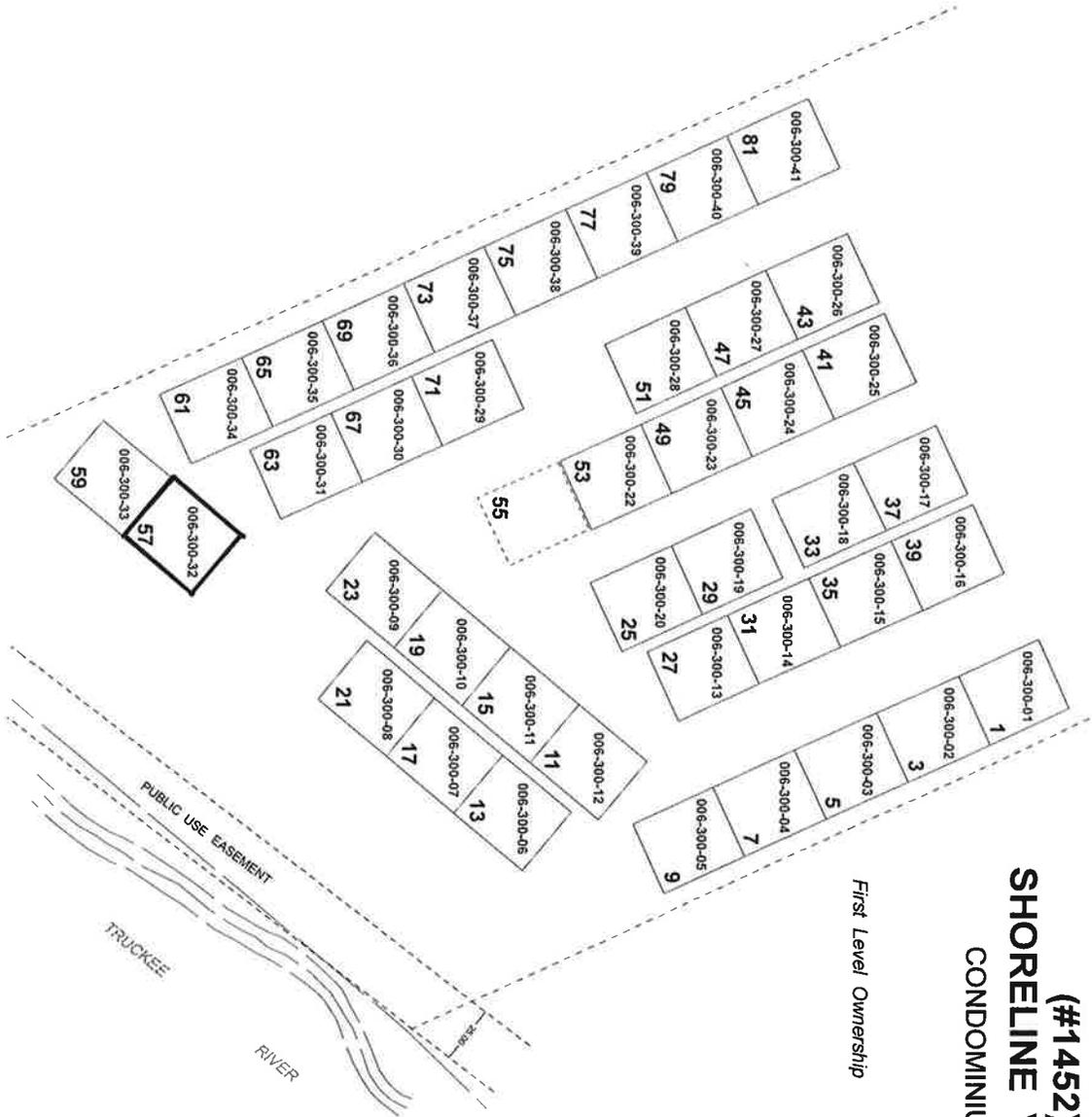
Washoe County GIS

This information for illustrative purposes only. Not be used for boundary resolution or location and not intended to be used for measurement, calculation, or delineation.

Assessor's Map Number
006-30-S1

(#1452) SHORELINE VILLAS CONDOMINIUMS

First Level Ownership

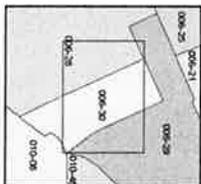
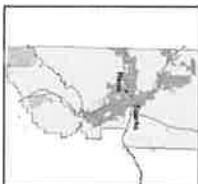


STATE OF NEVADA
WASHOE COUNTY
ASSESSOR'S OFFICE
Joshua G. Wilson, Assessor

1001 East Main Street
Reno, Nevada 89512
(775) 326-2233



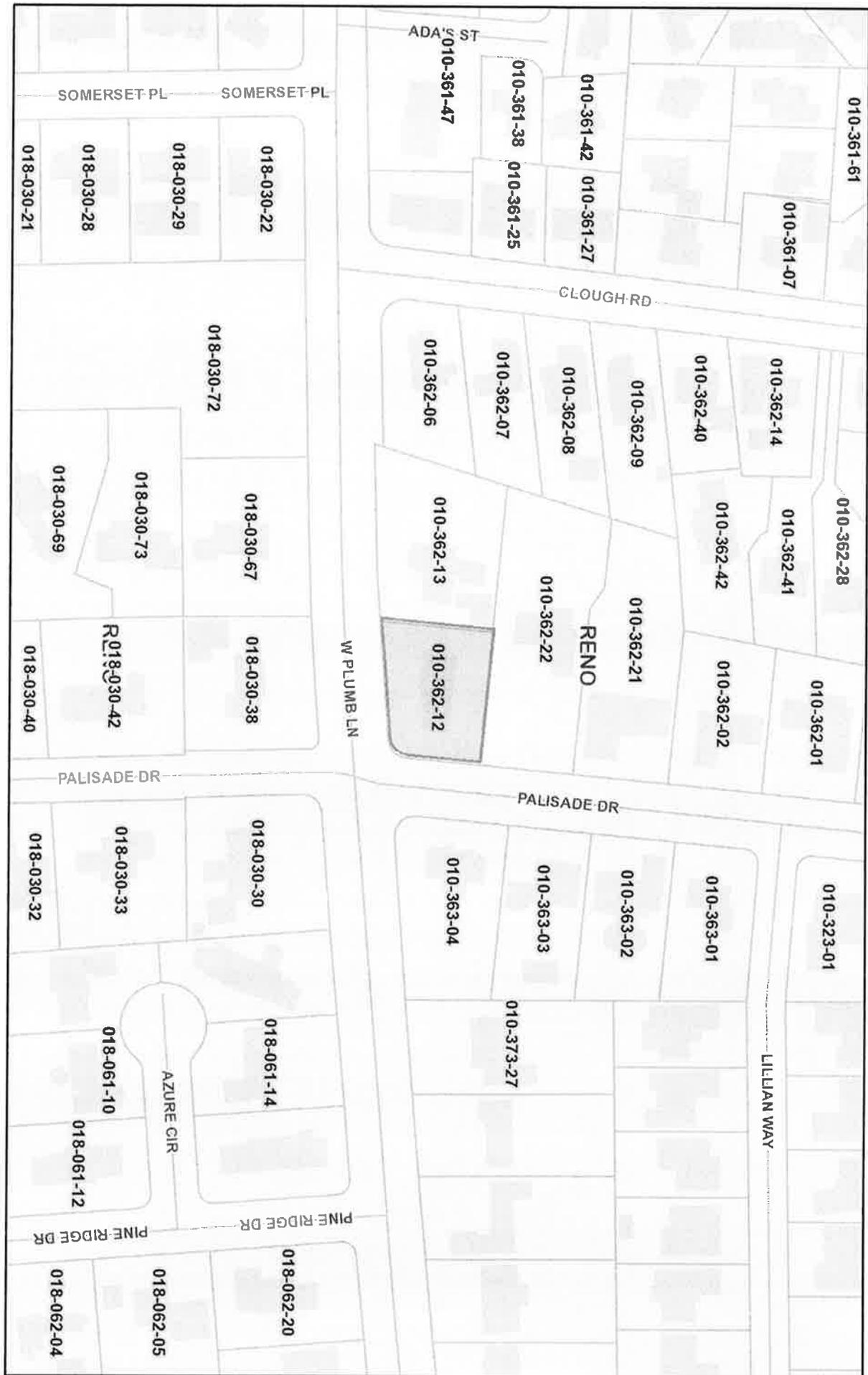
0 10 20 30 40 50
Feet
1 inch = 50 feet



created by: TW/T 09/01/2013
last updated: _____
data previously shown on map(s)

NOTE: This map was prepared for the use of the Assessor's Office and is not intended for any other purpose. It does not represent a survey of the premises. No liability is assumed for any error or inaccuracy of the data obtained hereon.

010-362-12

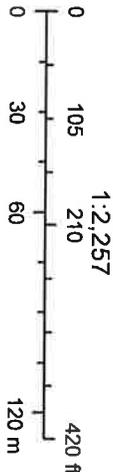


June 12, 2018

polygonLayer

Override 1

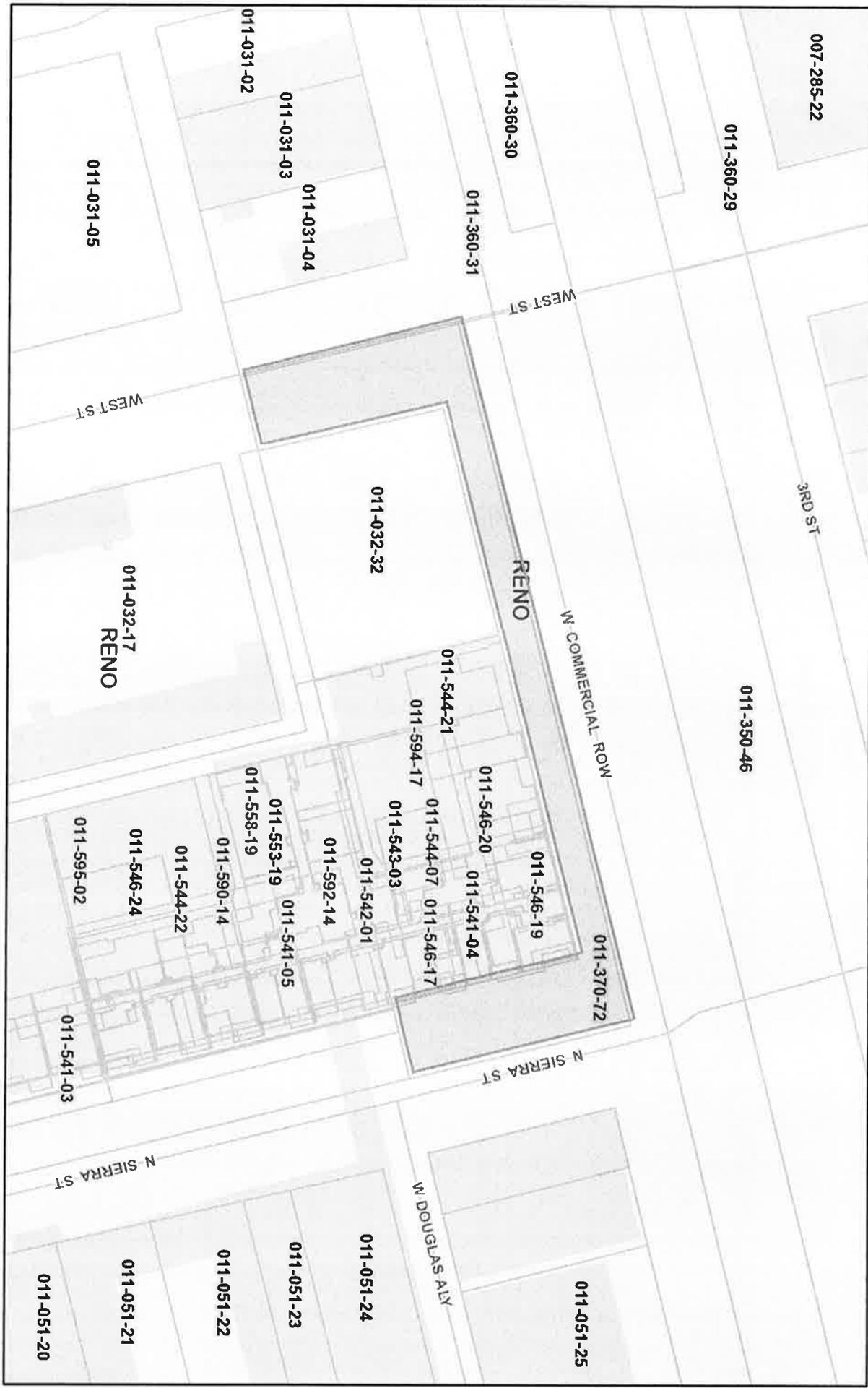
APN



Washoe County GIS

This information for illustrative purposes only. Not be used for boundary resolution or location and not intended to be used for measurement, calculation, or delineation.

011-370-72

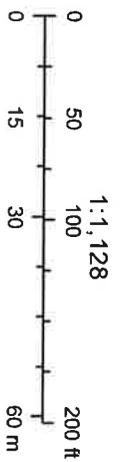


June 12, 2018

polygonLayer

Override 1

APN



This information for illustrative purposes only. Not be used for boundary resolution or location and not intended to be used for measurement, calculation, or delineation.

013-384-20

BROADWAY BLVD

RENO

BRENTWOOD DR

YORI AVE

YORI AVE

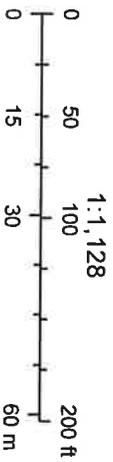


June 12, 2018

polygonLayer

Override 1

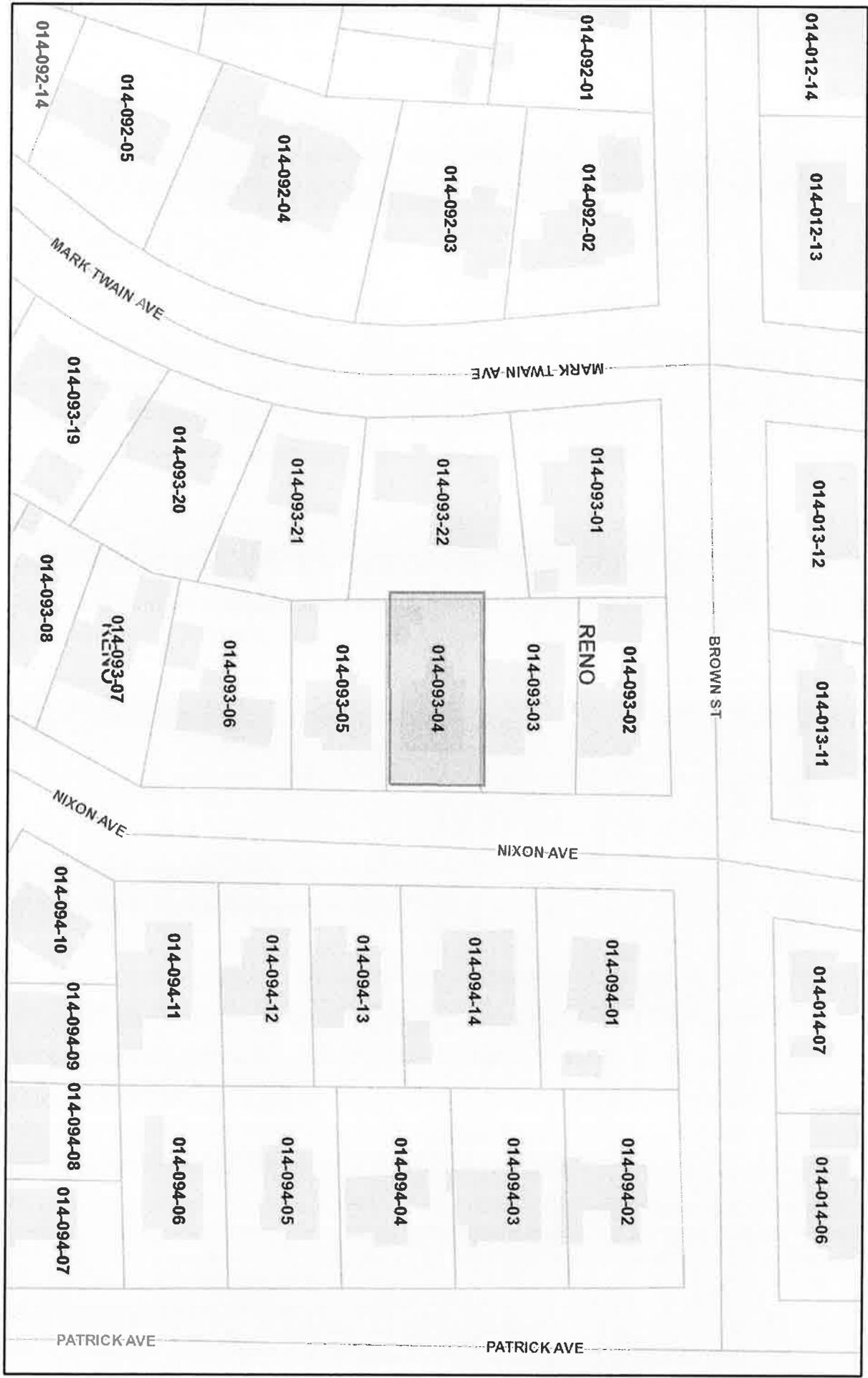
APN



Washoe County GIS

This information for illustrative purposes only. Not be used for boundary resolution or location and not intended to be used for measurement, calculation or delineation.

014-093-04

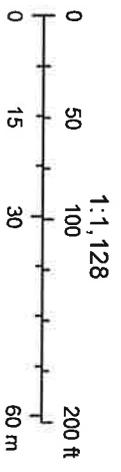


June 12, 2018

polygonLayer

Override 1

APN



Washoe County GIS

This information for illustrative purposes only. Not be used for boundary resolution or location and not intended to be used for measurement, calculation, or delineation.

014-104-10

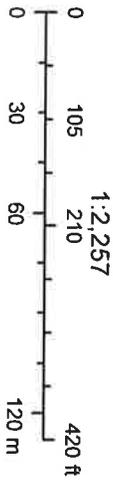


June 12, 2018

polygonLayer

Override 1


APN



This information for illustrative purposes only. Not be used for boundary resolution or location and not intended to be used for measurement, calculation, or delineation.

Washoe County GIS

015-281-34



June 25, 2018

polyonLayer

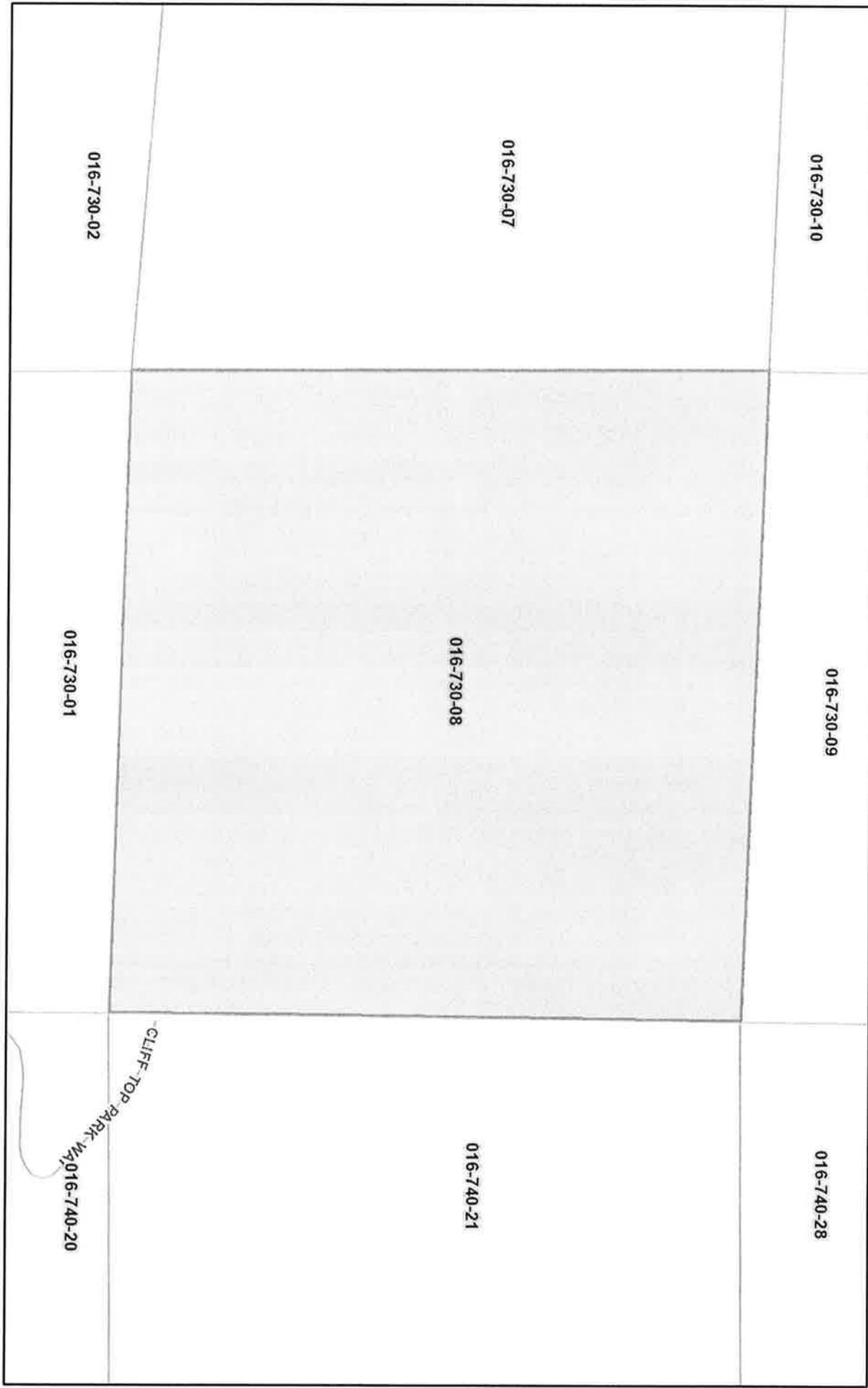
Override 1

APN



This information for illustrative purposes only. Not be used for boundary resolution or location and not intended to be used for measurement, calculation, or delineation.

016-730-08

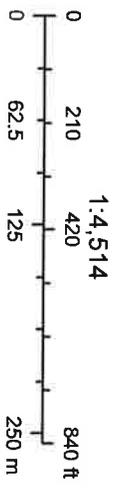


June 12, 2018

polygonLayer

Override 1

APN



Washoe County GIS

This information for illustrative purposes only. Not be used for boundary resolution or location and not intended to be used for measurement, calculation, or delineation.

016-762-04

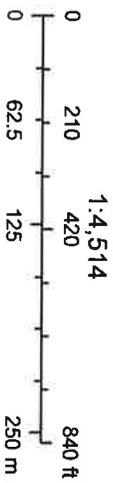


June 12, 2018

polygonLayer

Override 1


APN



This information for illustrative purposes only. Not be used for boundary resolution or location and not intended to be used for measurement, calculation, or delineation.

Washoe County GIS

016-764-11



June 12, 2018

polygonLayer

Override 1

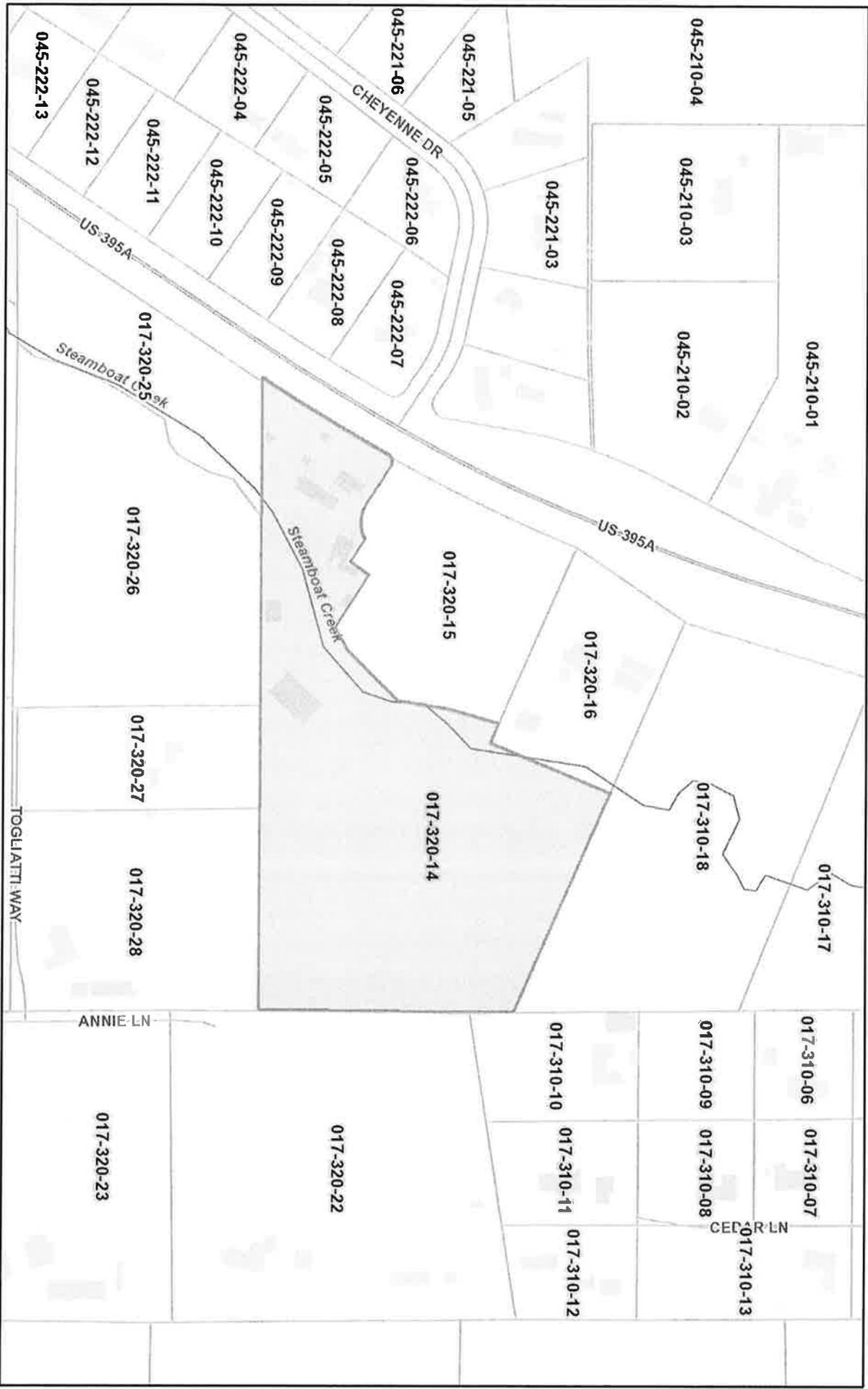
APN



Washoe County GIS

This information for illustrative purposes only. Not be used for boundary resolution or location and not intended to be used for measurement, calculation, or delineation.

017-320-14

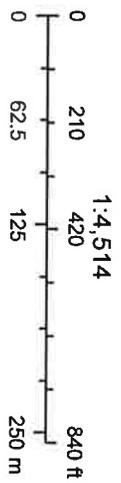


June 12, 2018

polygonLayer

Override 1

APN



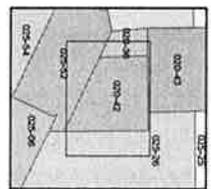
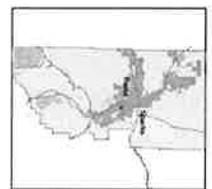
This information for illustrative purposes only. Not be used for boundary resolution or location and not intended to be used for measurement, calculation, or delineation.

Washoe County GIS

Assessor's Map Number
020-42-S1

STATE OF NEVADA
WASHOE COUNTY
ASSESSOR'S OFFICE
Michael E. Clark, Assessor

1001 East Main Street
Building D
Reno, NV 89502
(775) 226-2201

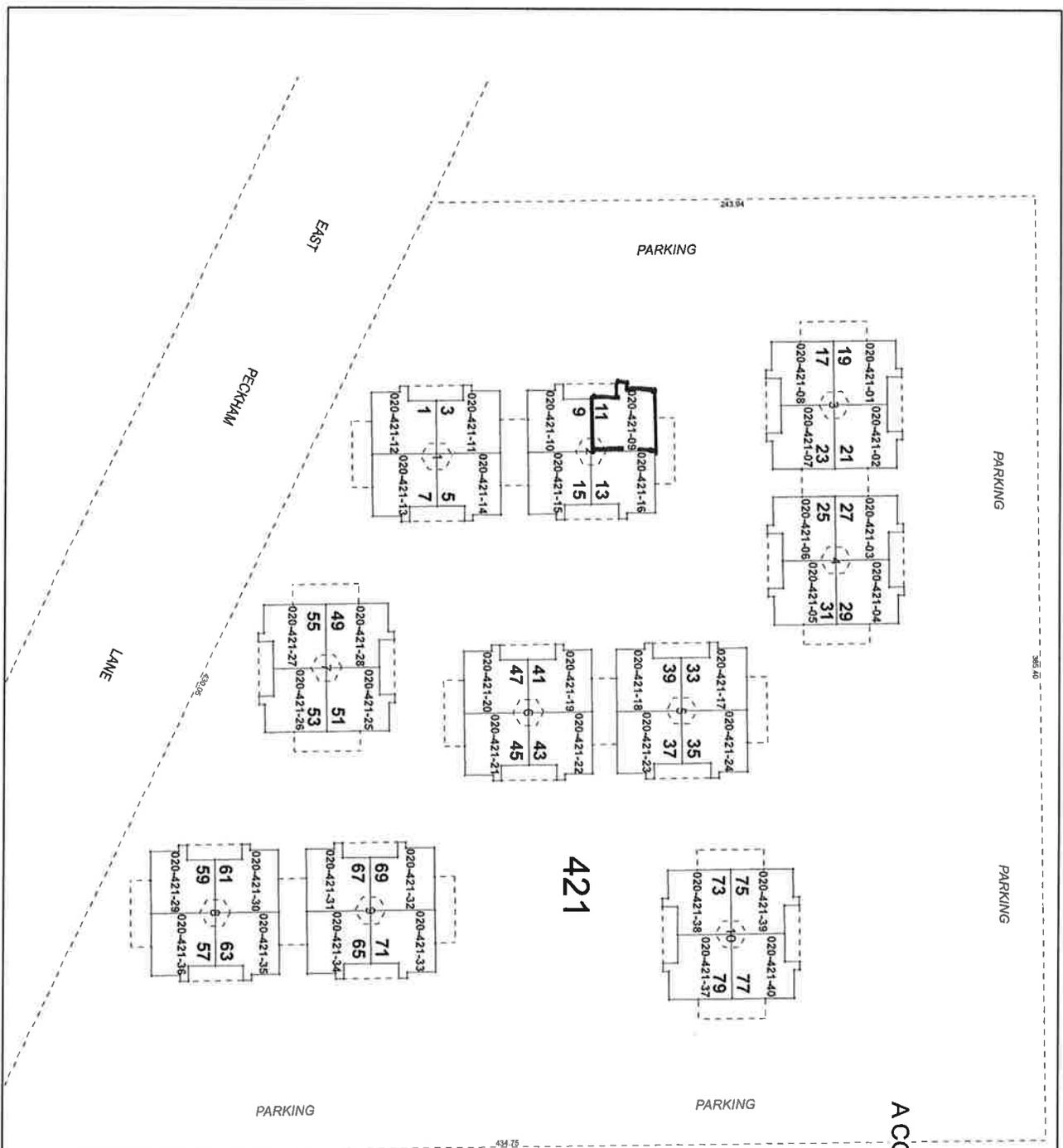


created by: **TWTF 12/16/2014**
last updated: _____
area previously shown on maps: _____

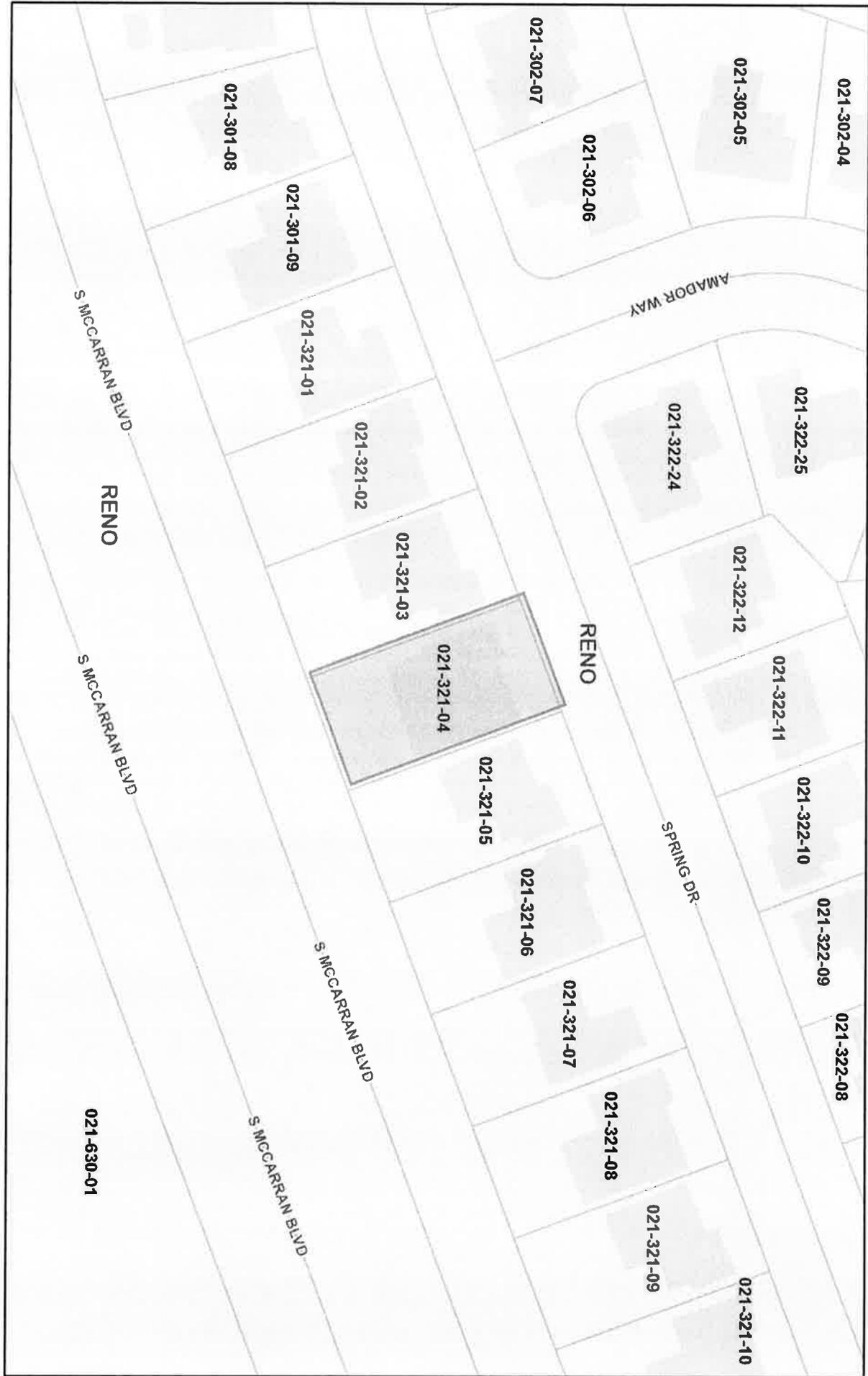
NOTE: This map was prepared for the use of the Assessor's Office for administrative purposes only. It does not represent a survey of the premises. No liability is assumed for any errors or omissions or accuracy of the data delineated hereon.

**(#2181)
THE MEADOWS
AMENDED PLAT
A CONDOMINIUM SUBDIVISION
1st FLOOR**

○ DENOTES BUILDING NUMBER



021-321-04



June 12, 2018

polygonLayer

Override 1

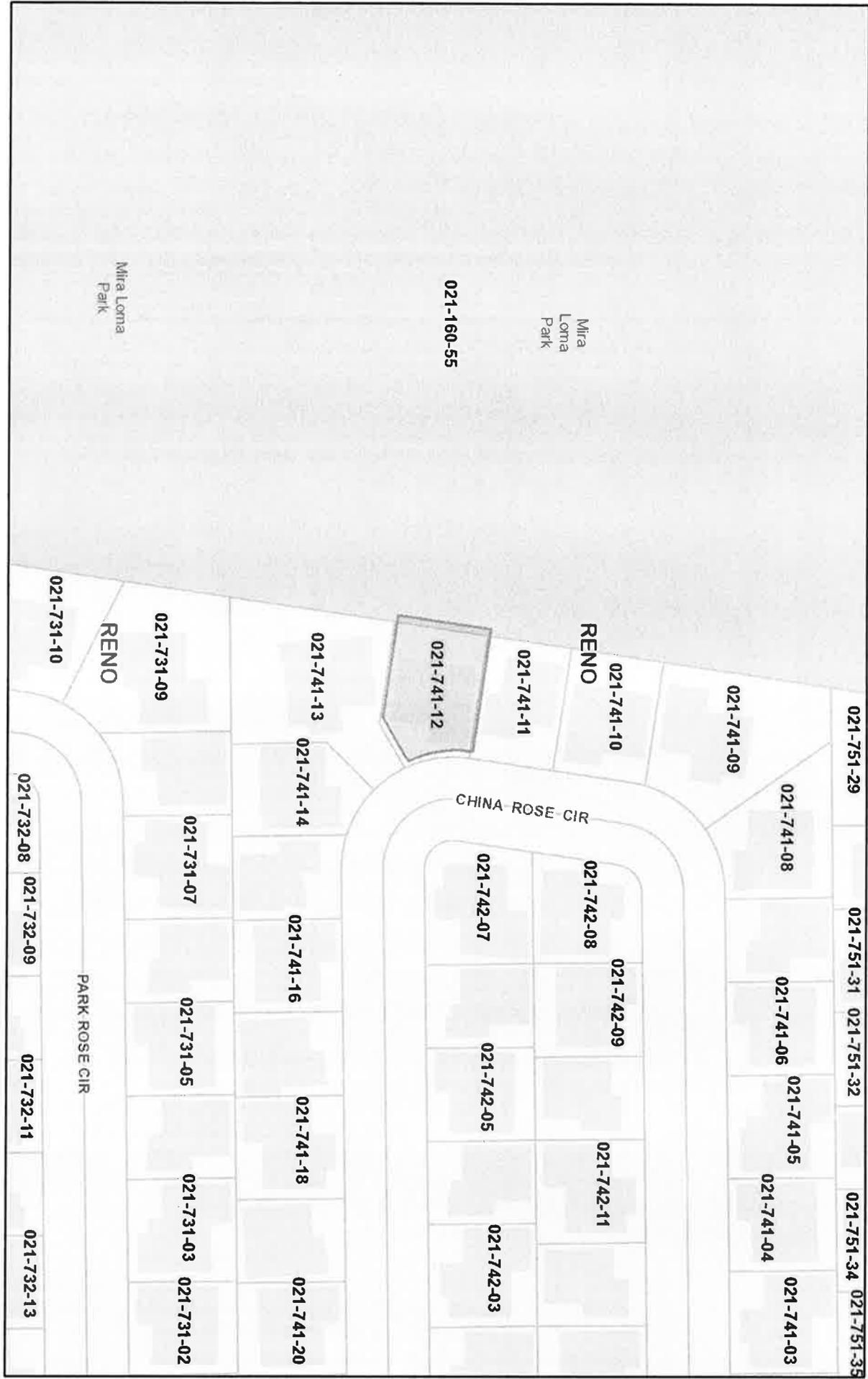
APN



Washoe County GIS

This information for illustrative purposes only. Not be used for boundary resolution or location and not intended to be used for measurement, calculation, or delineation.

021-741-12

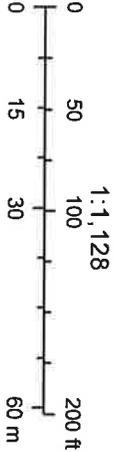


June 12, 2018

polygonLayer

Override 1

APN



This information for illustrative purposes only. Not be used for boundary resolution or location and not intended to be used for measurement, calculation, or delineation.

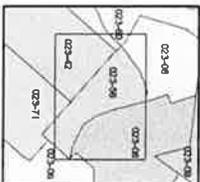
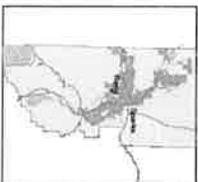
Washoe County GIS

Assessor's Map Number
023-56-S1

STATE OF NEVADA
WASHOE COUNTY
 ASSESSOR'S OFFICE
 Michael E. Clark, Assessor
 1001 East Main Street
 Reno, NV 89423
 (775) 382-2271



0 20 40 60
 Feet
 1 inch = 60 feet



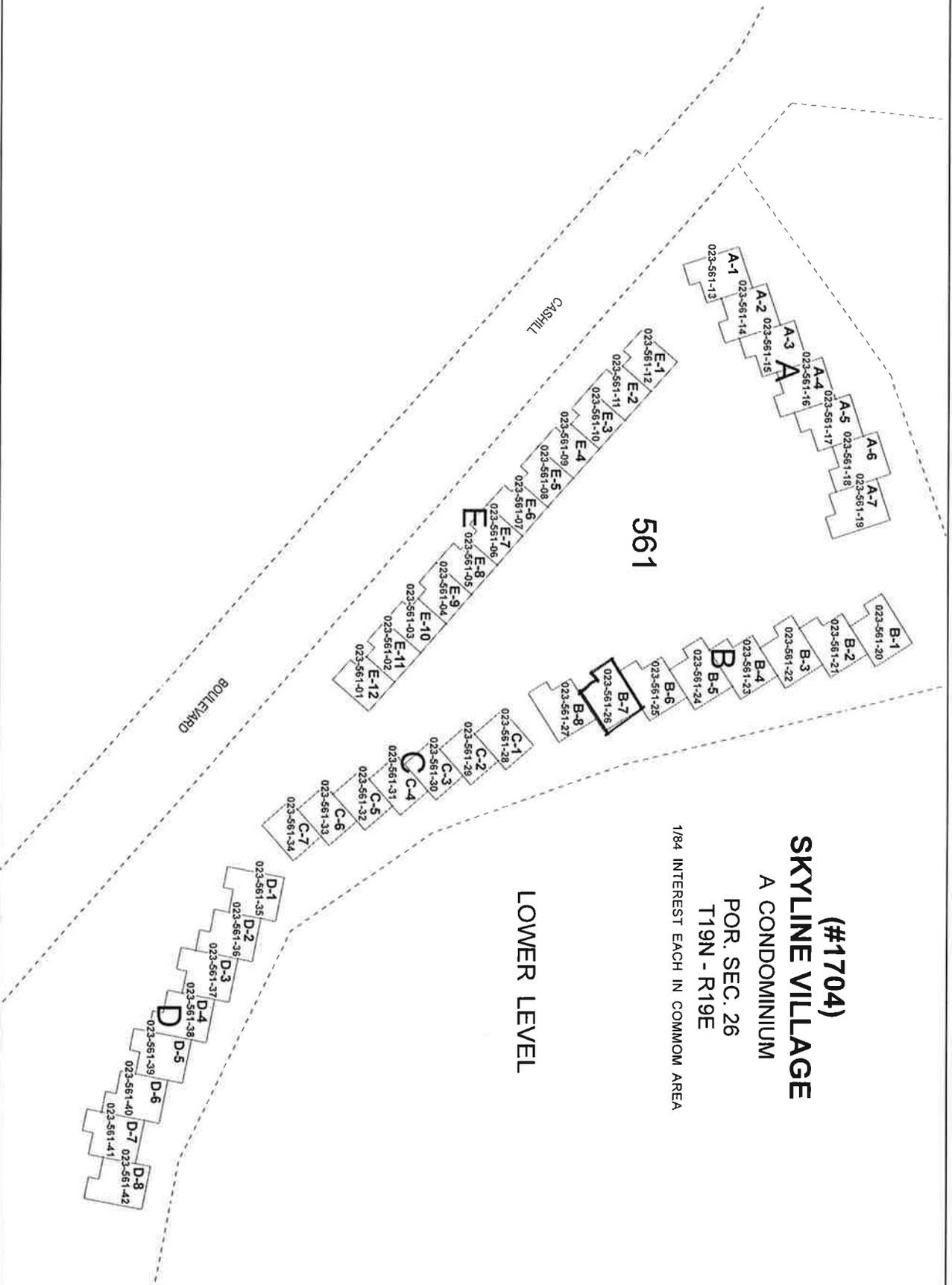
created by: TWT 6/4/2015
 last updated: _____
 area previously shown on map(s)

NOTE: This map was prepared for the use of the Assessor's Office and is not intended for any other purpose. It does not represent a survey of the premises. No liability is assumed for any error or omission of the data indicated herein.

(#1704)
SKYLINE VILLAGE
 A CONDOMINIUM
 POR. SEC. 26
 T19N - R19E
 1/84 INTEREST EACH IN COMMON AREA

LOWER LEVEL

561



024-242-08

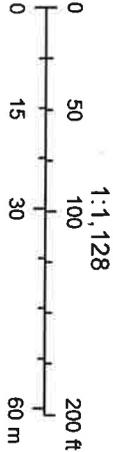


June 12, 2018

polygonLayer

Override 1

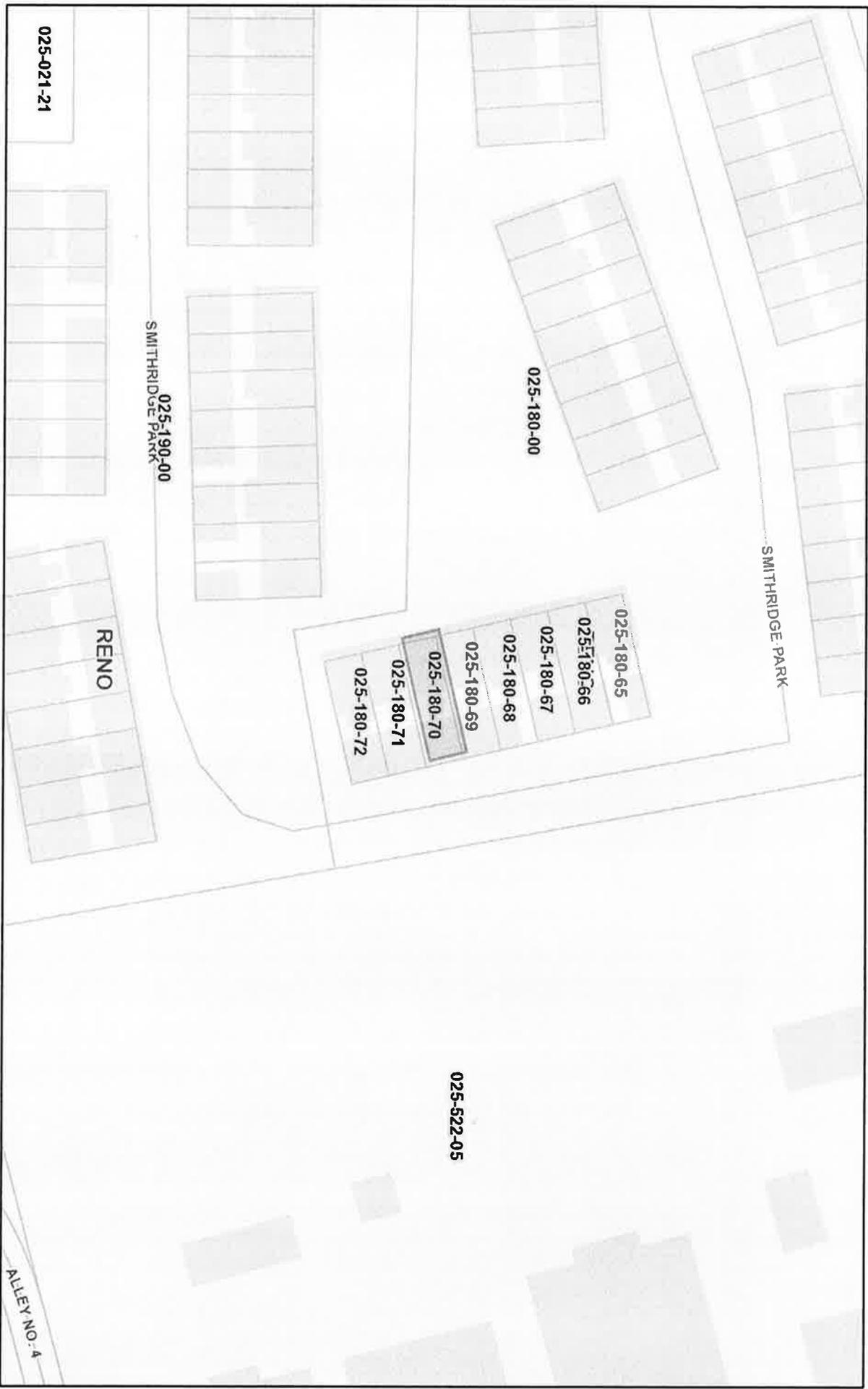
APN



Washoe County GIS

This information for illustrative purposes only. Not be used for boundary resolution or location and not intended to be used for measurement, calculation, or delineation.

025-180-70

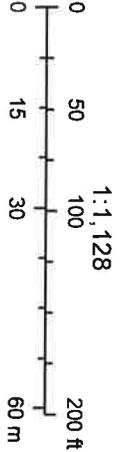


June 12, 2018

polygonLayer

Override 1

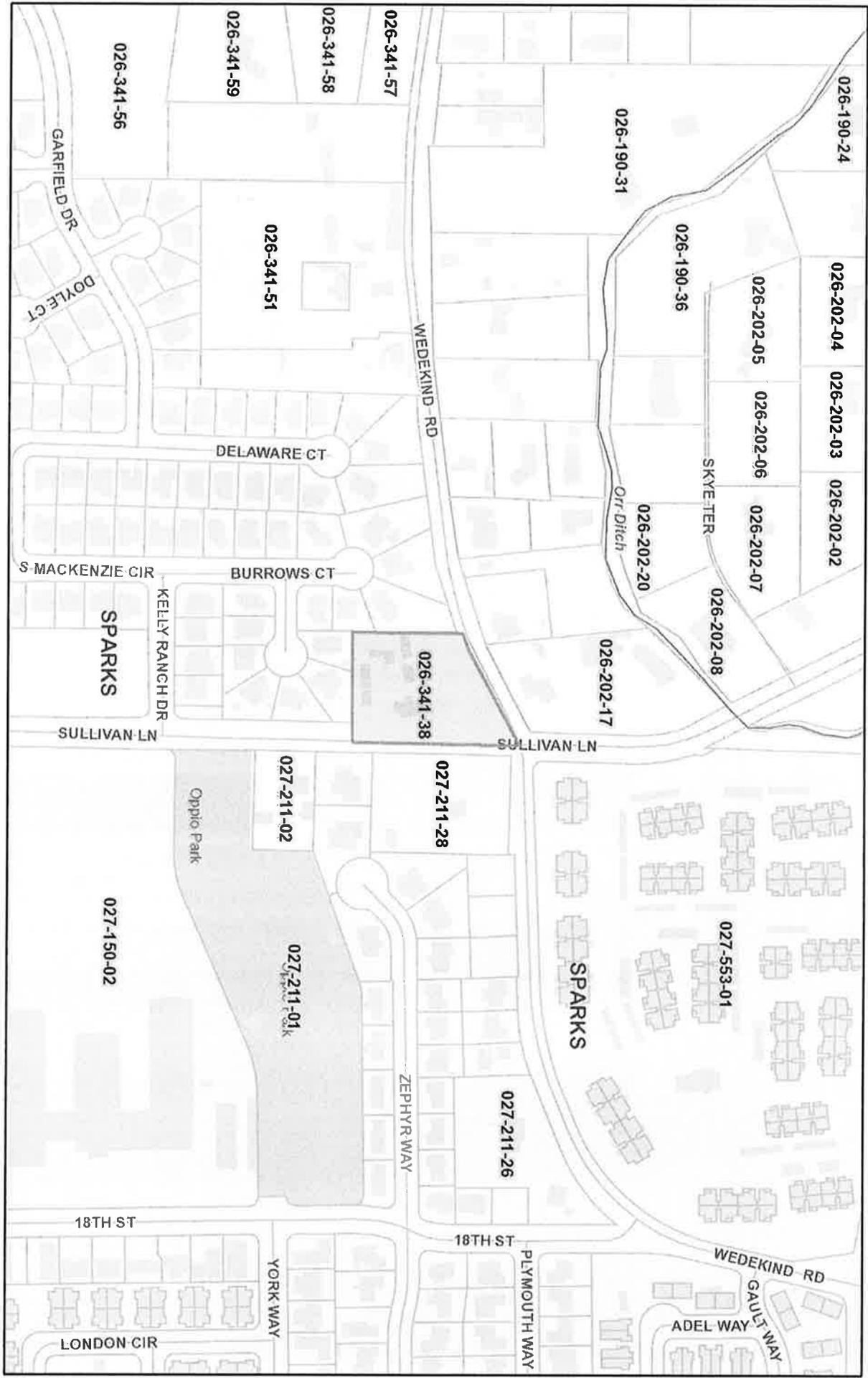
APN



Washoe County GIS

This information for illustrative purposes only. Not be used for boundary resolution or location and not intended to be used for measurement, calculation, or delineation.

026-341-38




June 12, 2018

polygonLayer

Override 1

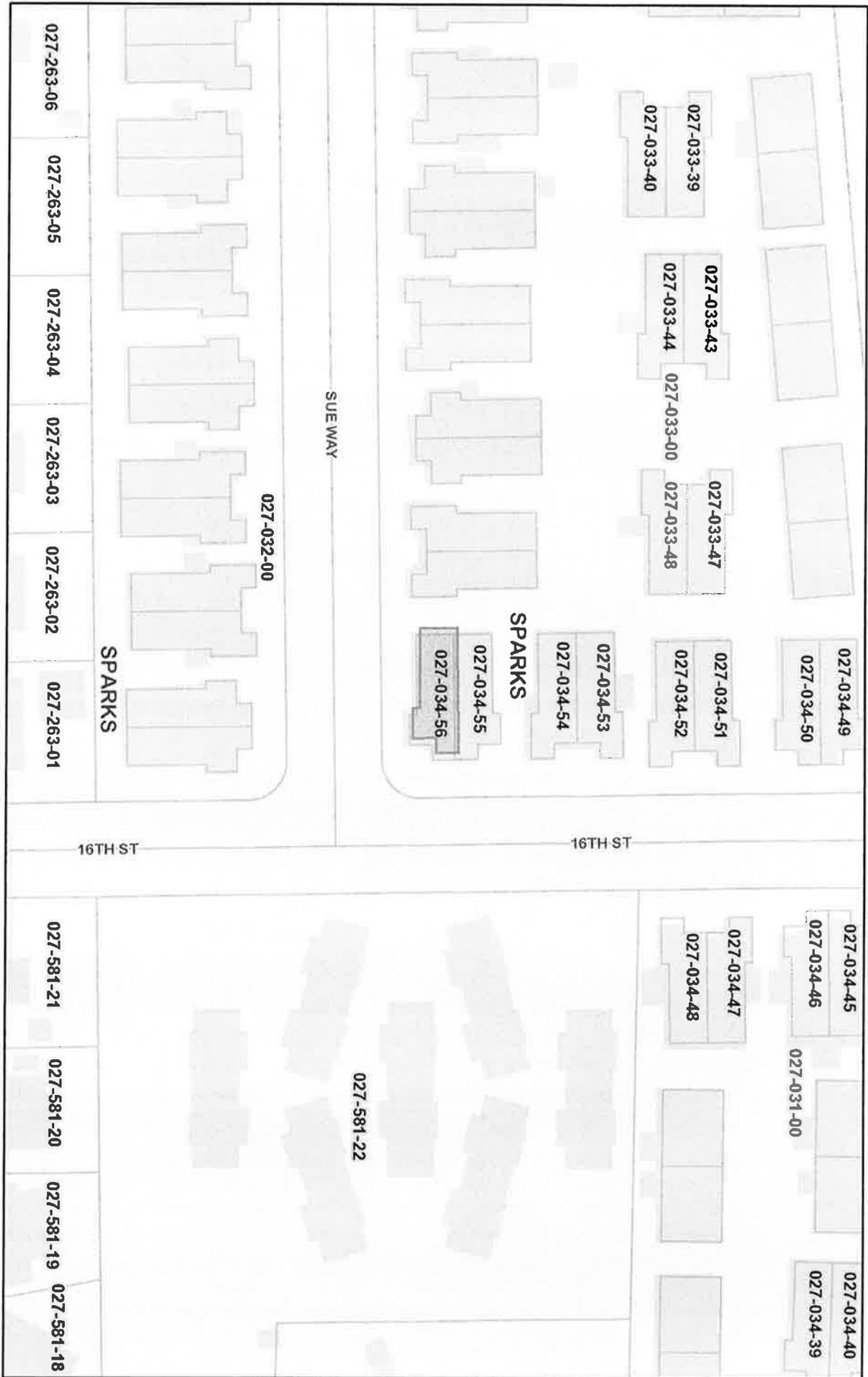
APN



This information for illustrative purposes only. Not be used for boundary resolution or location and not intended to be used for measurement, calculation, or delineation.

Washe County GIS

027-034-56



June 12, 2018

polygonLayer

Override 1

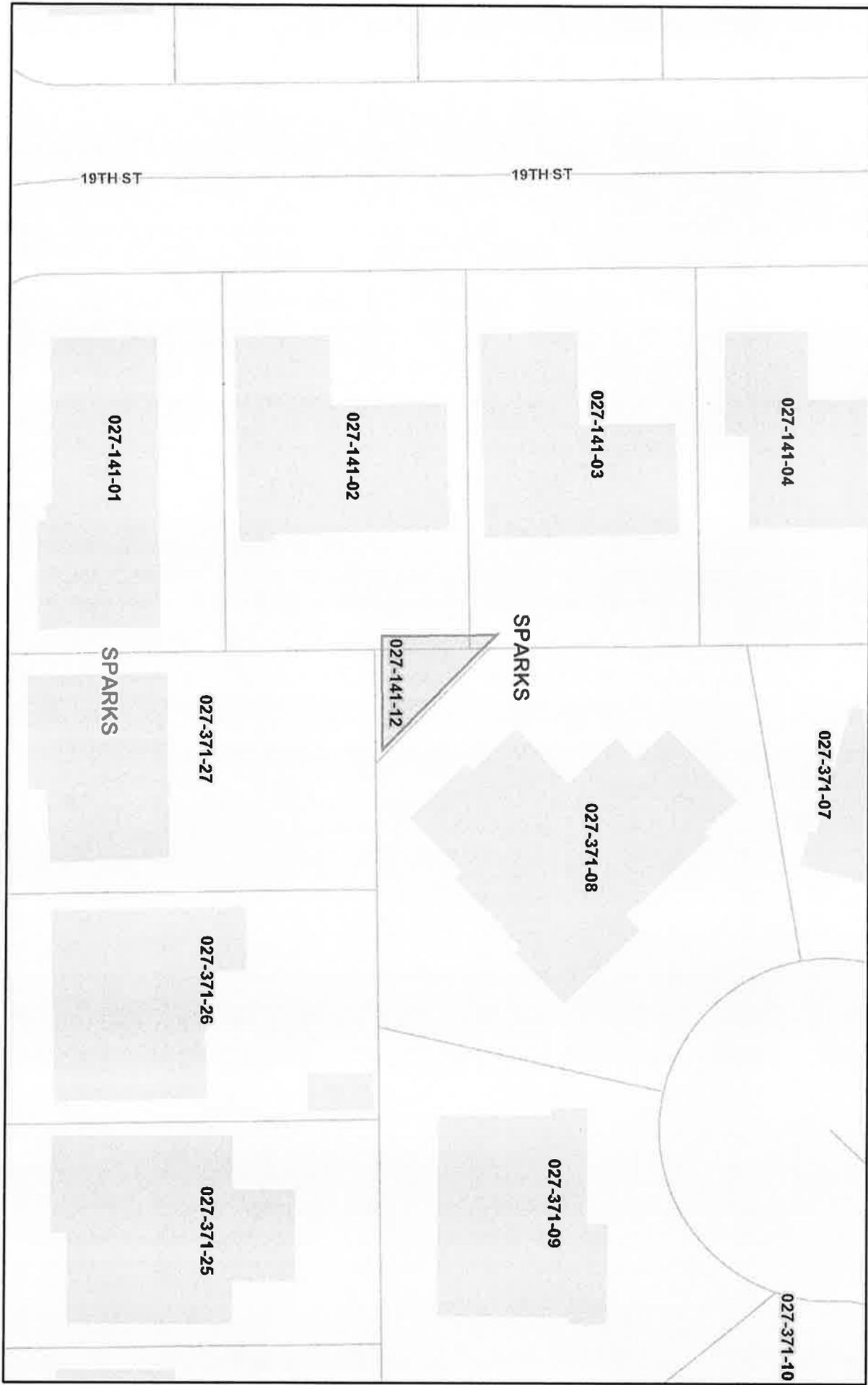
APN



Washoe County GIS

This information for illustrative purposes only. Not be used for boundary resolution or location and not intended to be used for measurement, calculation, or delineation.

027-141-12




June 25, 2018

polygonLayer

Override 1

APN

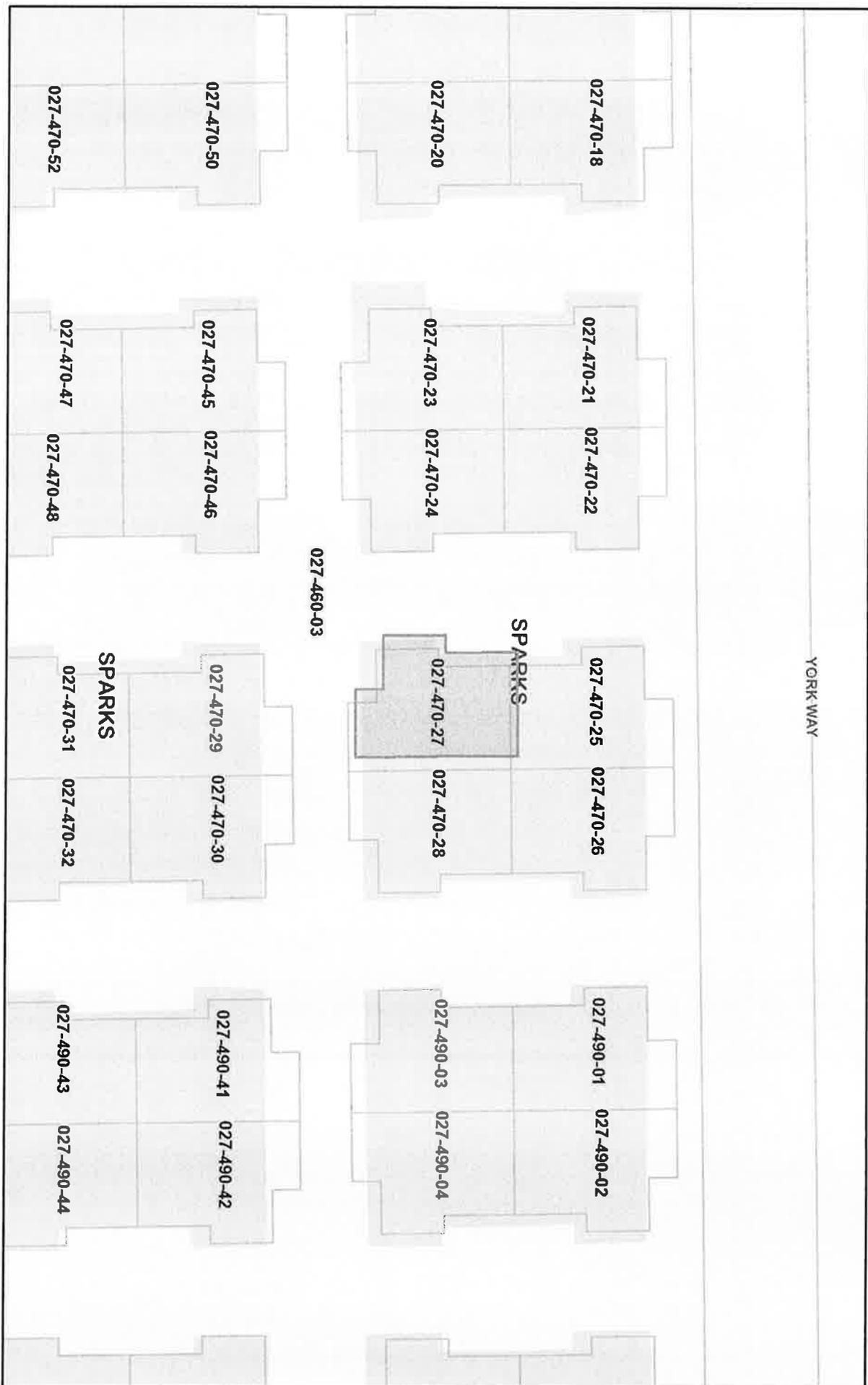


Washoe County GIS

This information for illustrative purposes only. Not be used for boundary resolution or location and not intended to be used for measurement, calculation, or delineation.

027-470-27

YORK WAY



June 12, 2018

polygonLayer

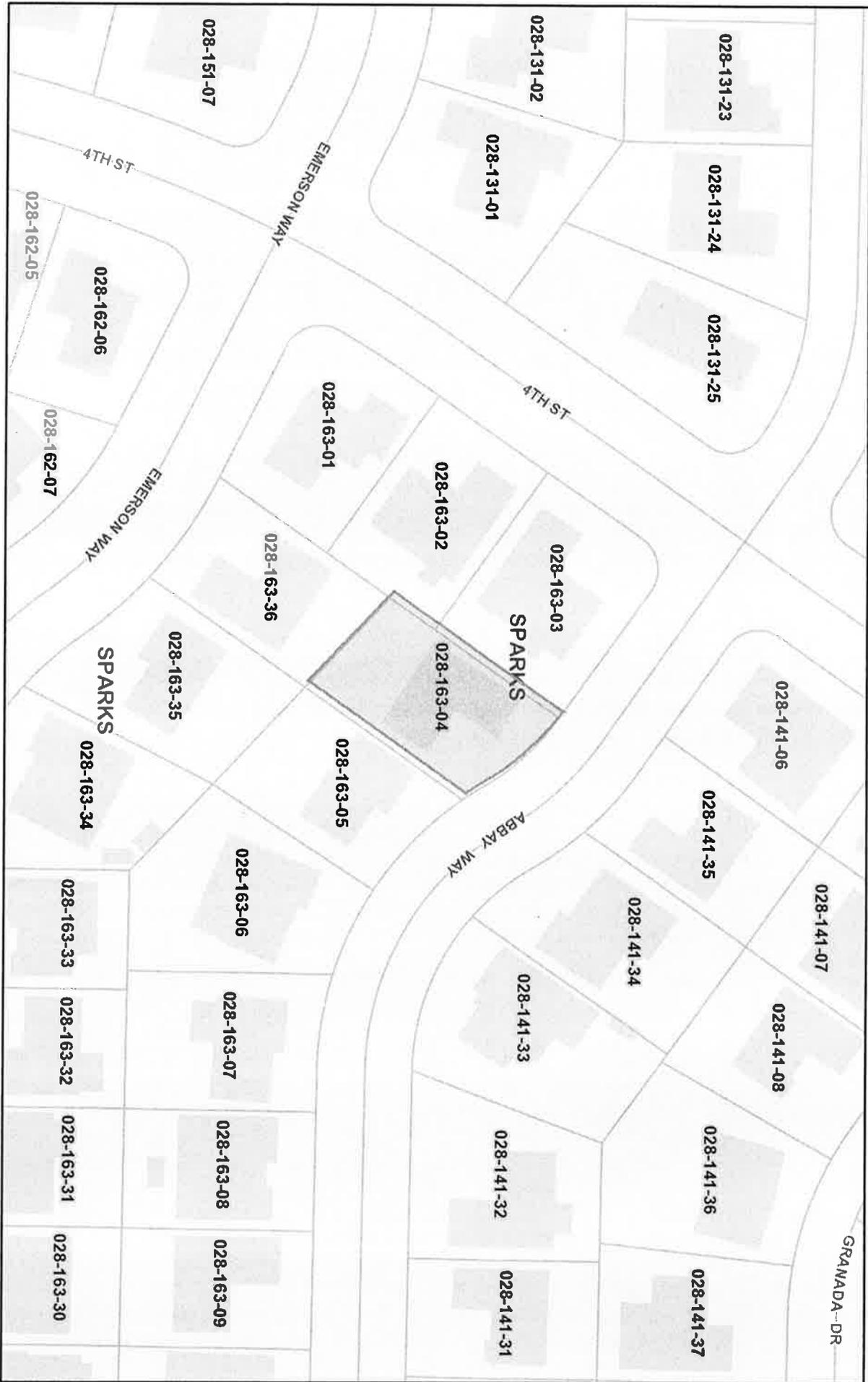
Override 1

APN



This information for illustrative purposes only. Not be used for boundary resolution or location and not intended to be used for measurement, calculation, or delineation.

028-163-04

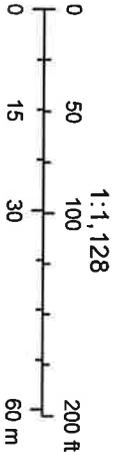


June 25, 2018

polygonLayer

Override 1

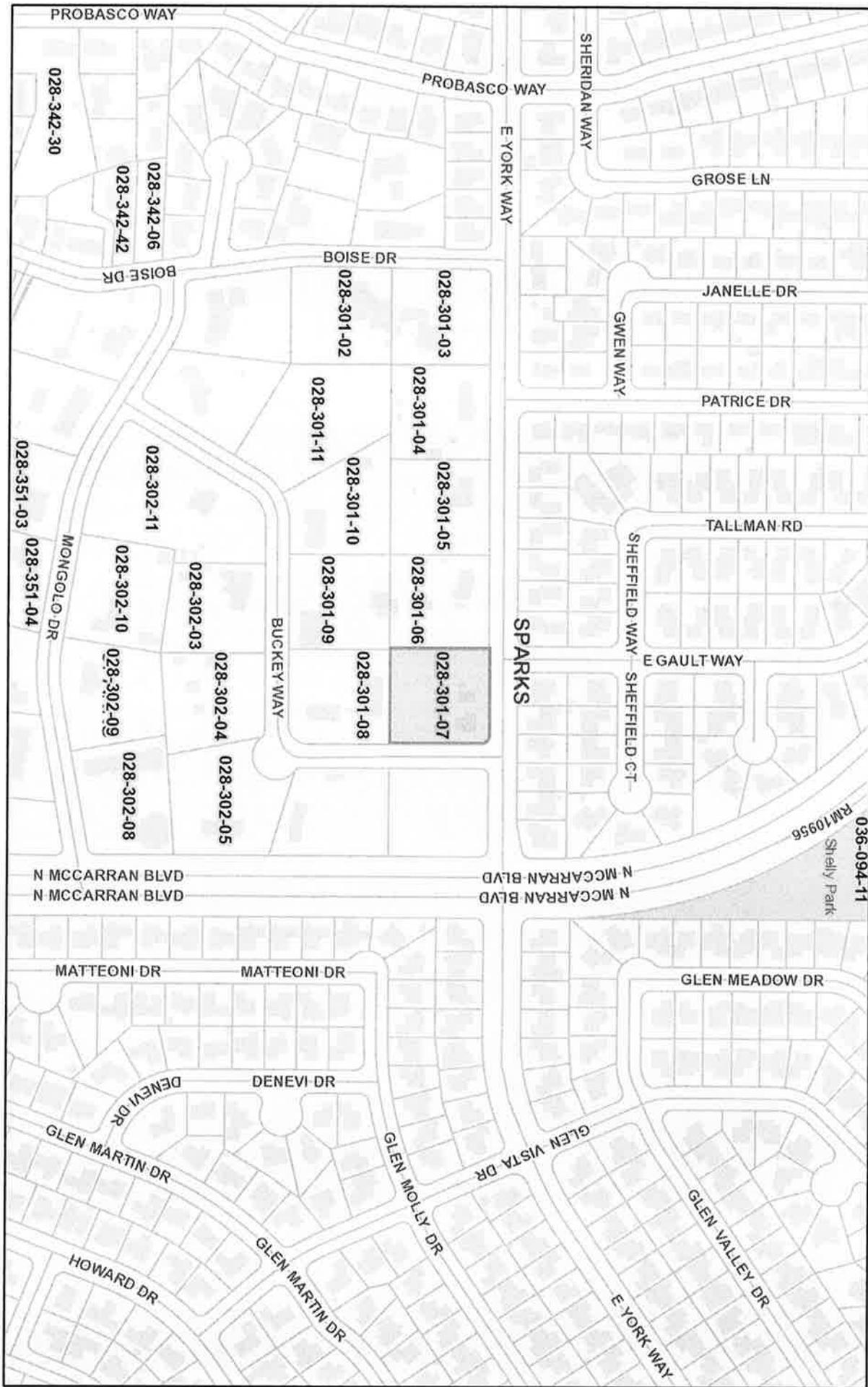
APN



Washoe County GIS

This information for illustrative purposes only. Not be used for boundary/resolution or location and not intended to be used for measurement, calculation, or delineation.

028-301-07



June 12, 2018

polyonLayer

Override 1

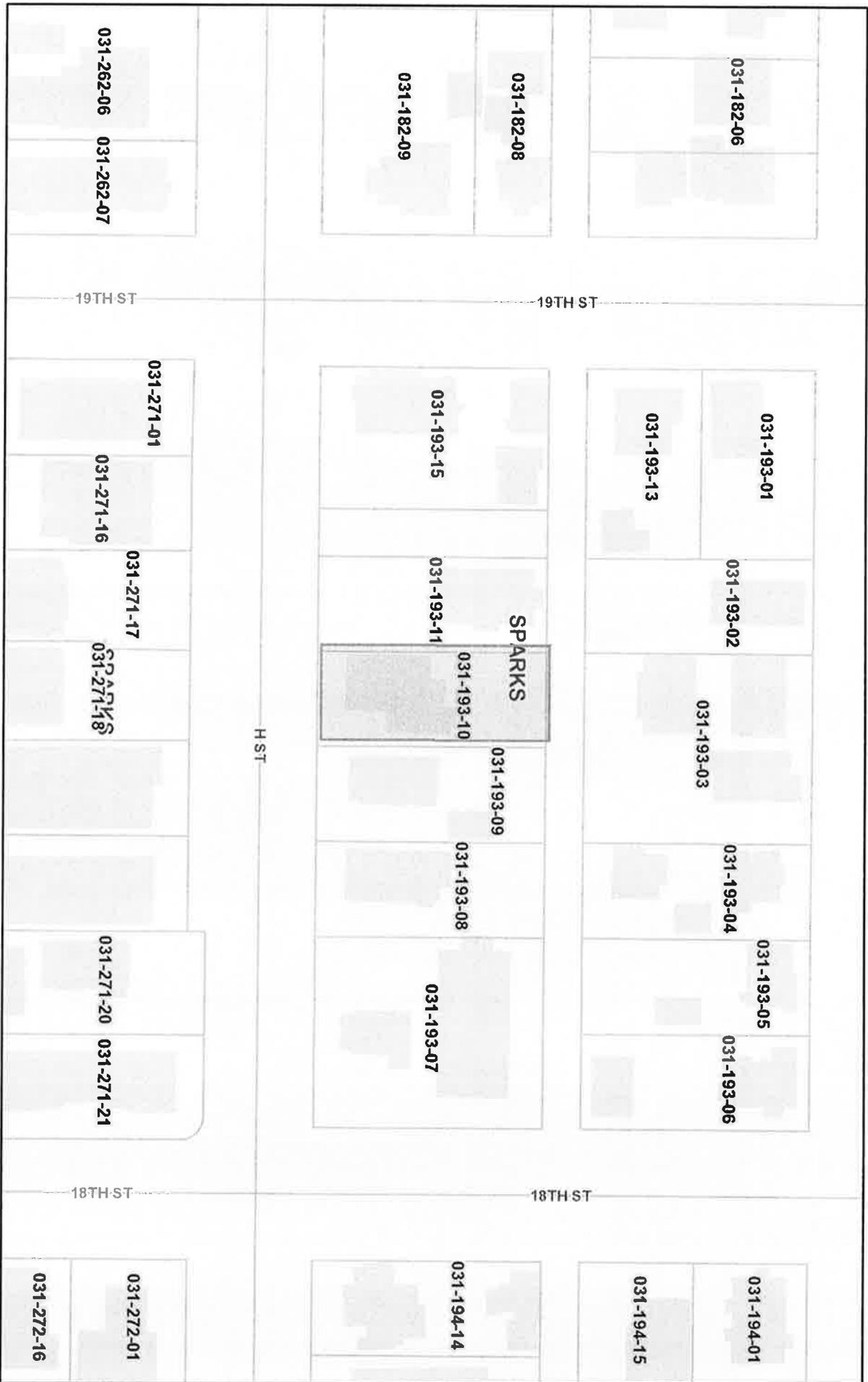
APN



This information for illustrative purposes only. Not be used for boundary resolution or location and not intended to be used for measurement, calculation, or delineation.

Washoe County GIS

031-193-10



June 13, 2018

polygonLayer

Override 1

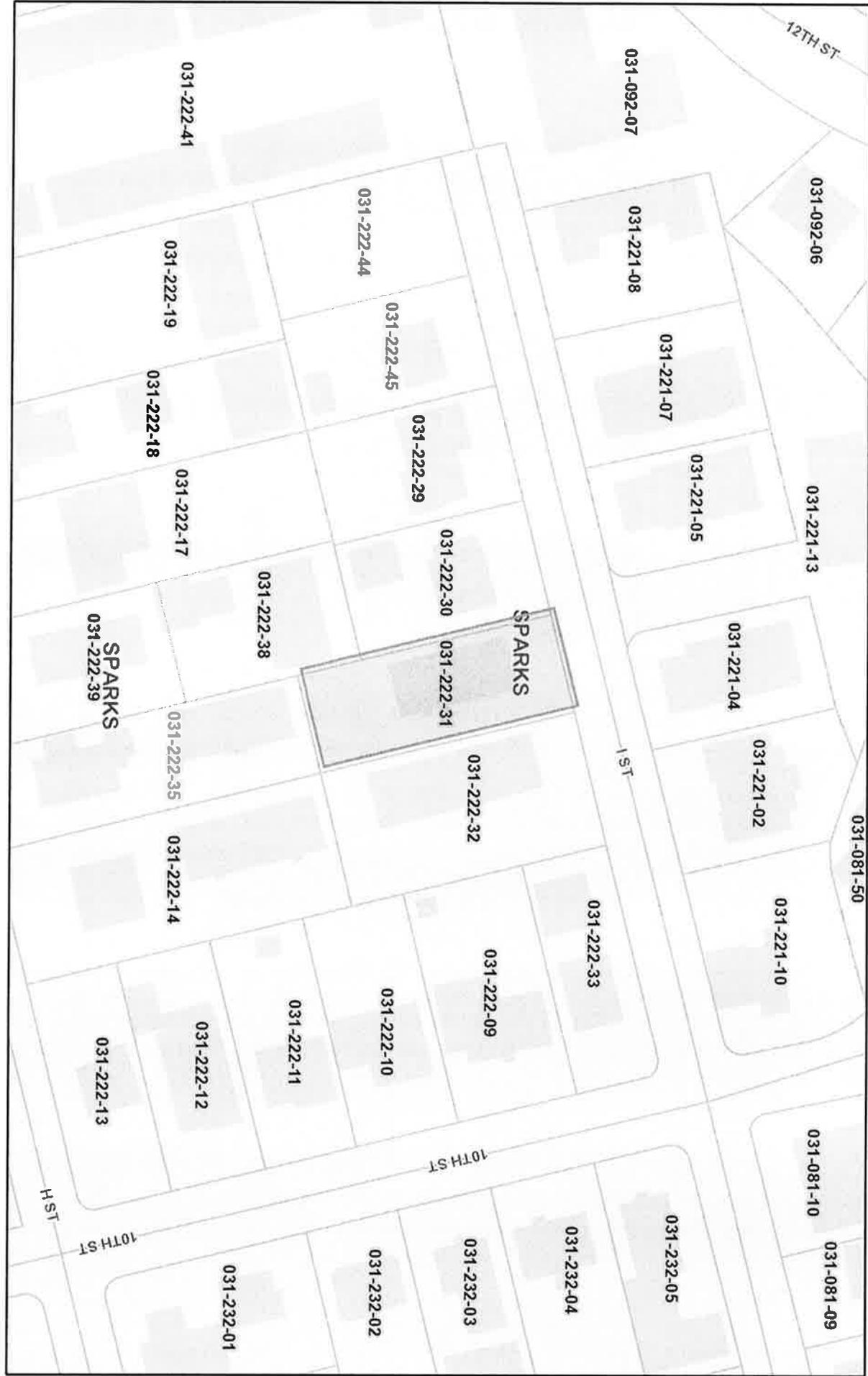
APN



This information for illustrative purposes only. Not to be used for boundary/resolution or location and not intended to be used for measurement, calculation, or delineation.

Washoe County GIS

031-222-31

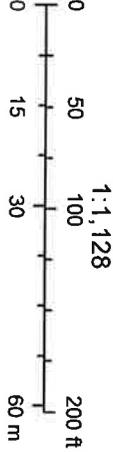


June 13, 2018

polygonLayer

Override 1

APN



This information for illustrative purposes only. Not be used for boundary resolution or location and not intended to be used for measurement, calculation, or delineation.

Washoe County GIS

032-074-19

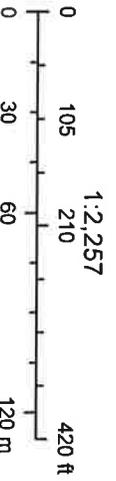


June 13, 2018

polygonLayer

Override 1

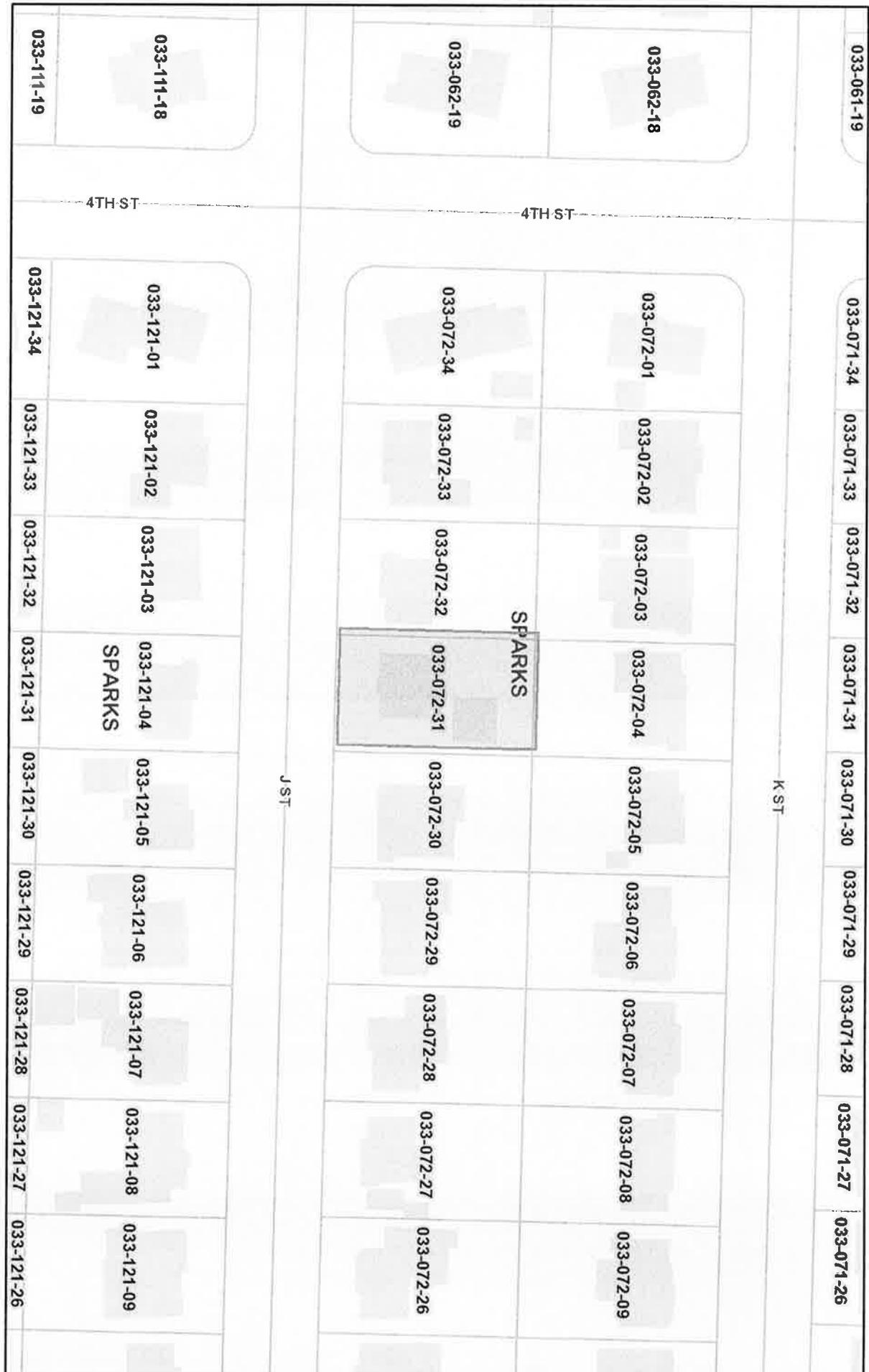
APN



Washoe County GIS

This information for illustrative purposes only. Not be used for boundary resolution or location and not intended to be used for measurement, calculation, or delineation.

033-072-31

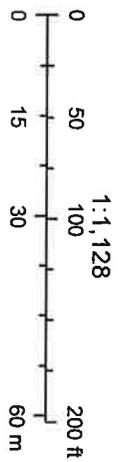


June 13, 2018

polygonLayer

Override 1


APN



This information for illustrative purposes only. Not be used for boundary resolution or location and not intended to be used for measurement, calculation, or delineation.

Washoe County GIS

033-243-10



June 13, 2018

polygonLayer

Override 1

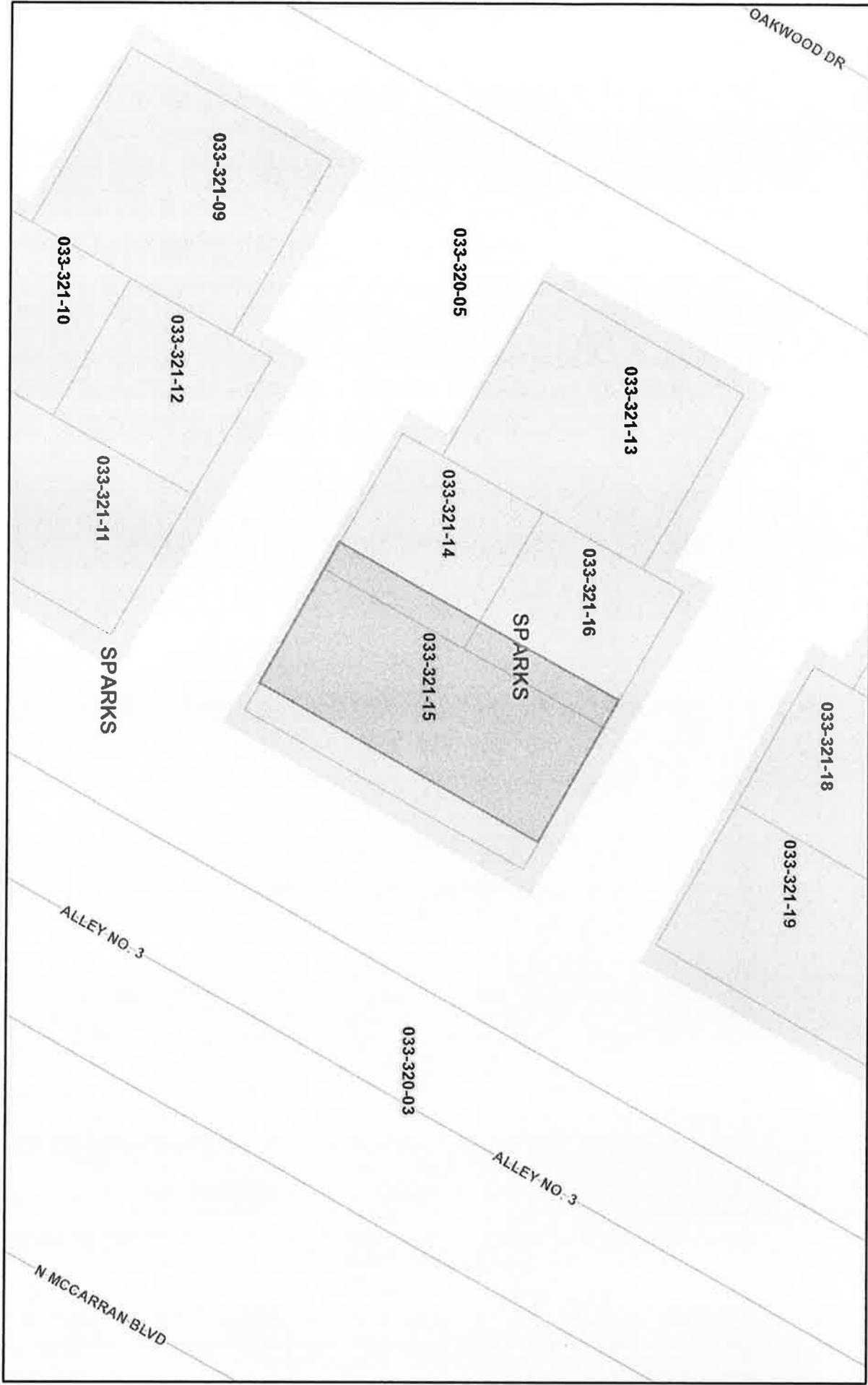
APN



Washoe County GIS

This information for illustrative purposes only. Not be used for boundary/resolution or location and not intended to be used for measurement, calculation, or delineation.

033-321-15



June 13, 2018

polygonLayer

Override 1

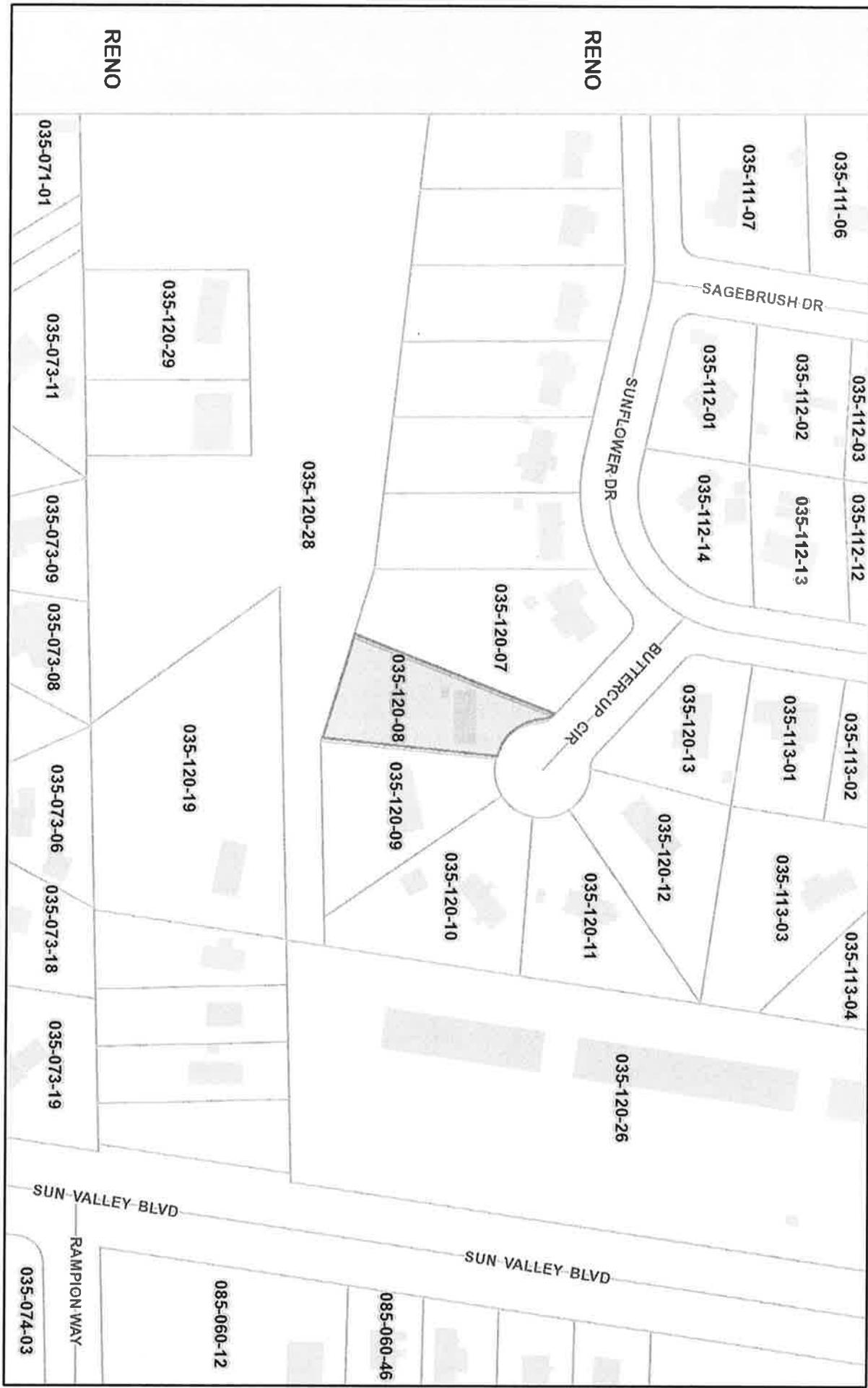
APN



Washoe County GIS

This information for illustrative purposes only. Not be used for boundary resolution or location and not intended to be used for measurement, calculation, or delineation.

035-120-08



June 13, 2018

polygonLayer

Override 1

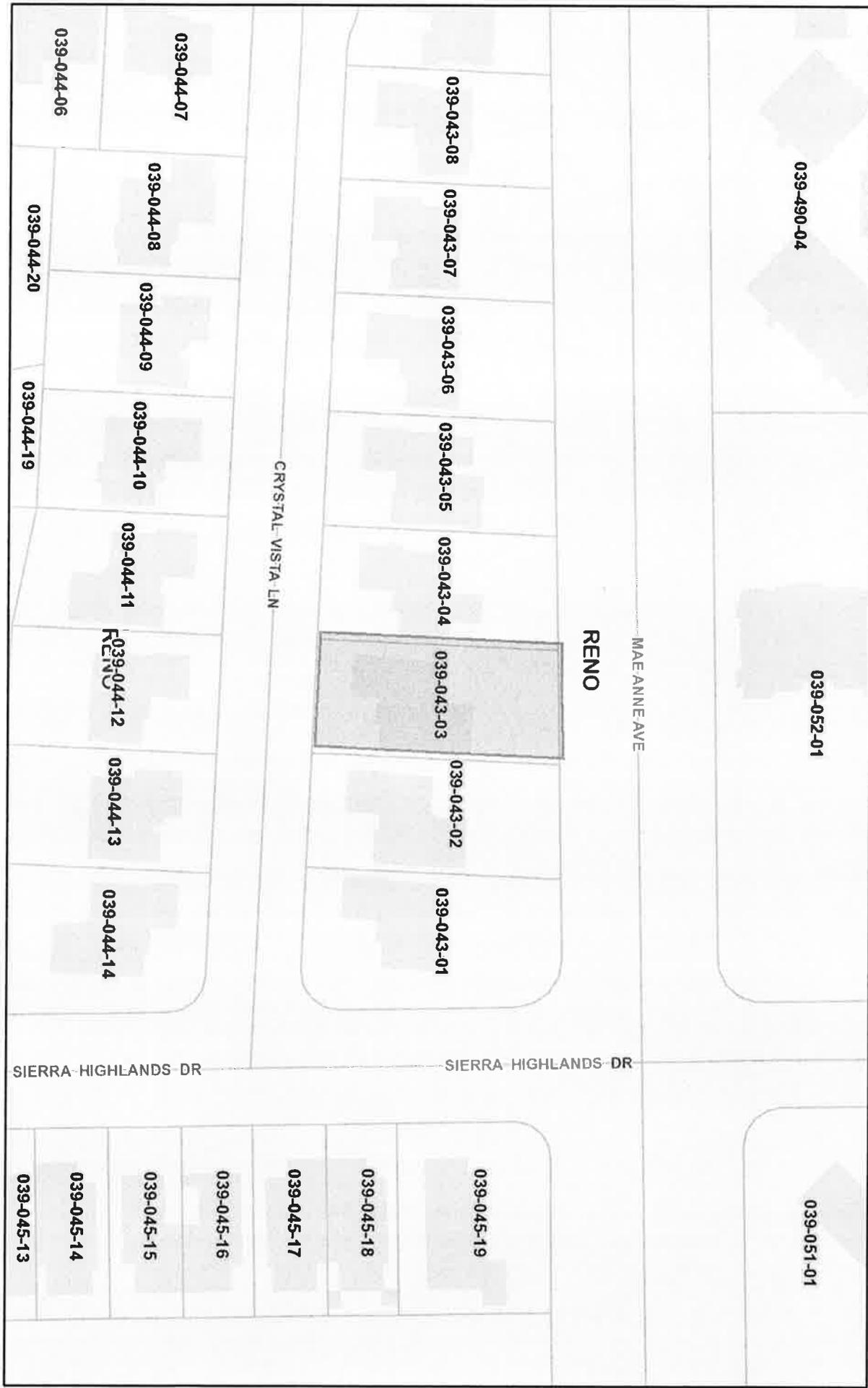
APN



Washoe County GIS

This information for illustrative purposes only. Not be used for boundary resolution or location and not intended to be used for measurement, calculation, or delineation.

039-043-03



June 13, 2018

polygonLayer

Override 1

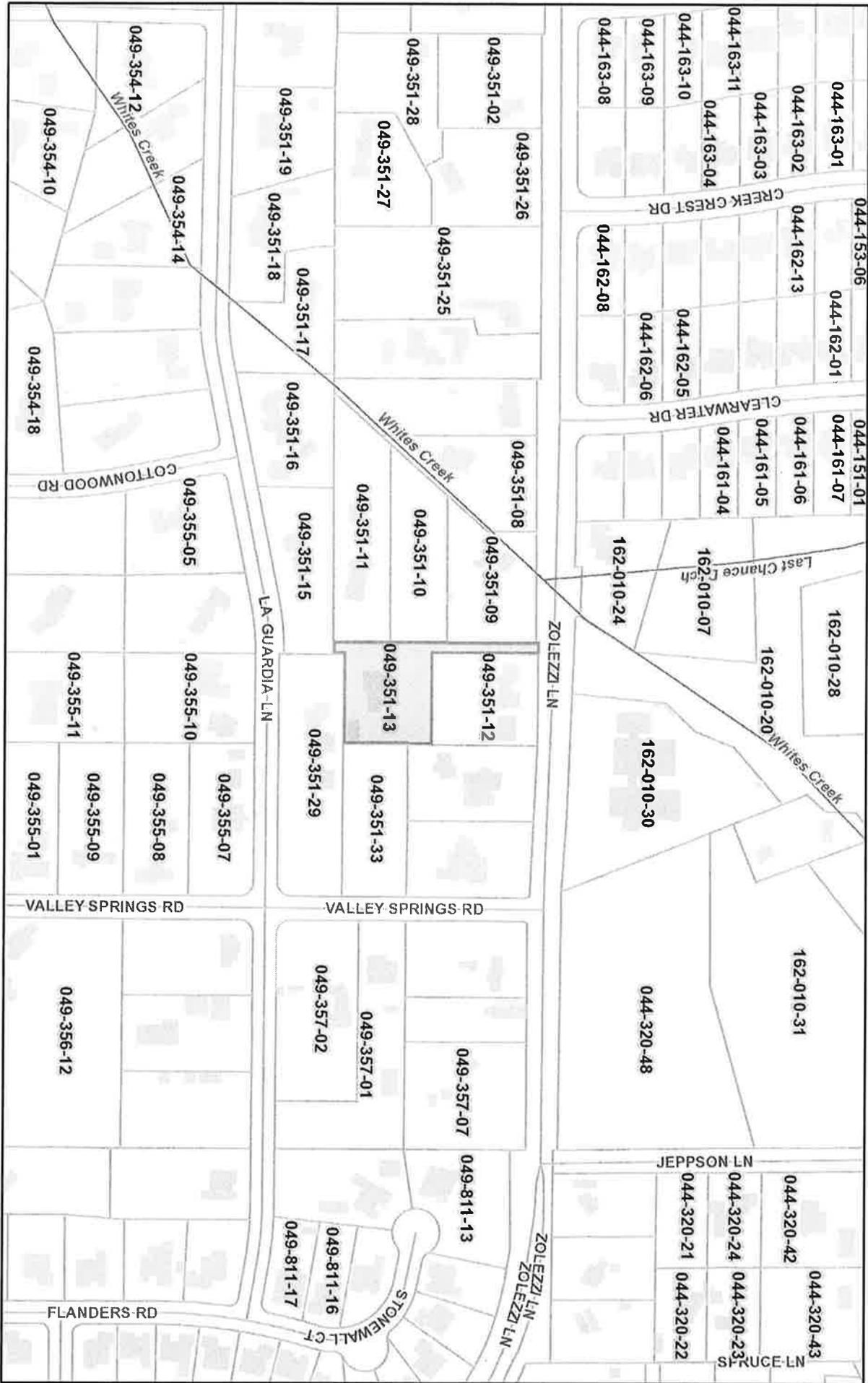
APN



Washoe County GIS

This information for illustrative purposes only. Not be used for boundary resolution or location and not intended to be used for measurement, calculation, or delineation.

049-351-13



June 13, 2018

polygonLayer

Override 1

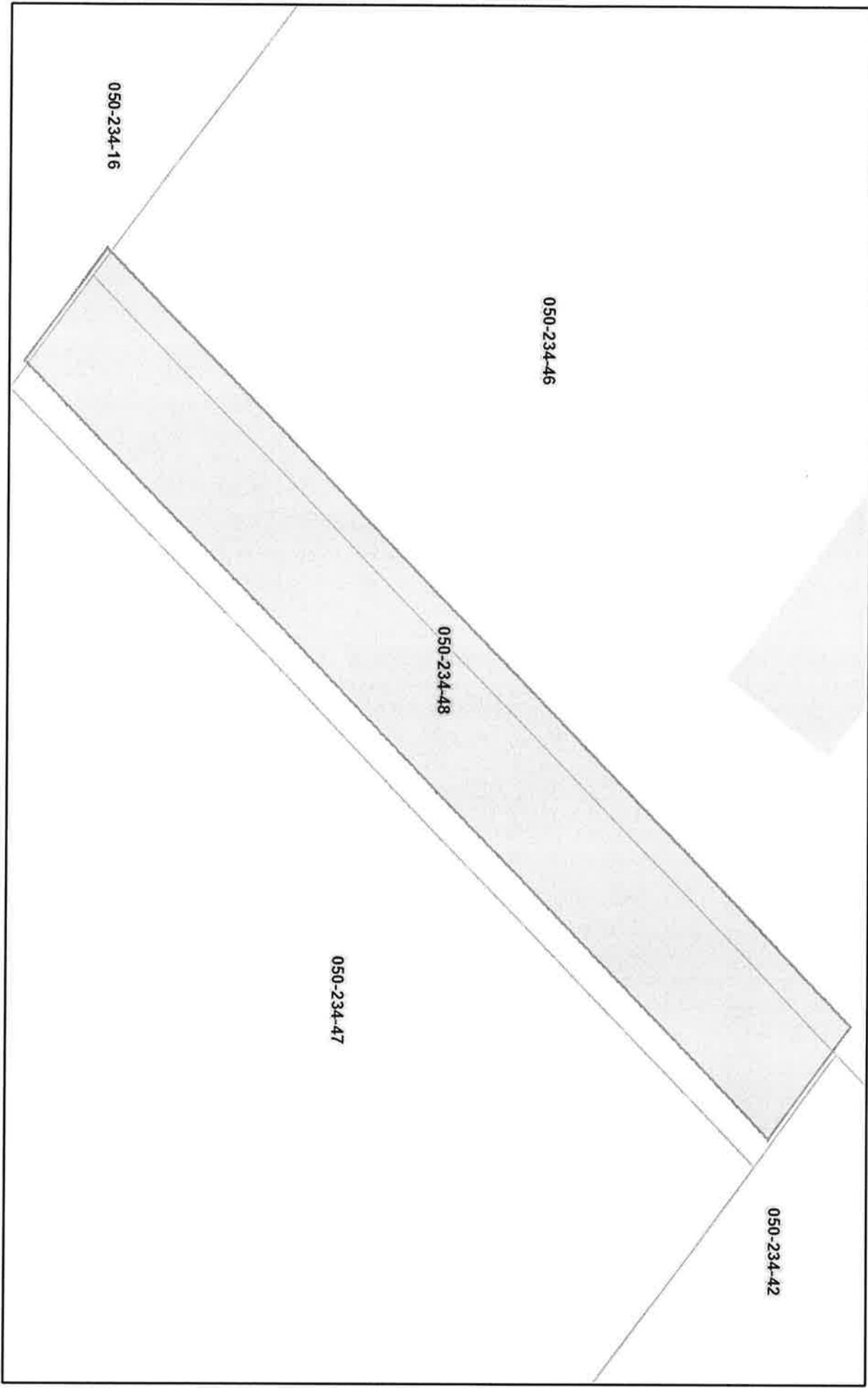
APN



Washoe County GIS

This information for illustrative purposes only. Not be used for boundary resolution or location and not intended to be used for measurement, calculation, or delineation.

050-234-48



June 25, 2018

polygonLayer

Override 1

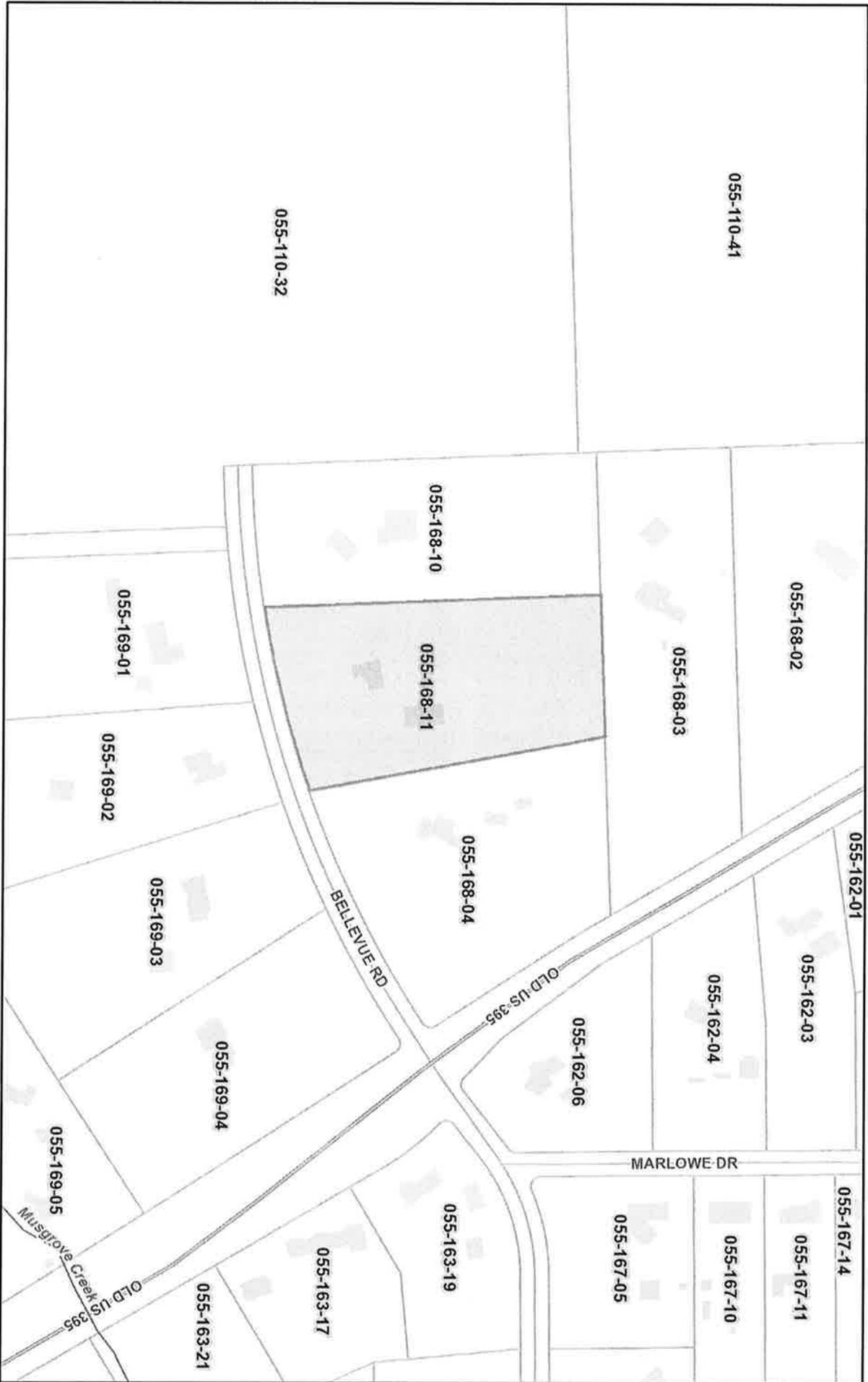
APN



Washoe County GIS

This information for illustrative purposes only. Not be used for boundary resolution or location and not intended to be used for measurement, calculation, or delineation.

055-168-11

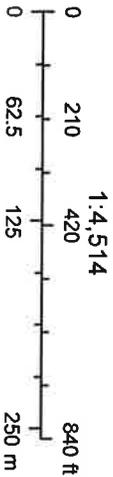


June 13, 2018

polygonLayer

Override 1

APN

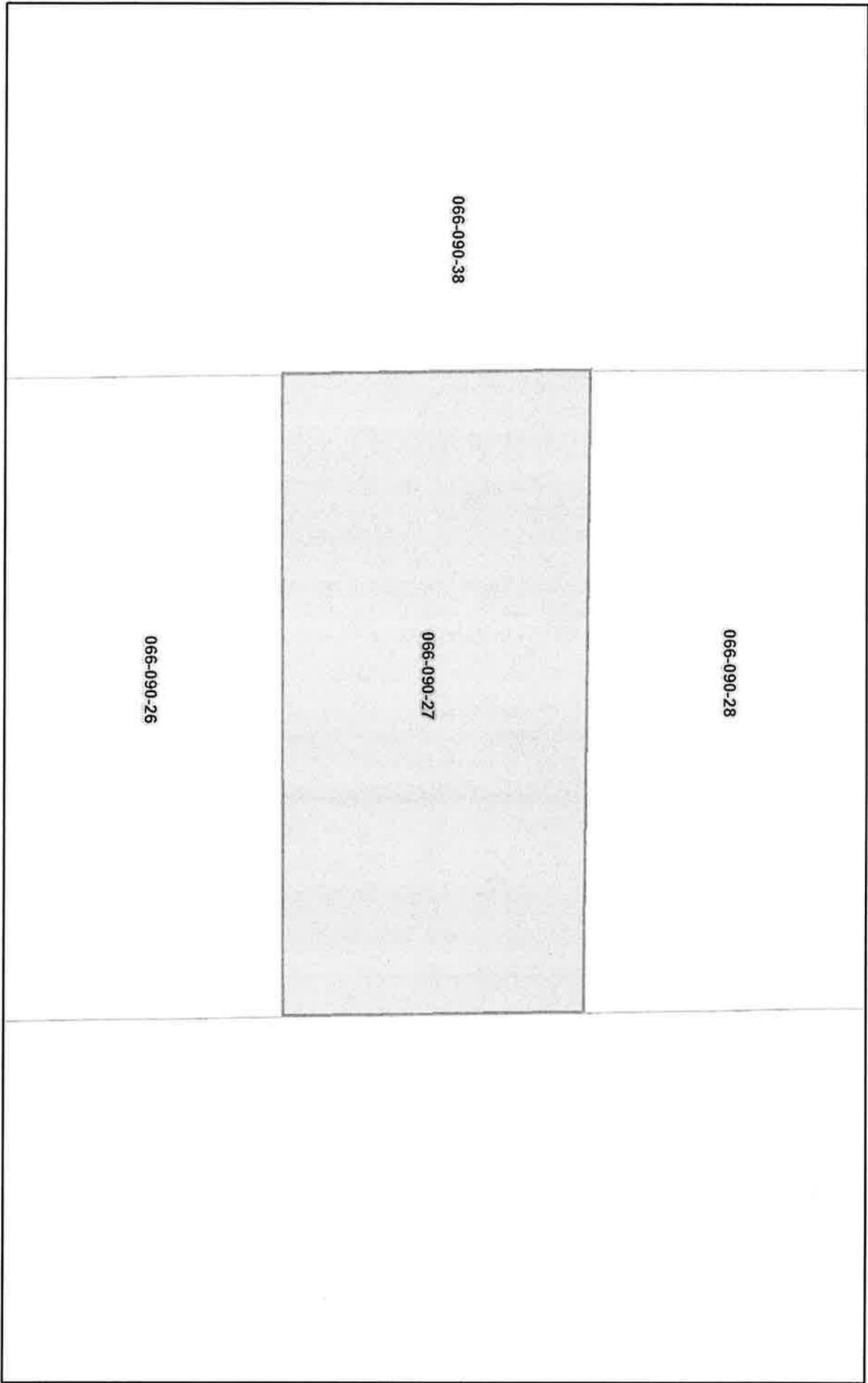


1:4,514

Washoe County GIS

This information for illustrative purposes only. Not be used for boundary resolution or location and not intended to be used for measurement, calculation, or delineation.

066-090-27

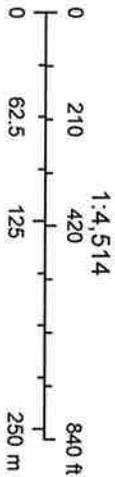


June 13, 2018

polygonLayer

Override 1

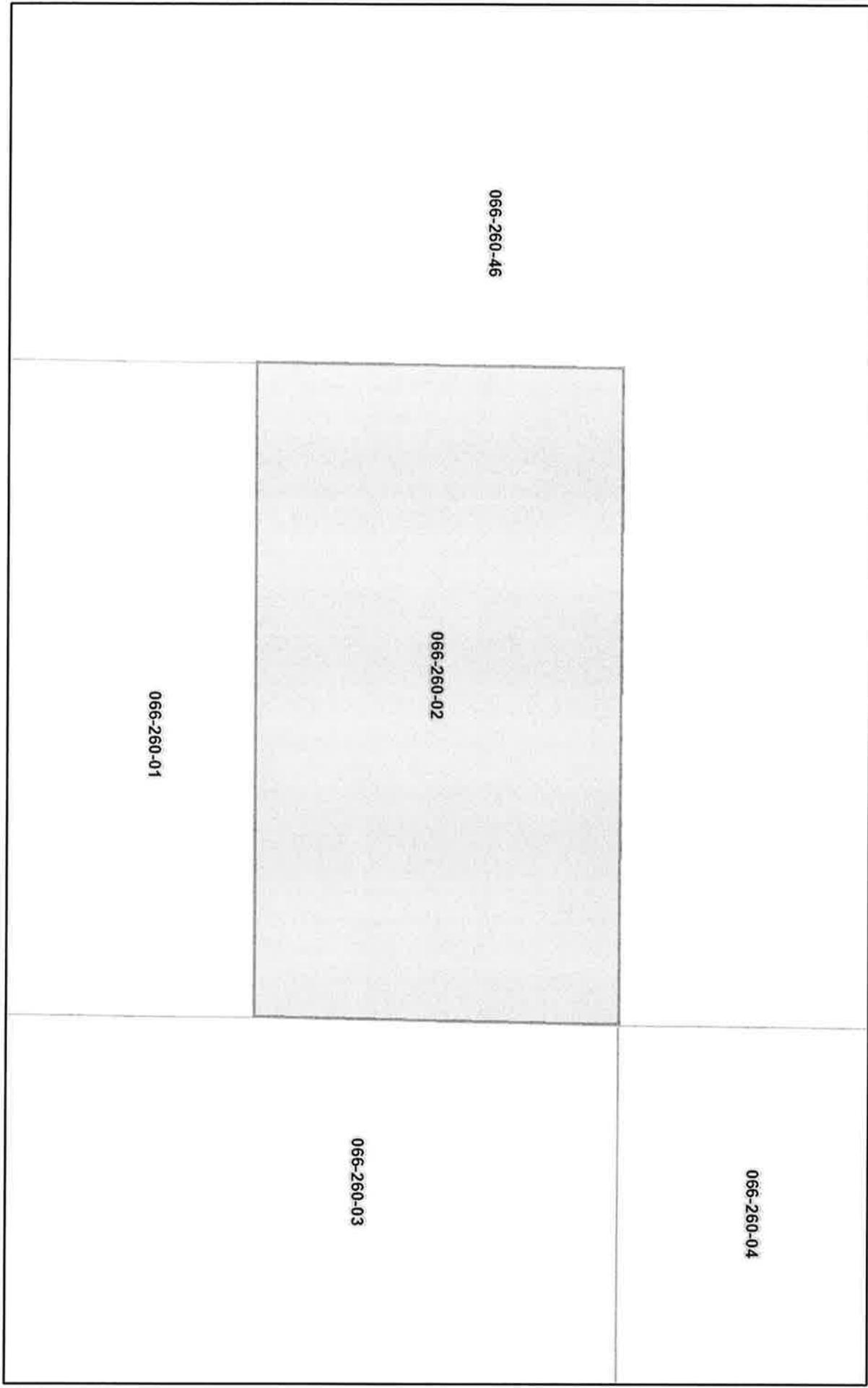
APN



Washoe County/GIS

This information for illustrative purposes only. Not to be used for boundary/resolution or location and not intended to be used for measurement, calculation, or delineation.

066-260-02

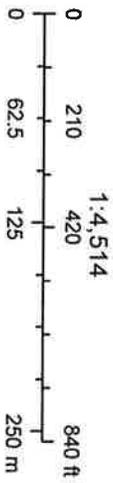


June 13, 2018

polygonLayer

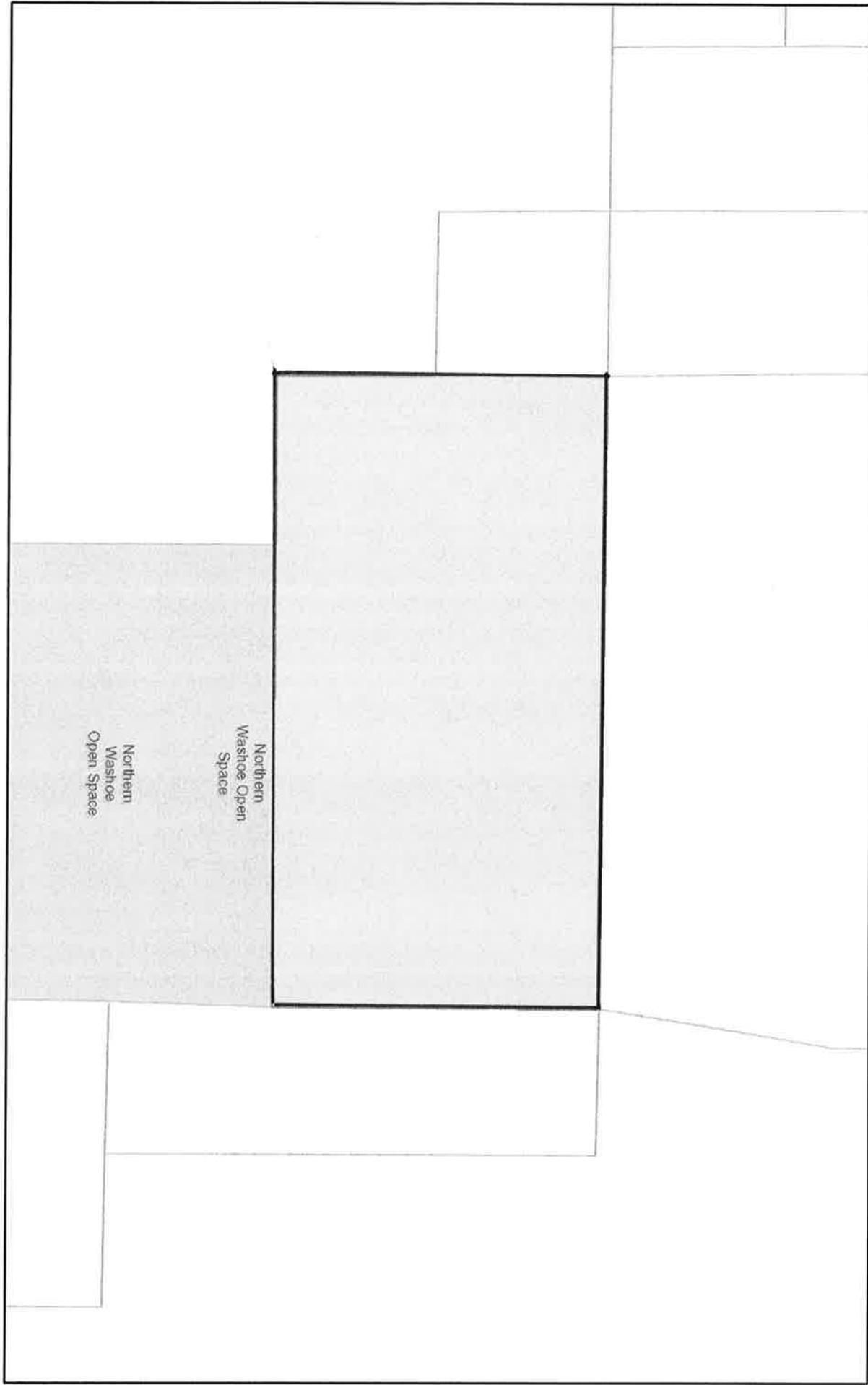
Override 1

APN



Washoe County GIS

This information for illustrative purposes only. Not be used for boundary resolution or location and not intended to be used for measurement, calculation, or delineation.



June 13, 2018

polygonLayer

Override 1

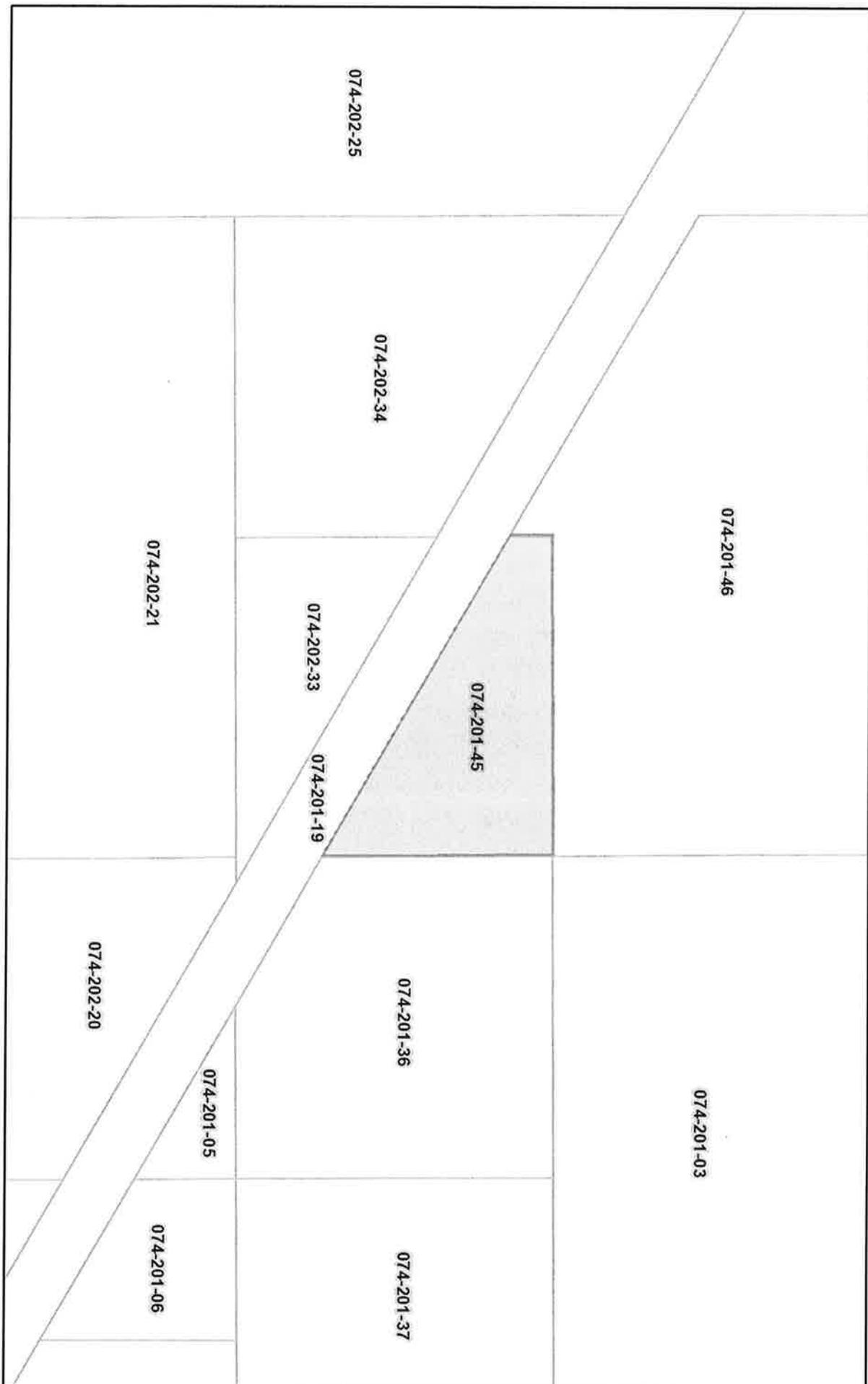
APN



Washoe County GIS

This information for illustrative purposes only. Not be used for boundary resolution or location and not intended to be used for measurement, calculation, or delineation.

074-201-45

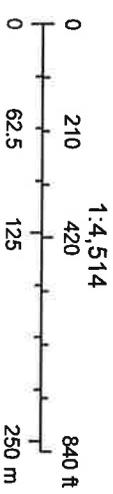


June 13, 2018

polygonLayer

Override 1

APN



This information for illustrative purposes only. Not be used for boundary resolution or location and not intended to be used for measurement, calculation or delineation.

Washoe County GIS

074-202-33

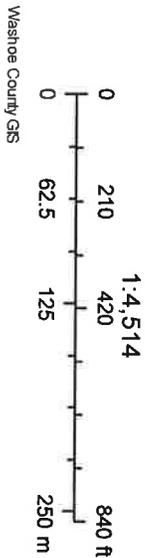


June 13, 2018

polygonLayer


Override 1

APN



This information is for illustrative purposes only. Not to be used for boundary resolution or location and not intended to be used for measurement, calculation, or delineation.

074-241-12

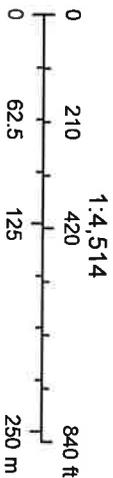


June 25, 2018

polygonLayer

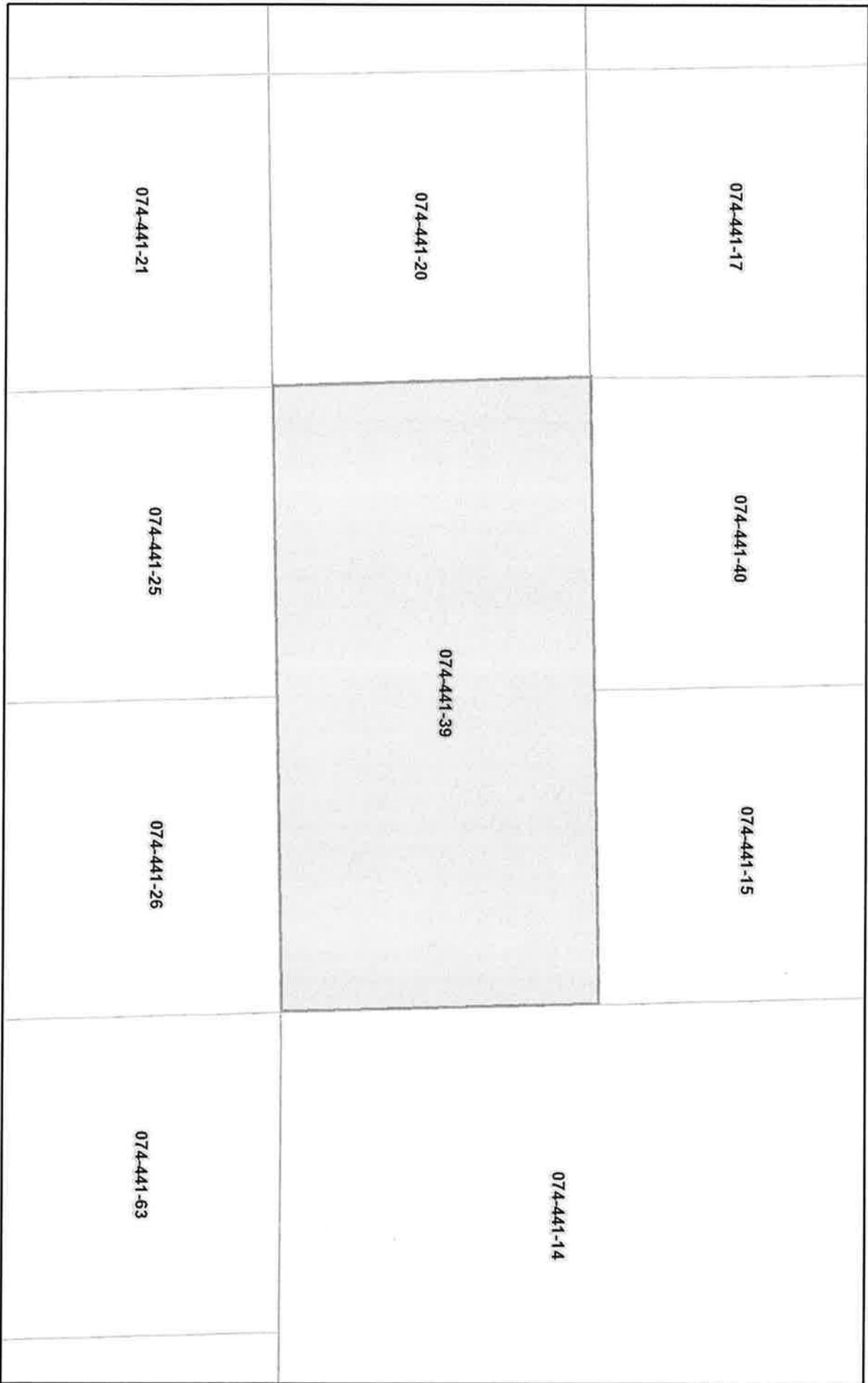
Override 1

APN



Washoe County GIS

074-441-39

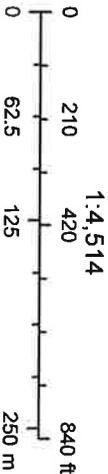


June 13, 2018

polygonLayer

Override 1


APN



Washoe County GIS

This information for illustrative purposes only. Not be used for boundary resolution or location and not intended to be used for measurement, calculation, or delineation.

074-441-66

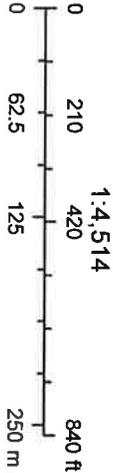


June 13, 2018

polygonLayer

Override 1


APN



Washoe County GIS

This information for illustrative purposes only. Not be used for boundary/resolution or location and not intended to be used for measurement, calculation, or delineation.

074-461-13

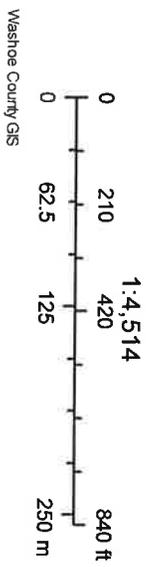


June 25, 2018

polygonLayer

Override 1

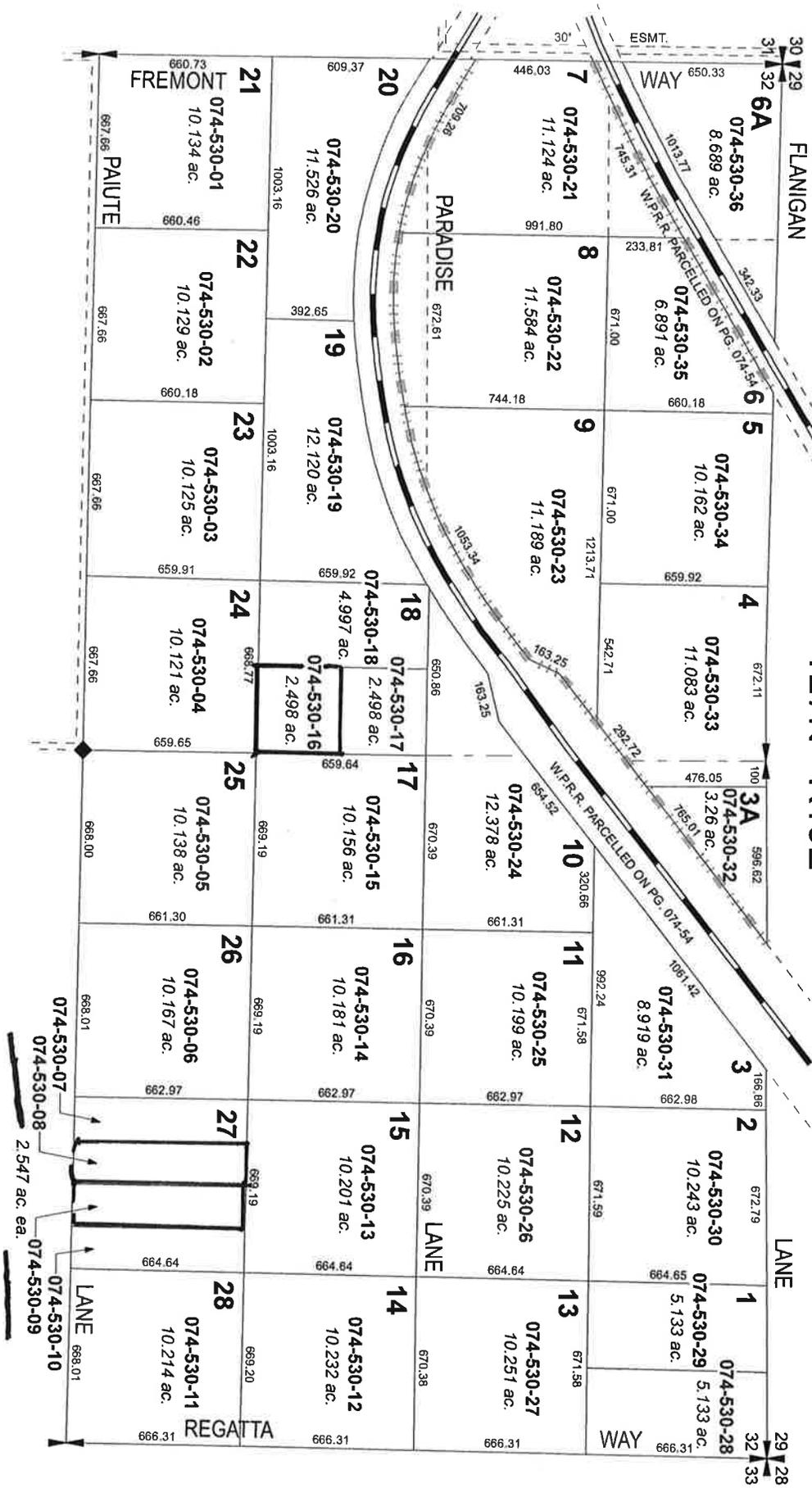
APN



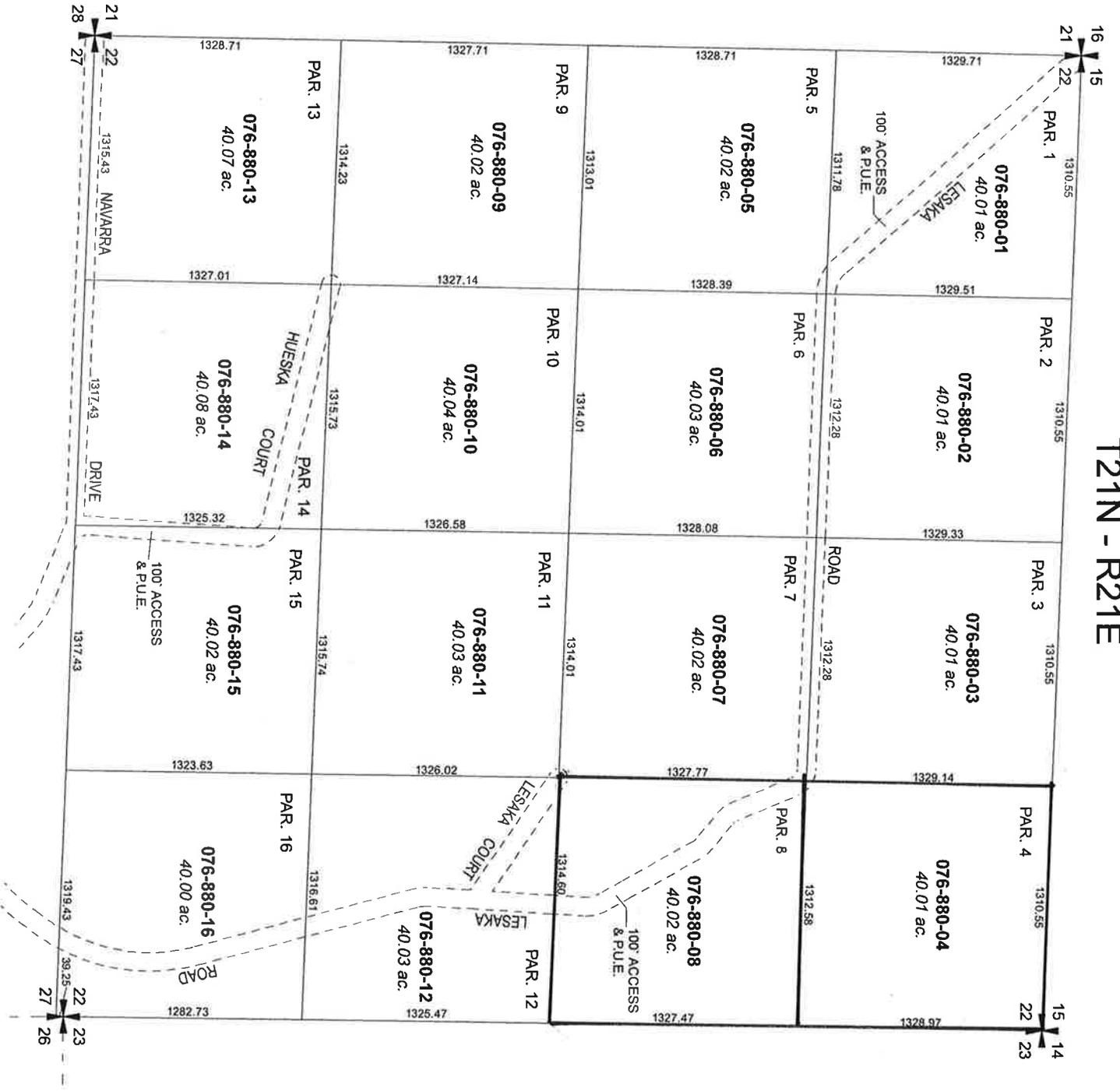
This information for illustrative purposes only. Not be used for boundary resolution or location and not intended to be used for measurement, calculation, or delineation.

PYRAMID LAKE RANCHES UNIT NO. 3

(UNOFFICIAL) RECORD OF SURVEY #404 NORTH 1/2 OF SEC. 32 T27N - R19E

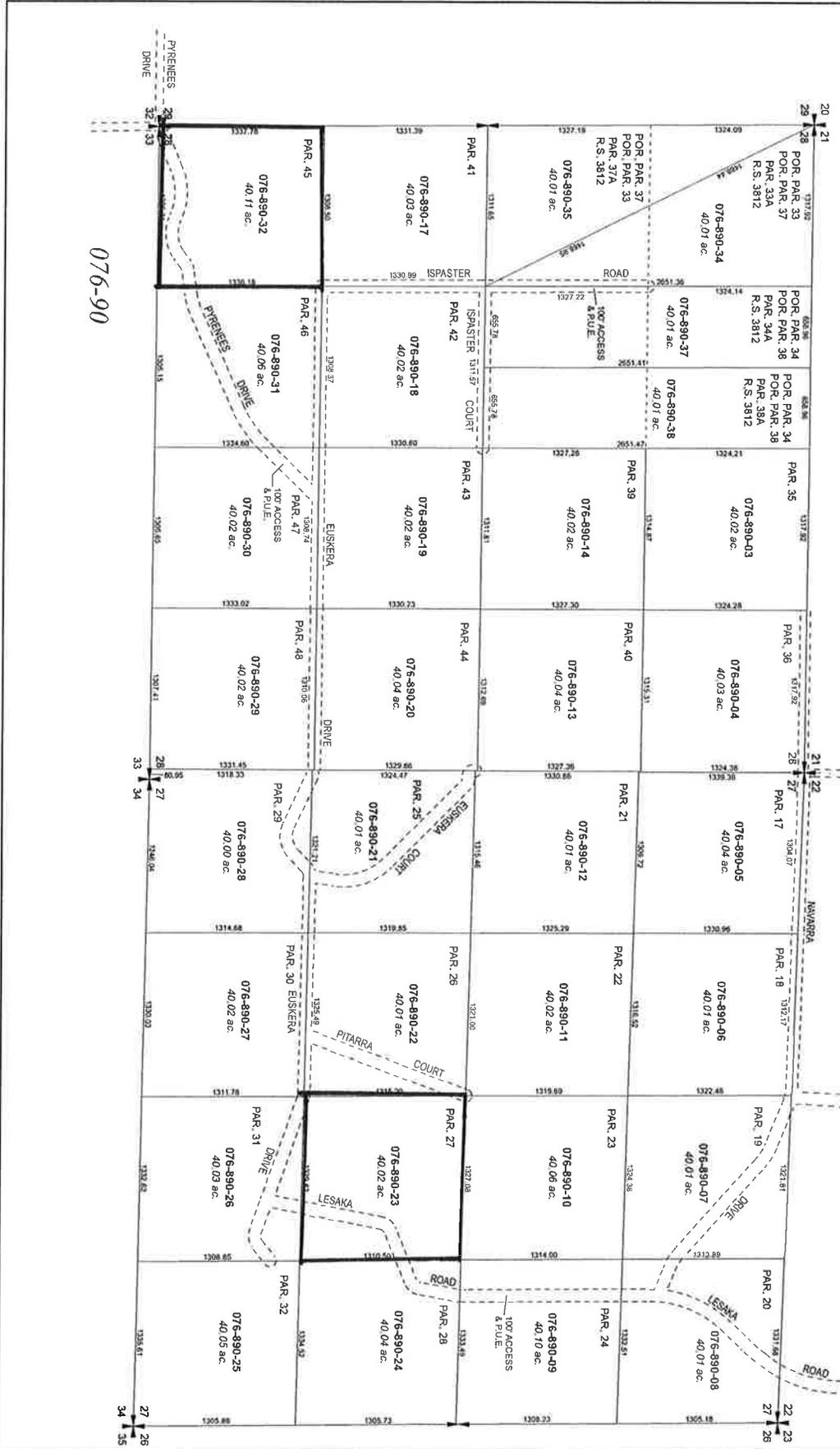


SECTION 22 T21N - R21E



MAP OF DIVISION INTO LARGE PARCELS # 167

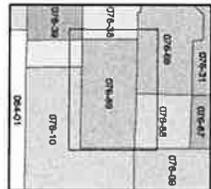
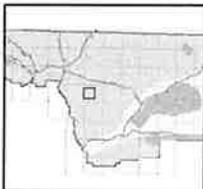

SECTIONS 27 & 28 T21N - R21E



Assessor's Map Number
076-89

STATE OF NEVADA
WASHOE COUNTY
ASSESSOR'S OFFICE
Joshua G. Wilson, Assessor

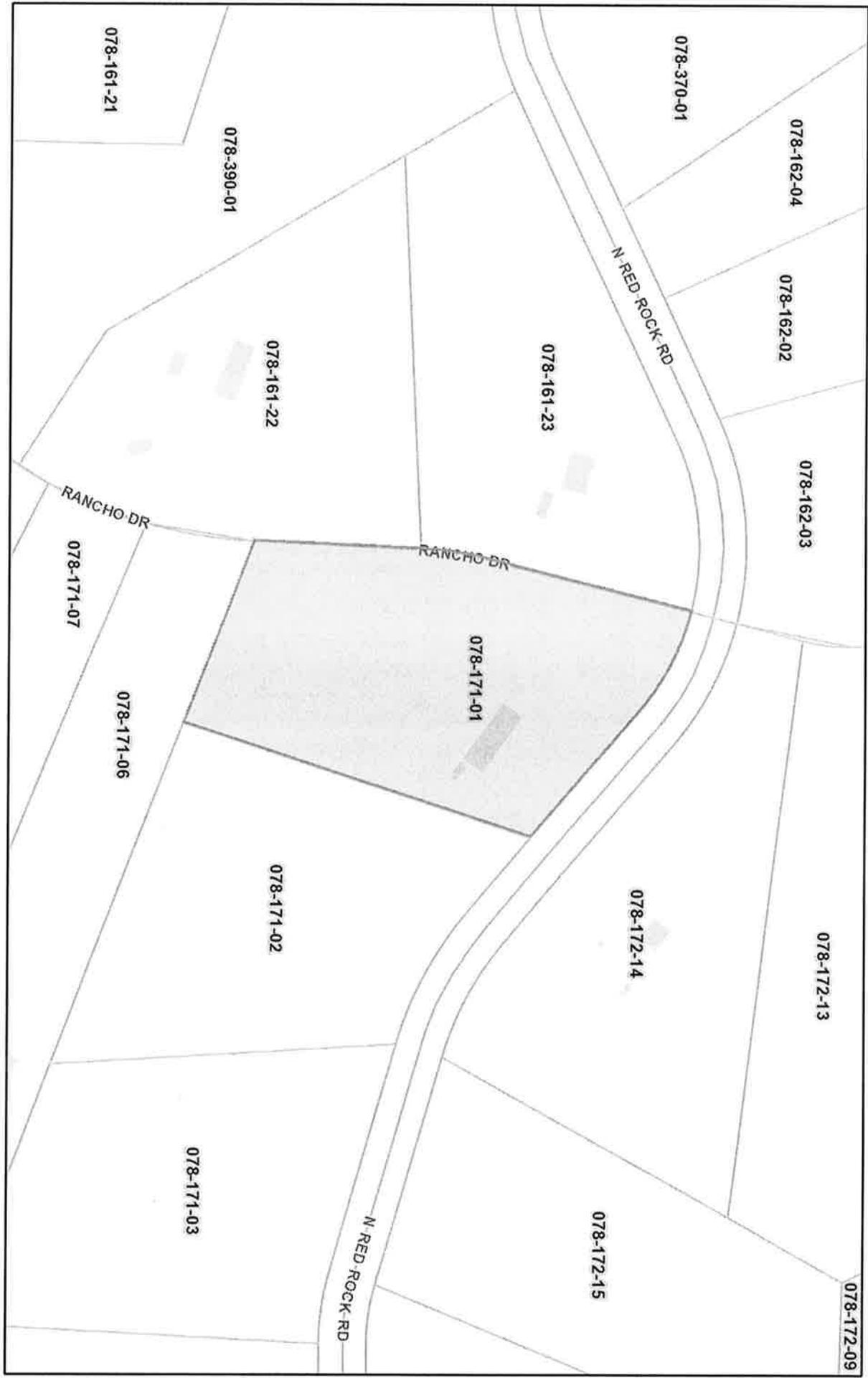
1001 East Main Street
Building D
Reno, Nevada 89512
(775) 226-4231



created by: **TWV 6/22/2011**
last updated:
area previously shown on map(s)
076-10

NOTE: This map was prepared for the use of the Washoe County Assessor for assessment and tax purposes. It is not intended to be a survey of the premises. No liability is assumed as to the sufficiency or accuracy of the data depicted hereon.

078-171-01

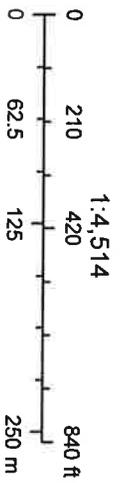


June 13, 2018

polygonLayer

Override 1

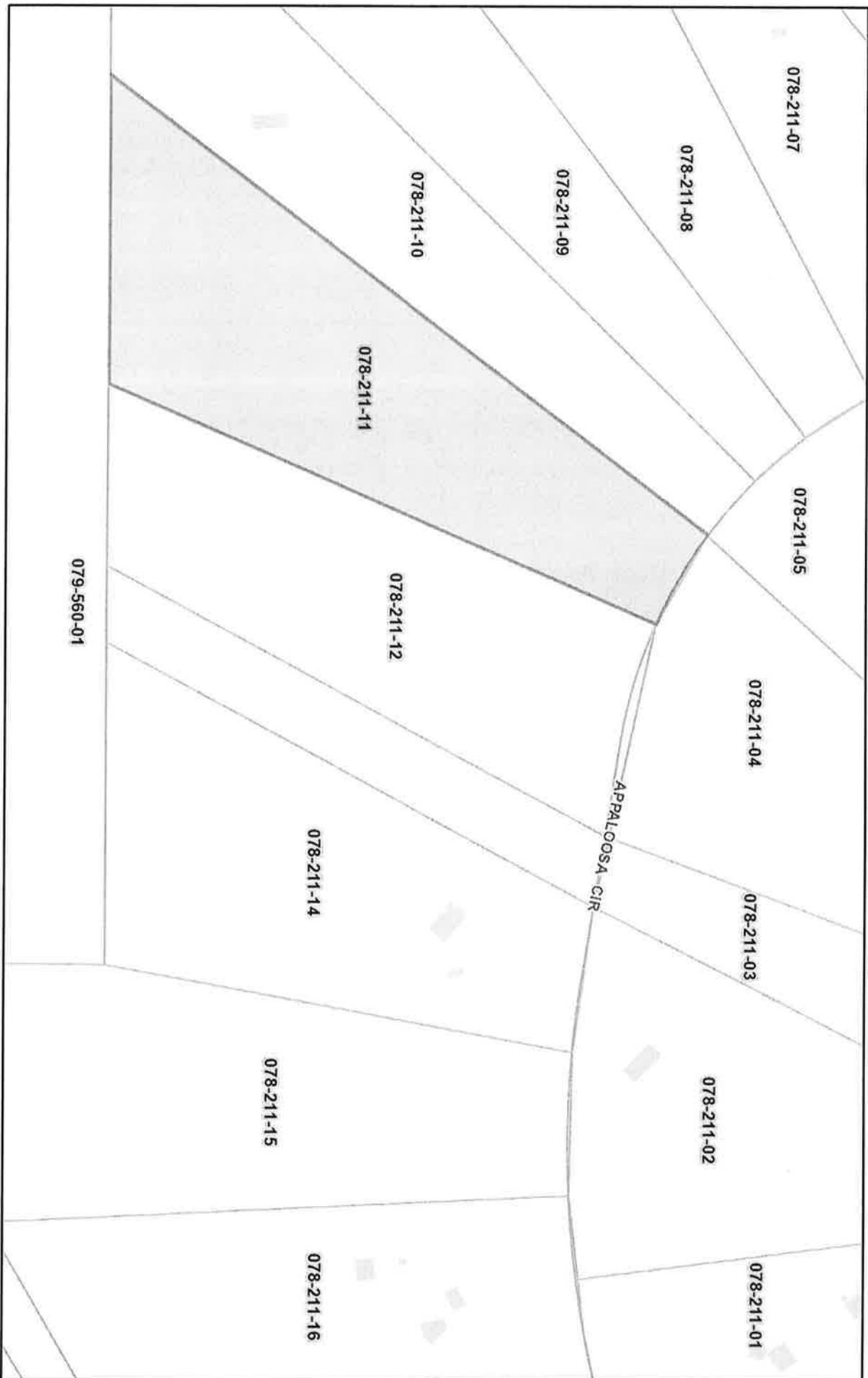
APN



Washoe County GIS

This information for illustrative purposes only. Not be used for boundary/resolution or location and not intended to be used for measurement, calculation, or delineation.

078-211-11

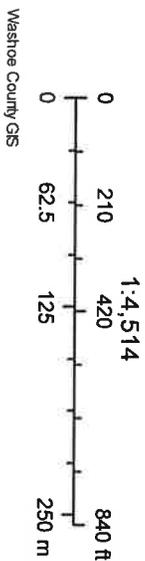


June 13, 2018

polygonLayer

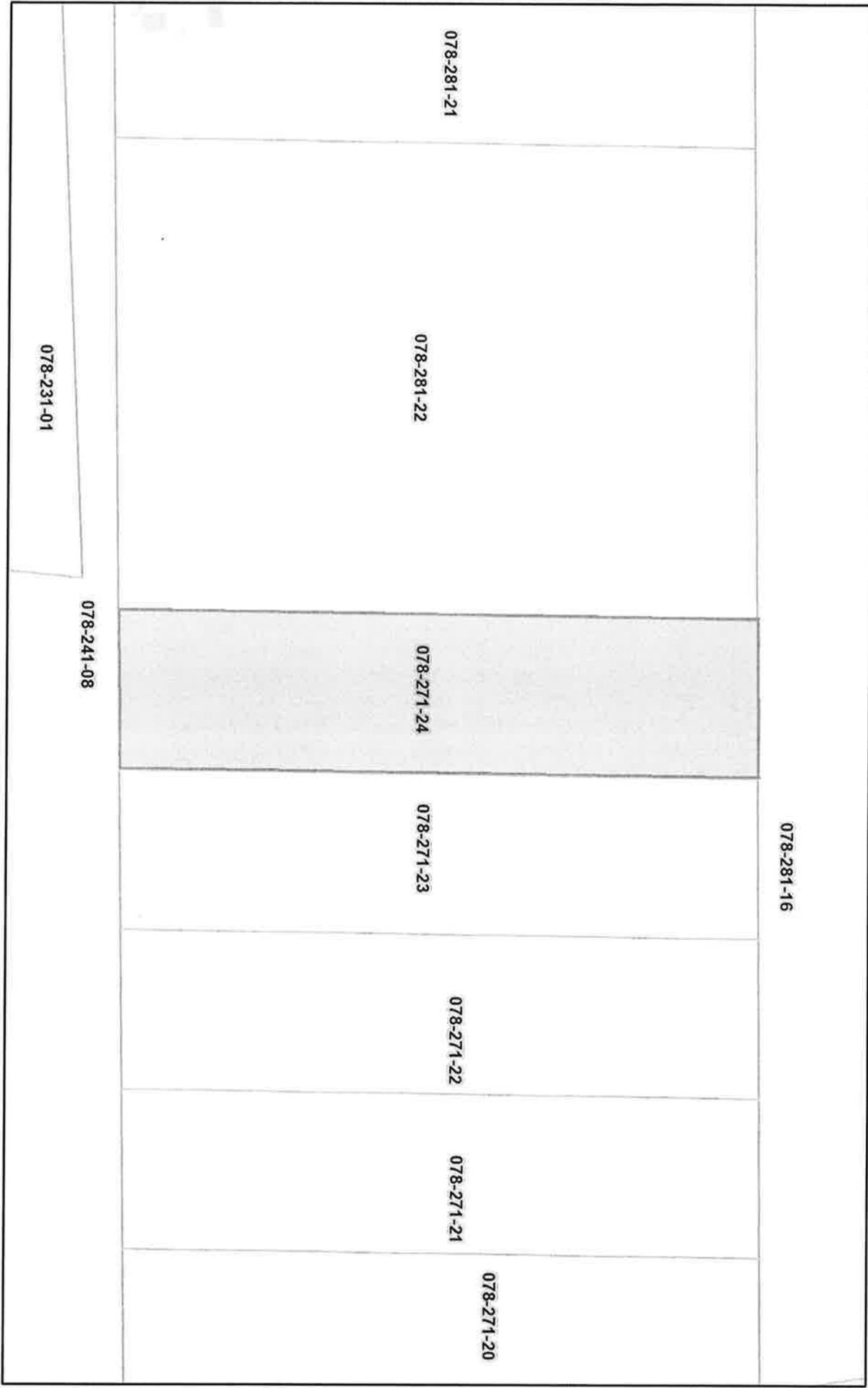
Override 1

APN



This information for illustrative purposes only. Not be used for boundary resolution or location and not intended to be used for measurement, calculation, or delineation.

078-271-24

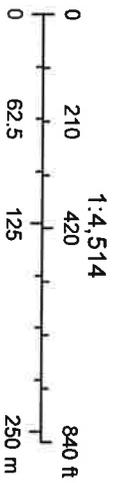


June 13, 2018

polygonLayer

Override 1

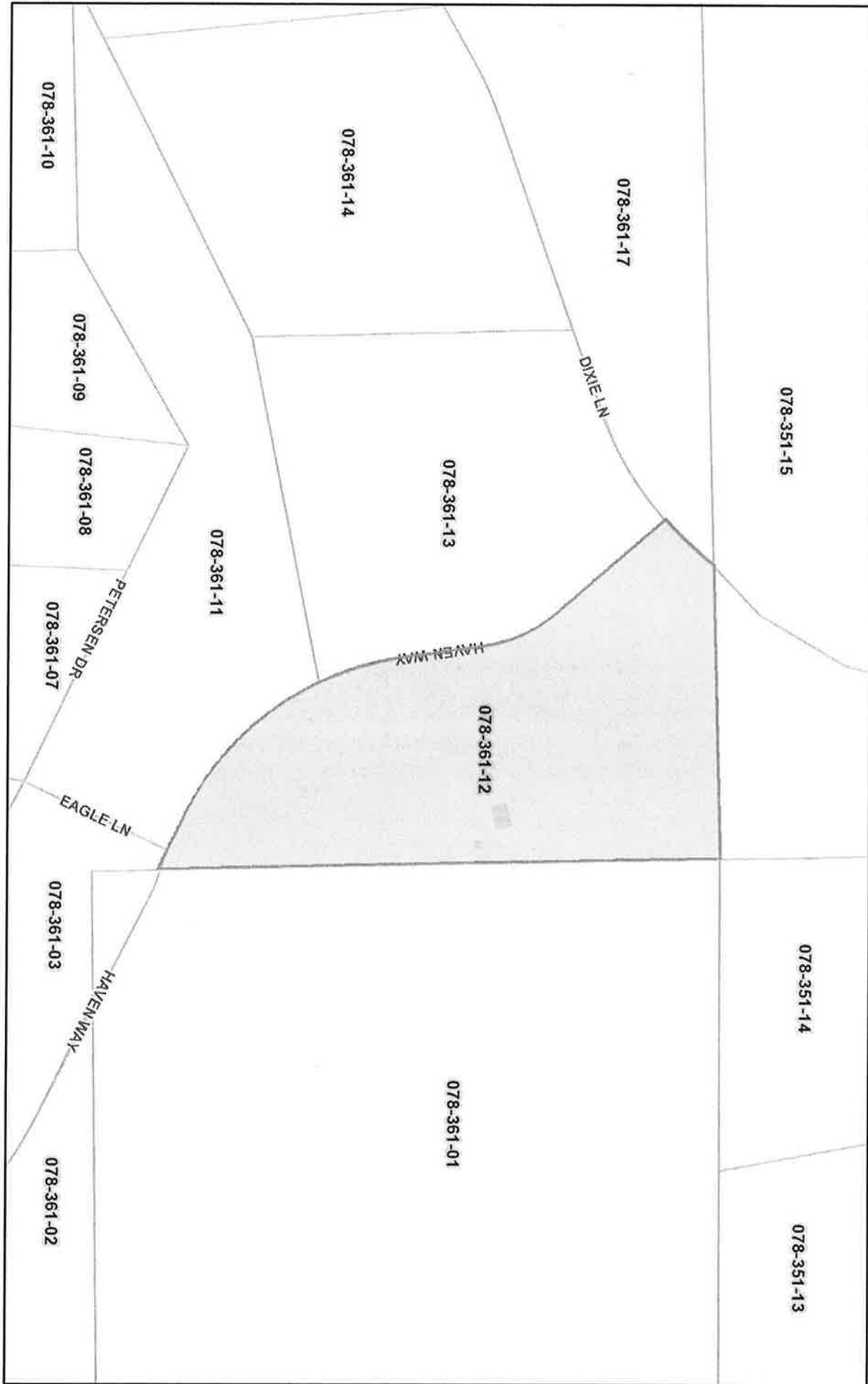
APN



Washoe County GIS

This information for illustrative purposes only. Not be used for boundary resolution or location and not intended to be used for measurement, calculation, or delineation.

078-361-12

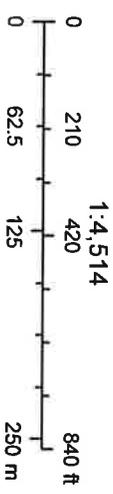


June 13, 2018

polygonLayer

Override 1

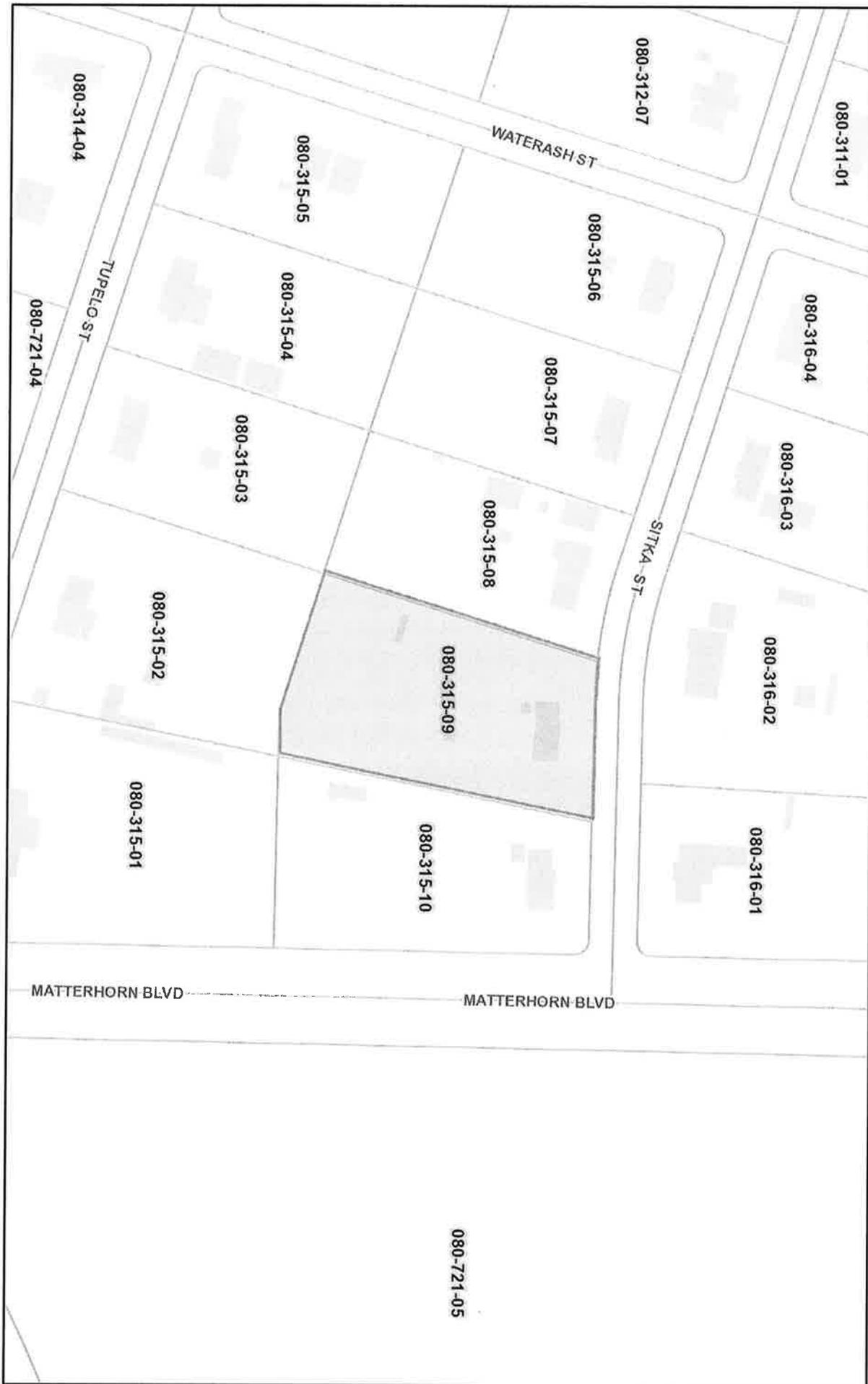
APN



Washoe County GIS

This information for illustrative purposes only. Not be used for boundary resolution or location and not intended to be used for measurement, calculation, or delineation.

080-315-09



June 13, 2018

polygonLayer

Override 1

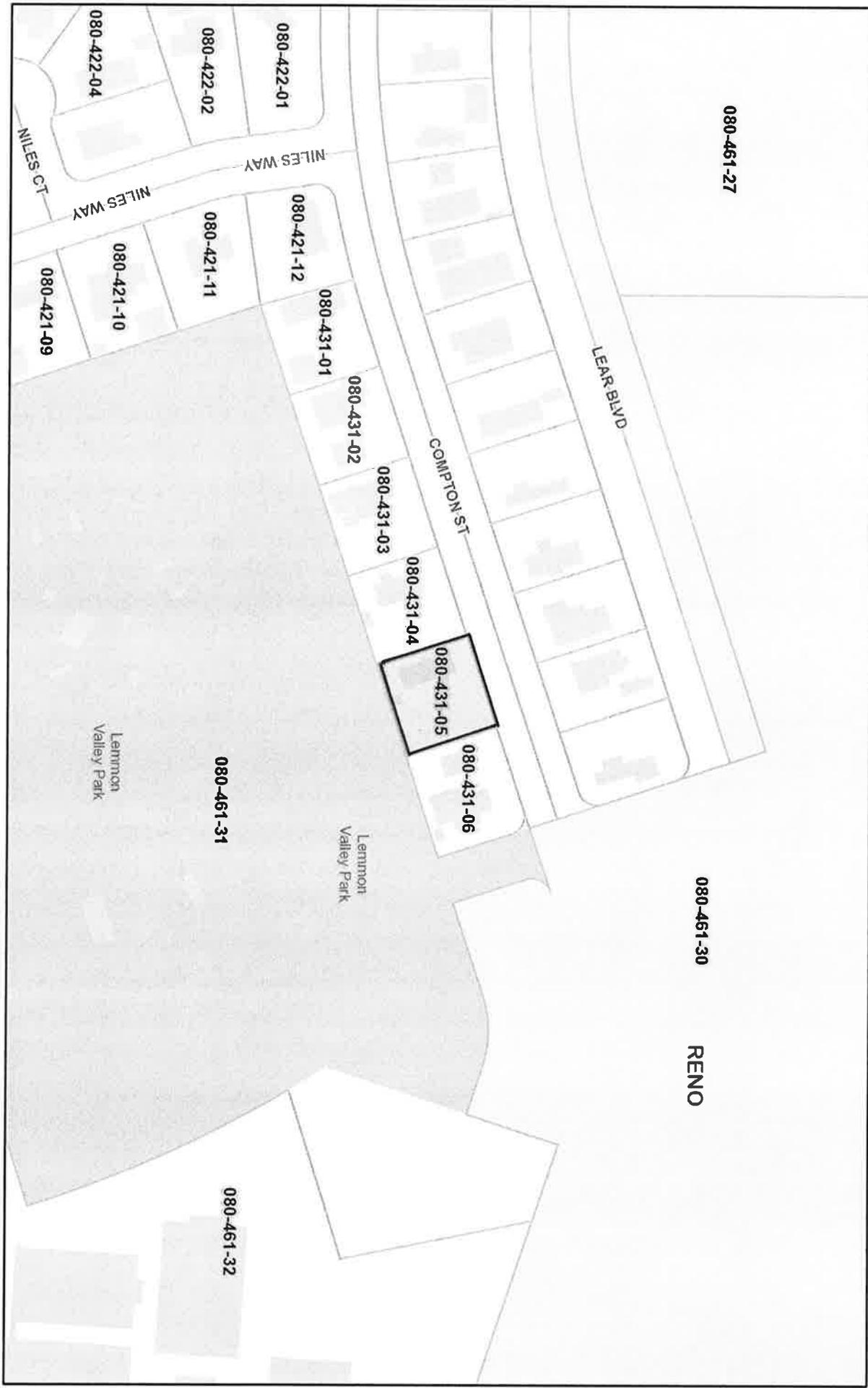
APN



Washoe County GIS

This information for illustrative purposes only. Not be used for boundary resolution or location and not intended to be used for measurement, calculation, or delineation.

080-431-05

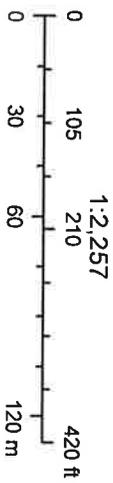


June 13, 2018

polygonLayer

Override 1

APN



Washoe County GIS

This information for illustrative purposes only. Not be used for boundary resolution or location and not intended to be used for measurement, calculation, or delineation.

080-541-27



June 13, 2018

polygonLayer

Override 1

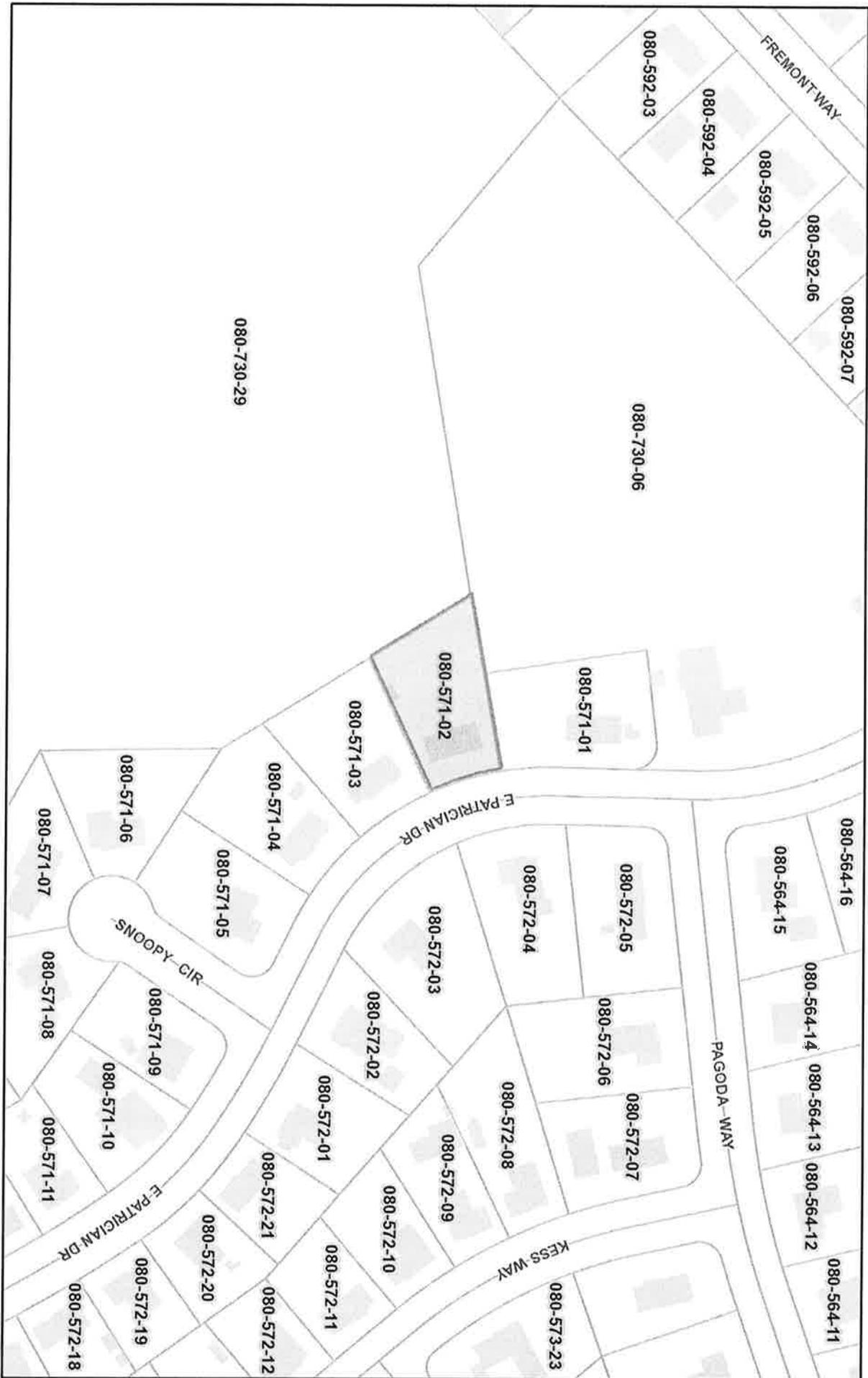
APN



Washoe County GIS

This information for illustrative purposes only. Not be used for boundary resolution or location and not intended to be used for measurement, calculation, or delineation.

080-571-02

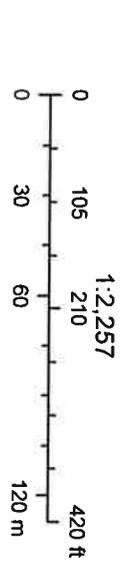


June 13, 2018

polygonLayer

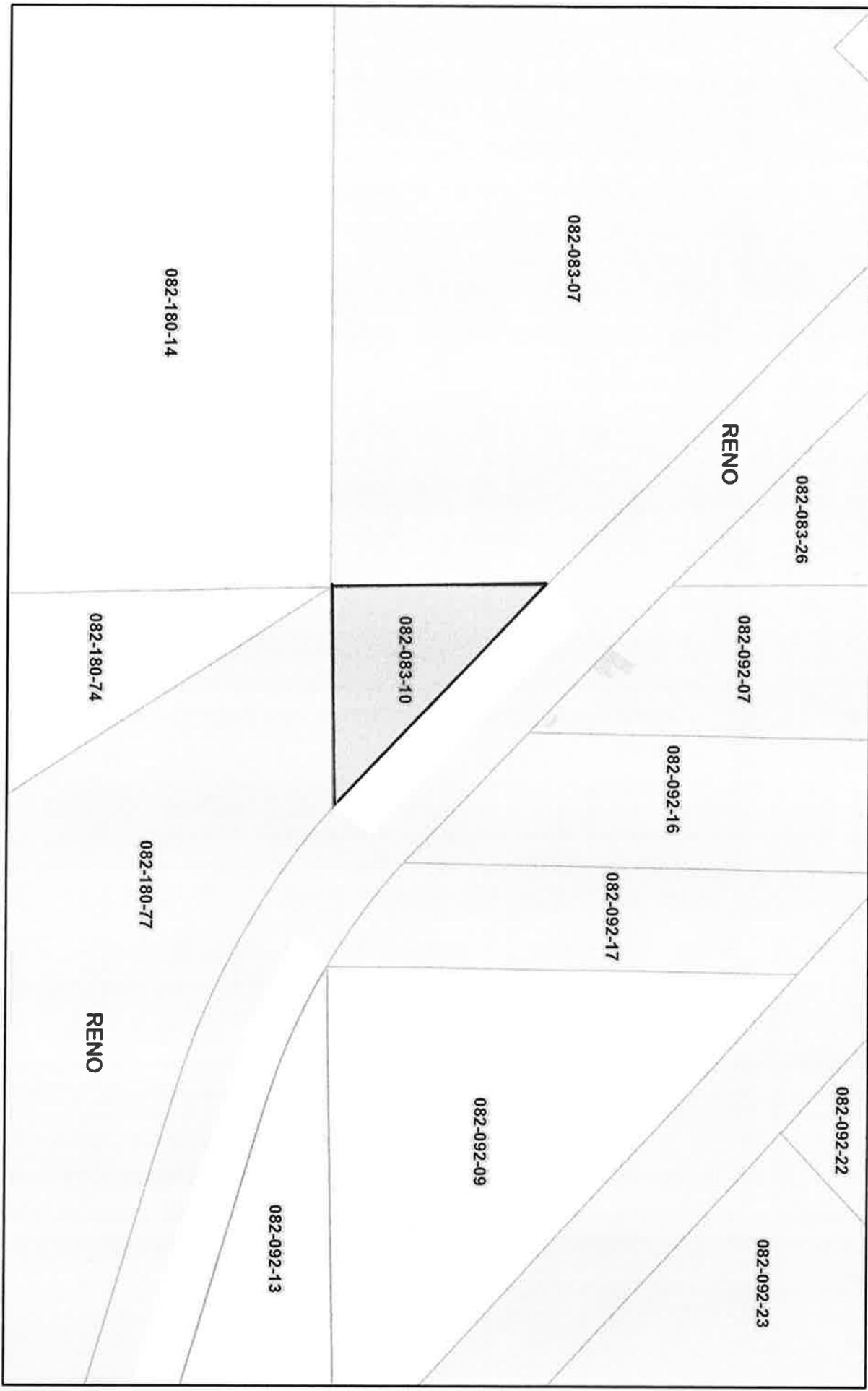
Override 1

APN



This information for illustrative purposes only. Not be used for boundary resolution or location and not intended to be used for measurement, calculation, or delineation.

082-083-10

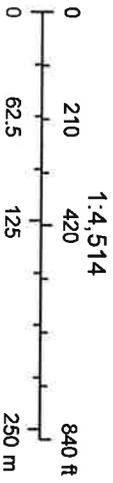


June 13, 2018

polygonLayer

Override 1

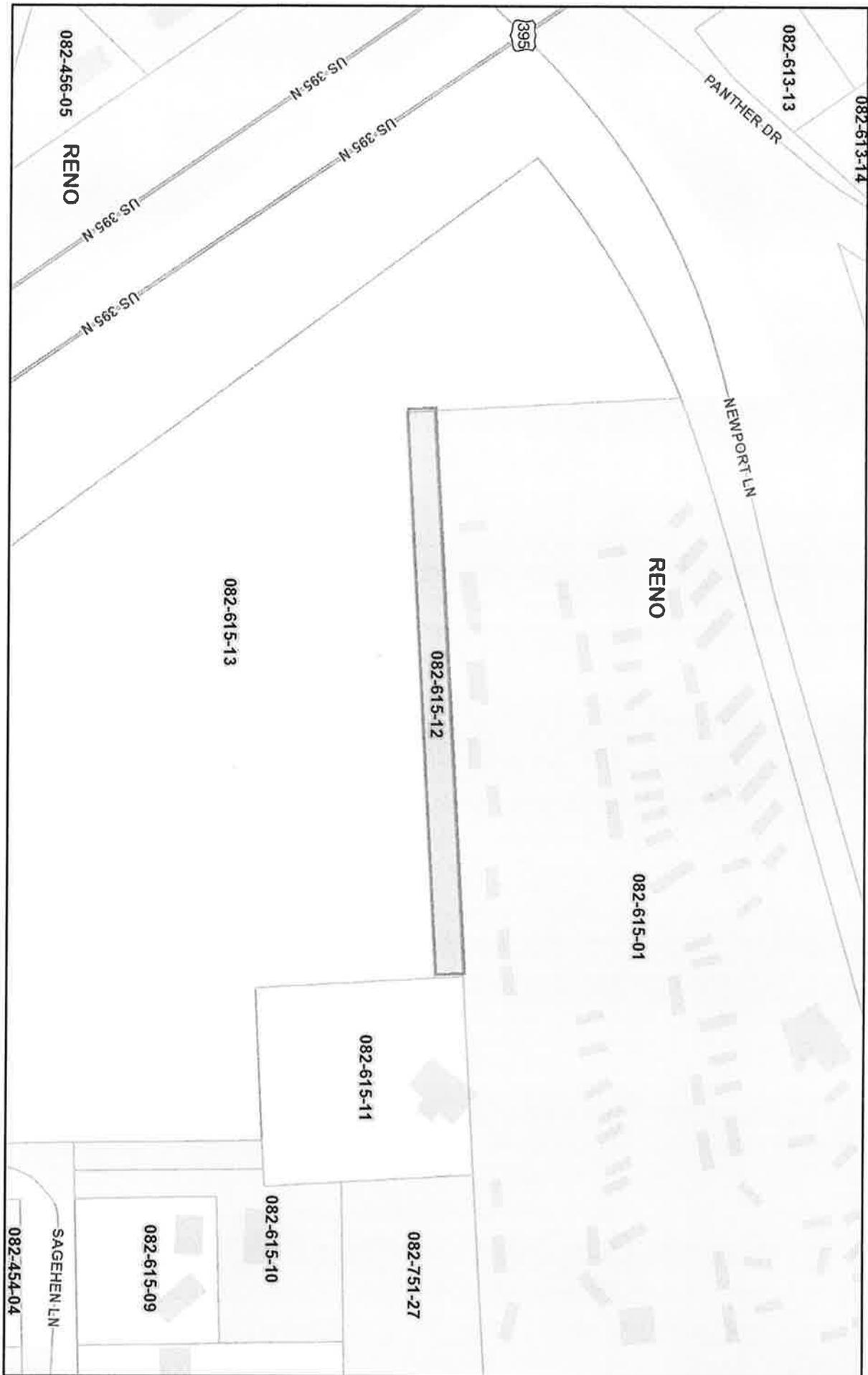
APN



Washoe County GIS

This information for illustrative purposes only. Not be used for boundary resolution or location and not intended to be used for measurement, calculation, or delineation.

082-615-12



June 13, 2018

polygonLayer

Override 1

APN



This information for illustrative purposes only. Not be used for boundary resolution or location and not intended to be used for measurement, calculation, or delineation.

084-180-02



June 13, 2018

polygonLayer

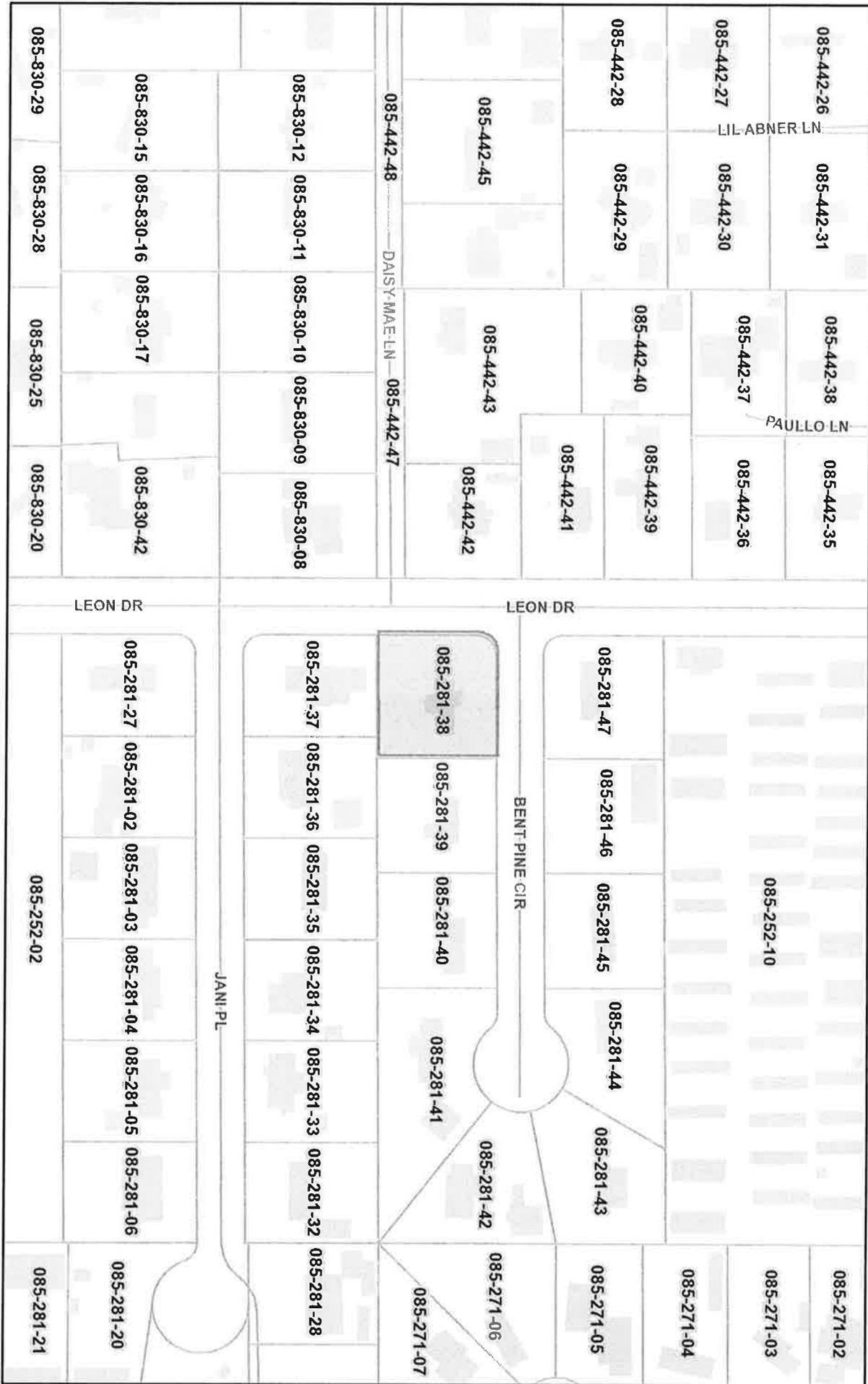
Override 1

APN



This information for illustrative purposes only. Not be used for boundary resolution or location and not intended to be used for measurement, calculation, or delineation.

085-281-38



June 13, 2018

polygonLayer


Override 1

APN



This information for illustrative purposes only. Not to be used for boundary resolution or location and not intended to be used for measurement, calculation, or delineation.

085-412-70

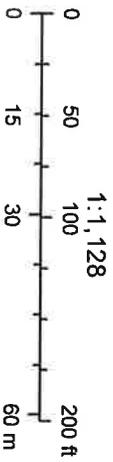


June 13, 2018

polygonLayer

Override 1

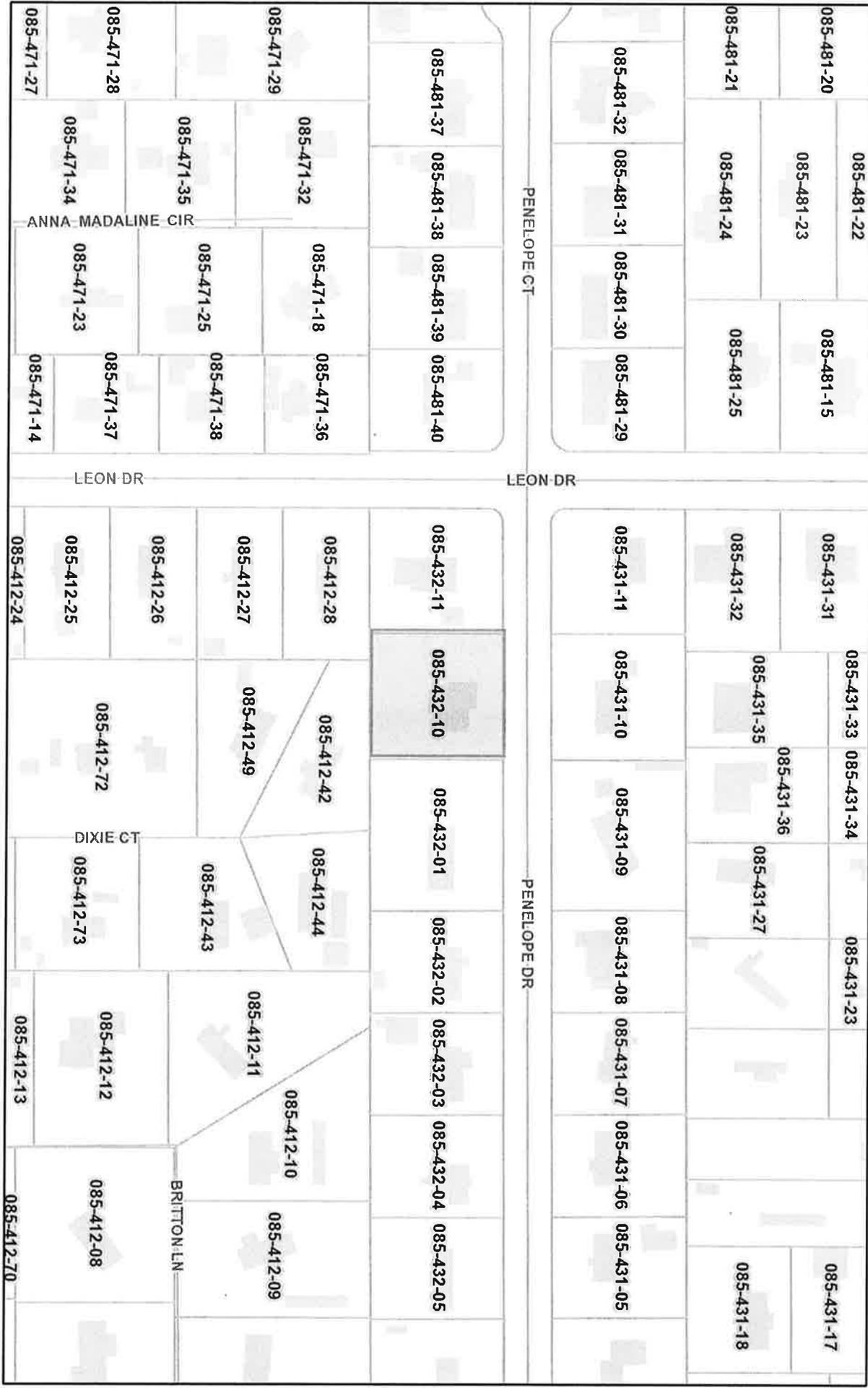
APN



Washoe County GIS

This information for illustrative purposes only. Not be used for boundary resolution or location and not intended to be used for measurement, calculation, or delineation.

085-432-10

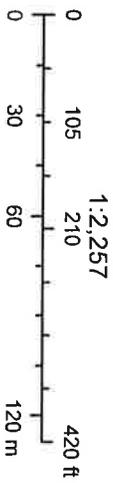


June 13, 2018

polygonLayer

Override 1

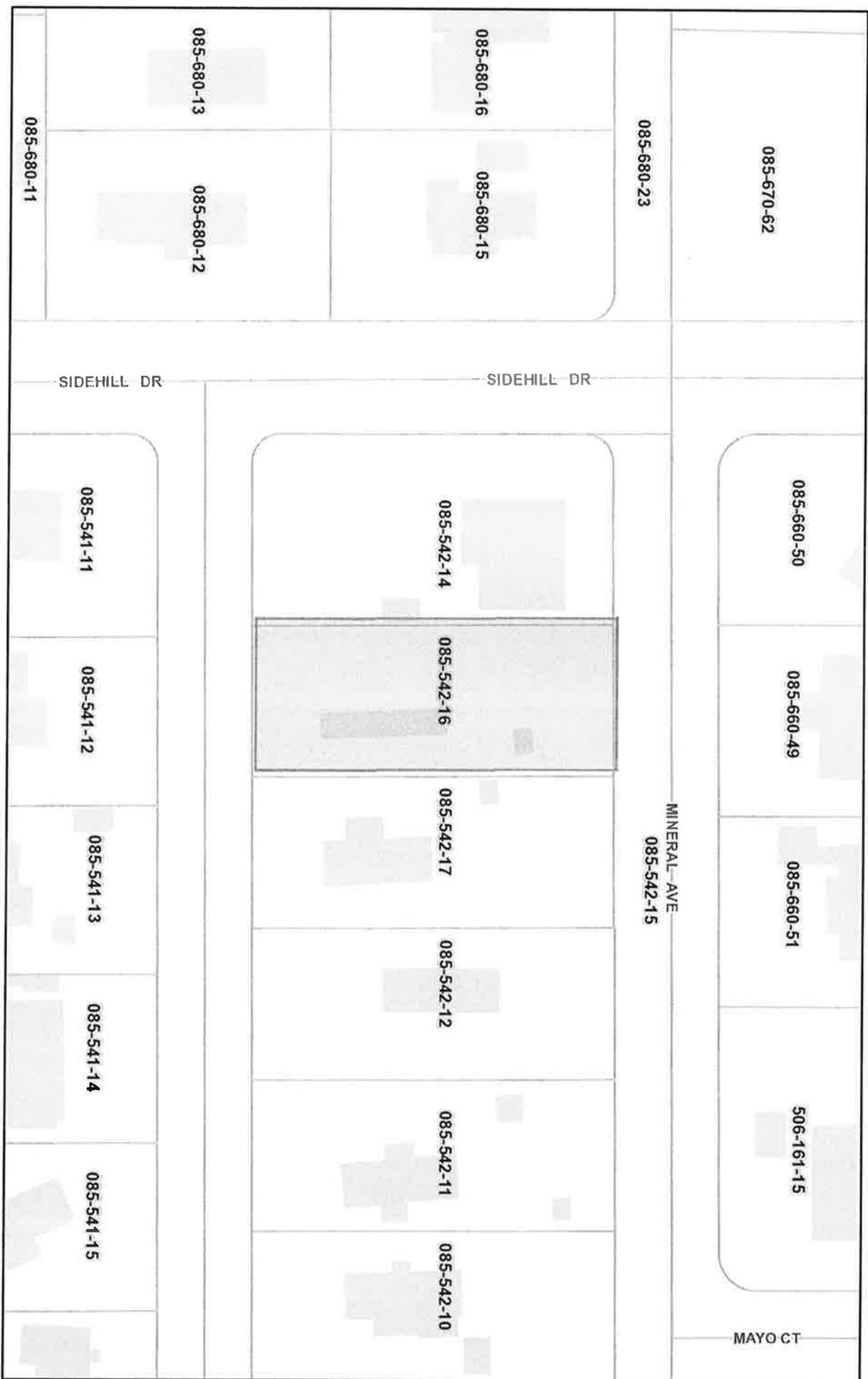
APN



Washoe County GIS

This information for illustrative purposes only. Not be used for boundary resolution or location and not intended to be used for measurement, calculation, or delineation.

085-542-16

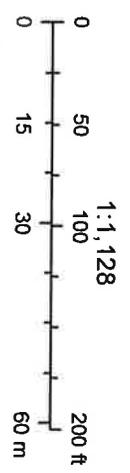


June 13, 2018

polygonLayer

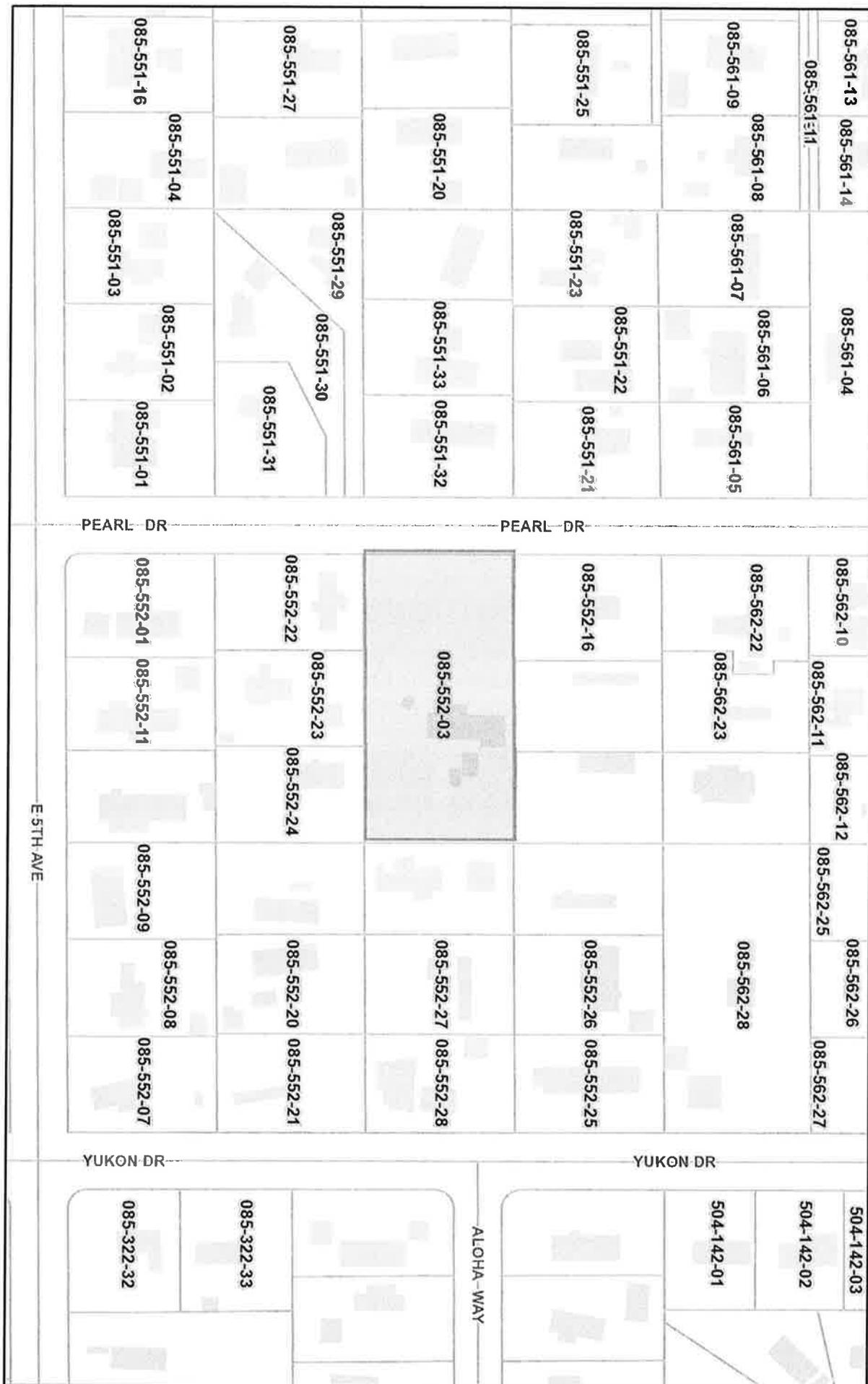
Override 1

APN



This information for illustrative purposes only. Not be used for boundary resolution or location and not intended to be used for measurement, calculation, or delineation.

085-552-03




June 25, 2018

polygonLayer

Override 1


APN



This information for illustrative purposes only. Not be used for boundary resolution or location and not intended to be used for measurement, calculation, or delineation.

Washoe County GIS

086-231-05



June 13, 2018

polygonLayer

Override 1

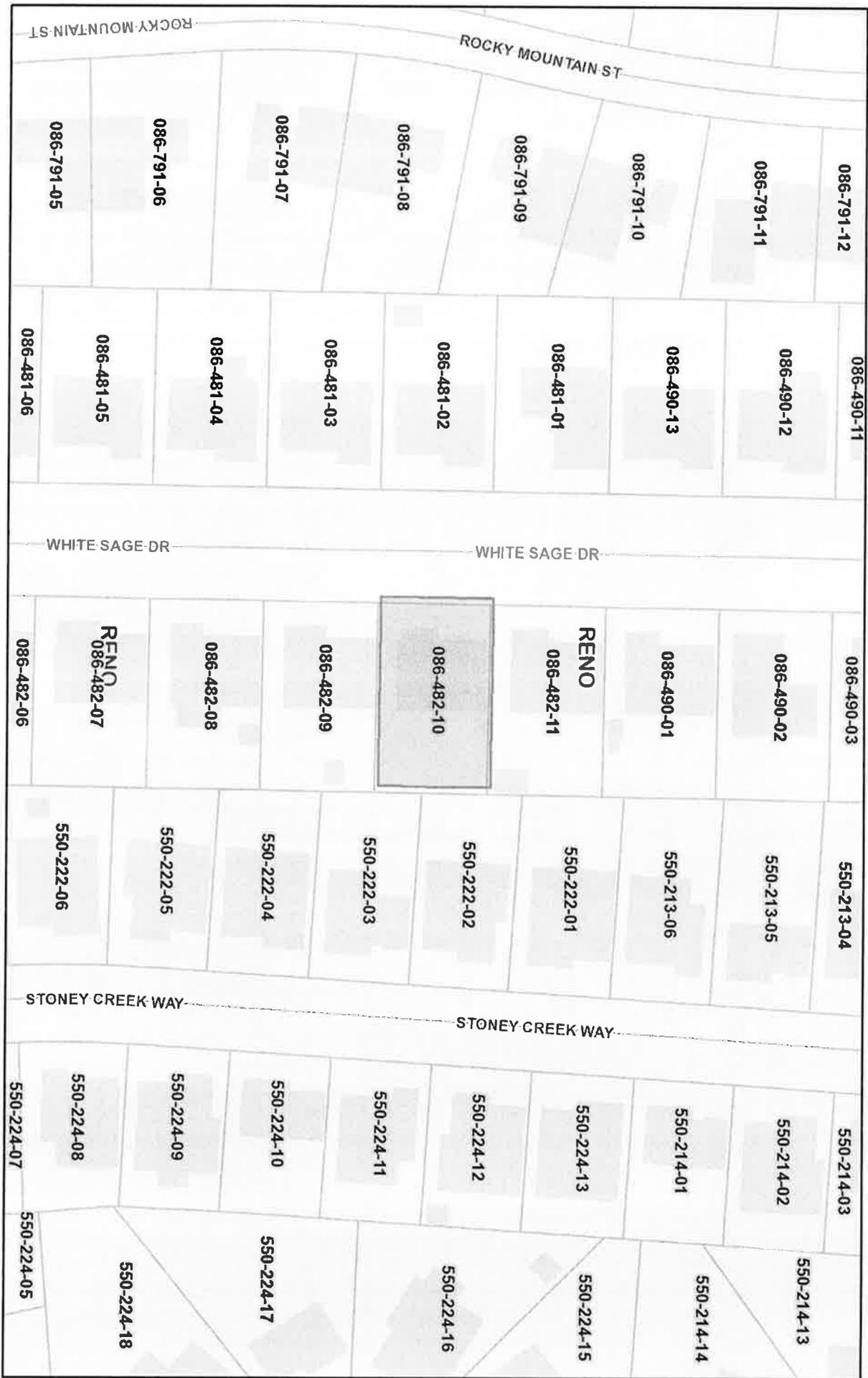
APN



Washoe County GIS

This information for illustrative purposes only. Not be used for boundary resolution or location and not intended to be used for measurement, calculation, or delineation.

086-482-10

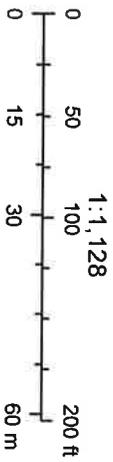


June 13, 2018

polygonLayer

Override 1

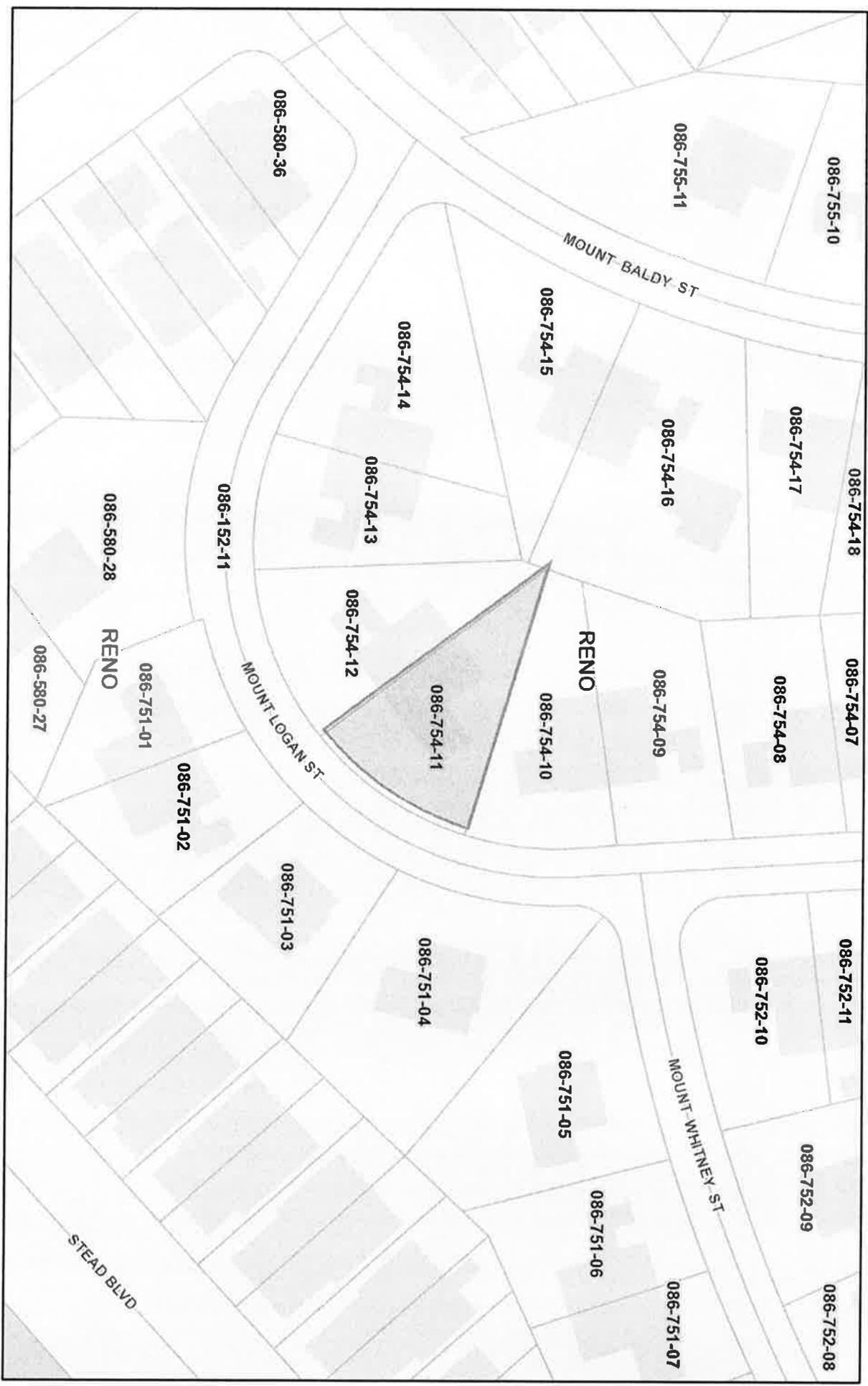
APN



Washoe County GIS

This information for illustrative purposes only. Not be used for boundary resolution or location and not intended to be used for measurement, calculation, or delineation.

086-754-11



June 13, 2018

polygonLayer

Override 1

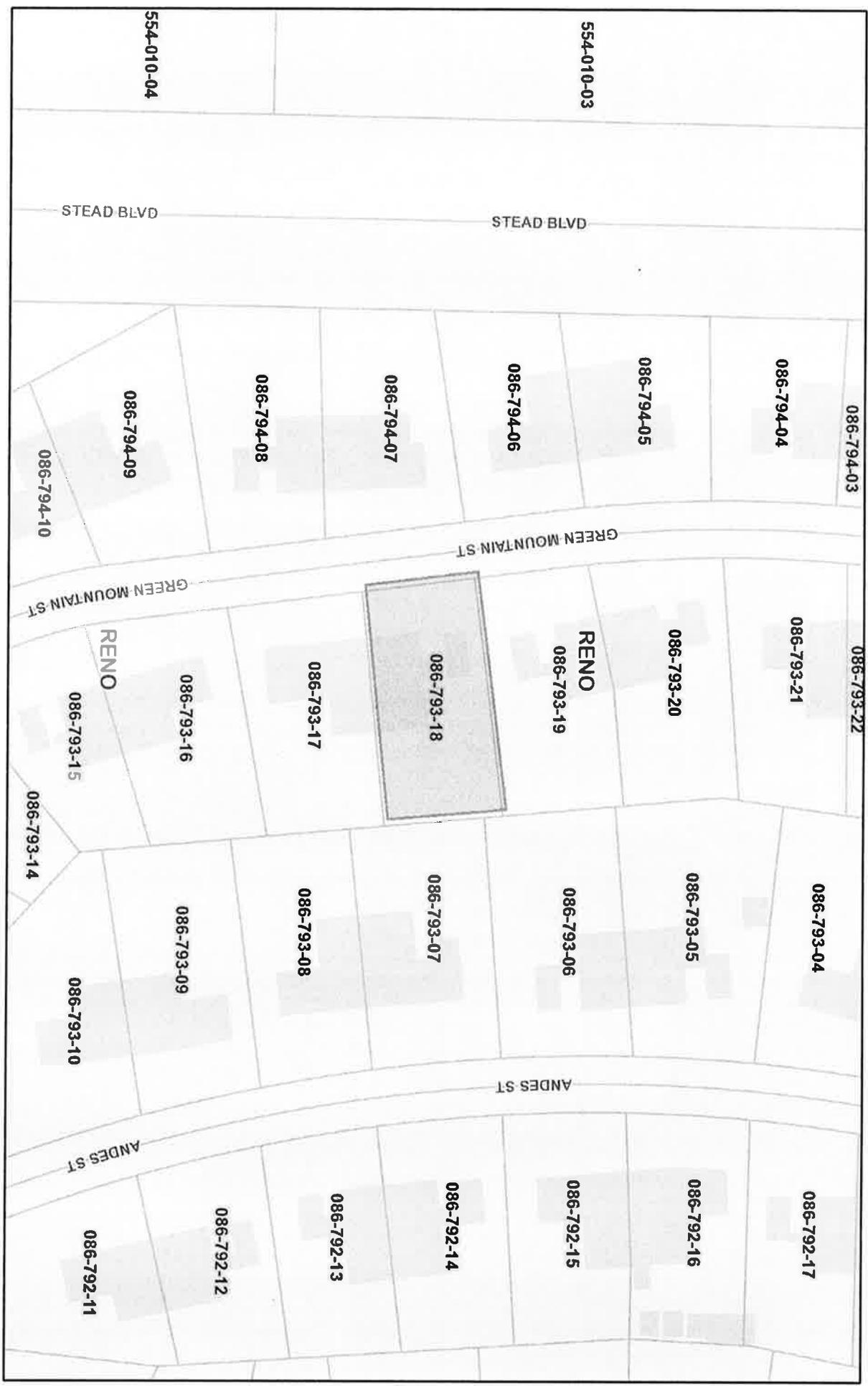
APN



Washoe County GIS

This information for illustrative purposes only. Not be used for boundary resolution or location and not intended to be used for measurement, calculation or delineation.

086-793-18



June 13, 2018

polygonLayer

Override 1

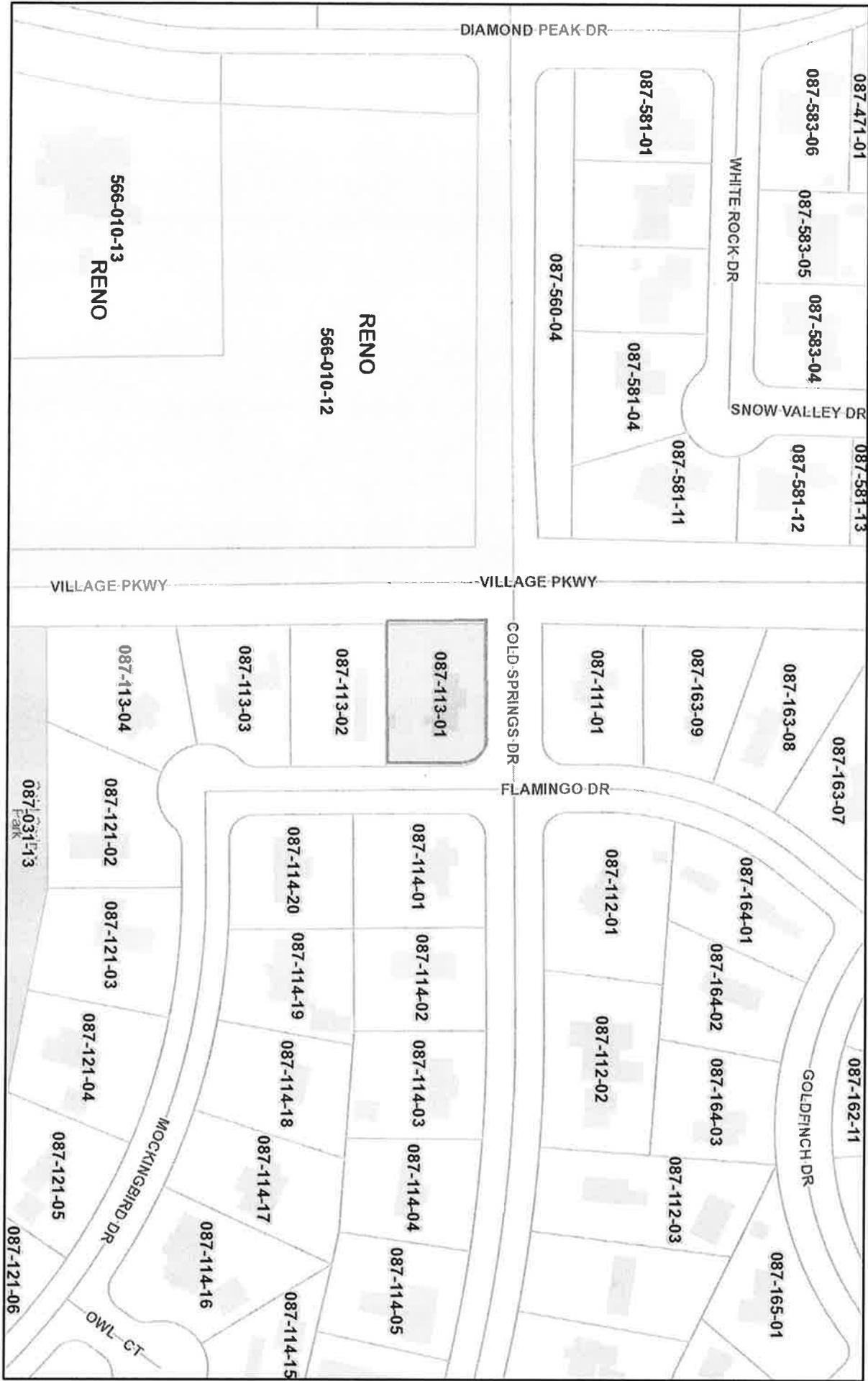
APN



Washoe County GIS

This information for illustrative purposes only. Not be used for boundary resolution or location and not intended to be used for measurement, calculation, or delineation.

087-113-01



June 13, 2018

polygonLayer

Override 1

APN



This information for illustrative purposes only. Not be used for boundary resolution or location and not intended to be used for measurement, calculation, or delineation.

Washoe County GIS

087-142-10

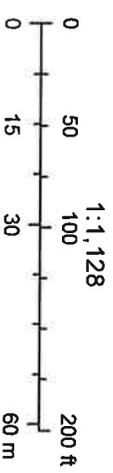


June 13, 2018

polygonLayer

Override 1

APN

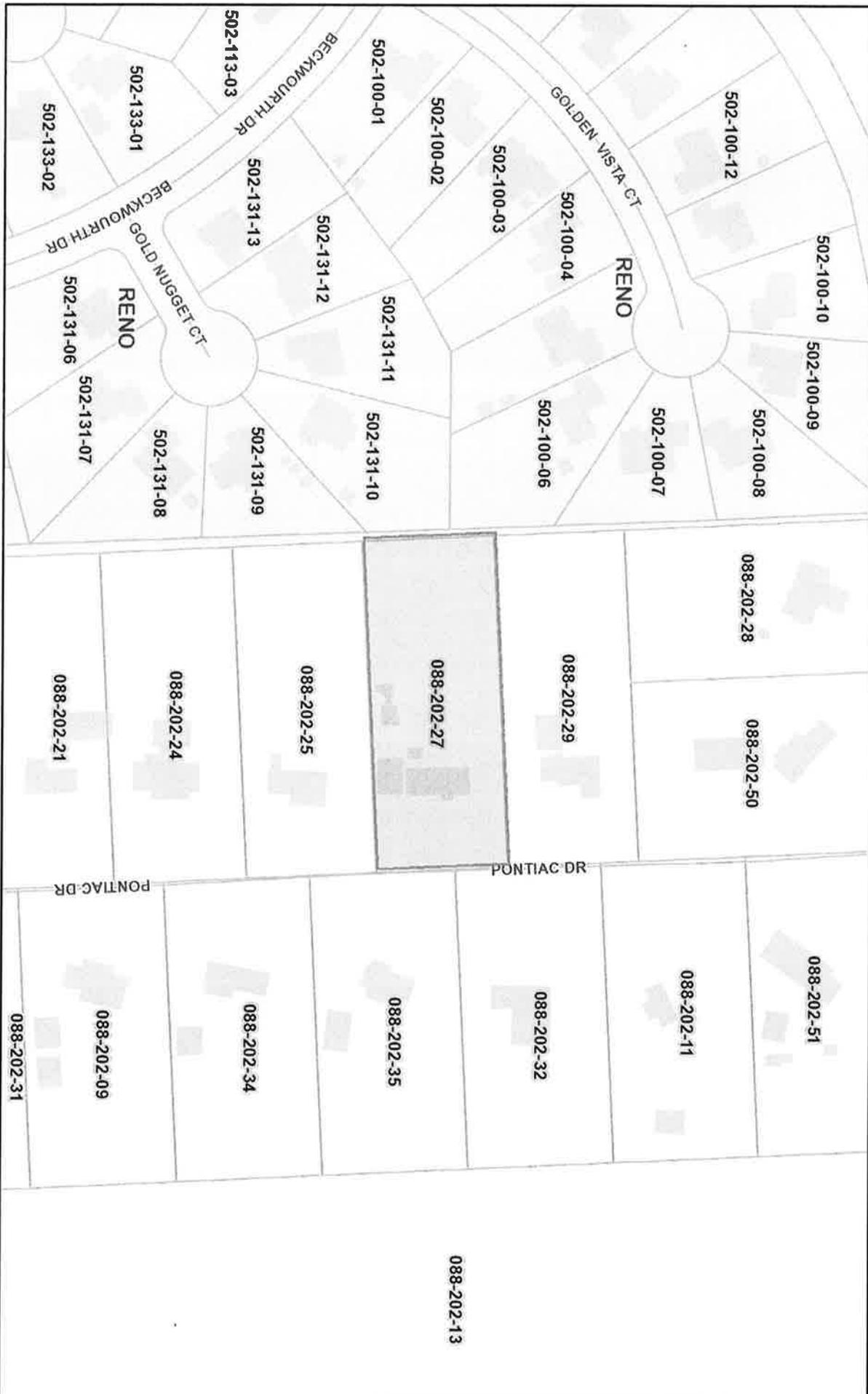


1:1,128

Washoe County GIS

This information for illustrative purposes only. Not be used for boundary resolution or location and not intended to be used for measurement, calculation, or delineation.

088-202-27

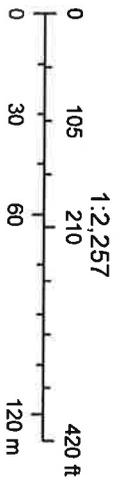


June 13, 2018

polygonLayer

Override 1

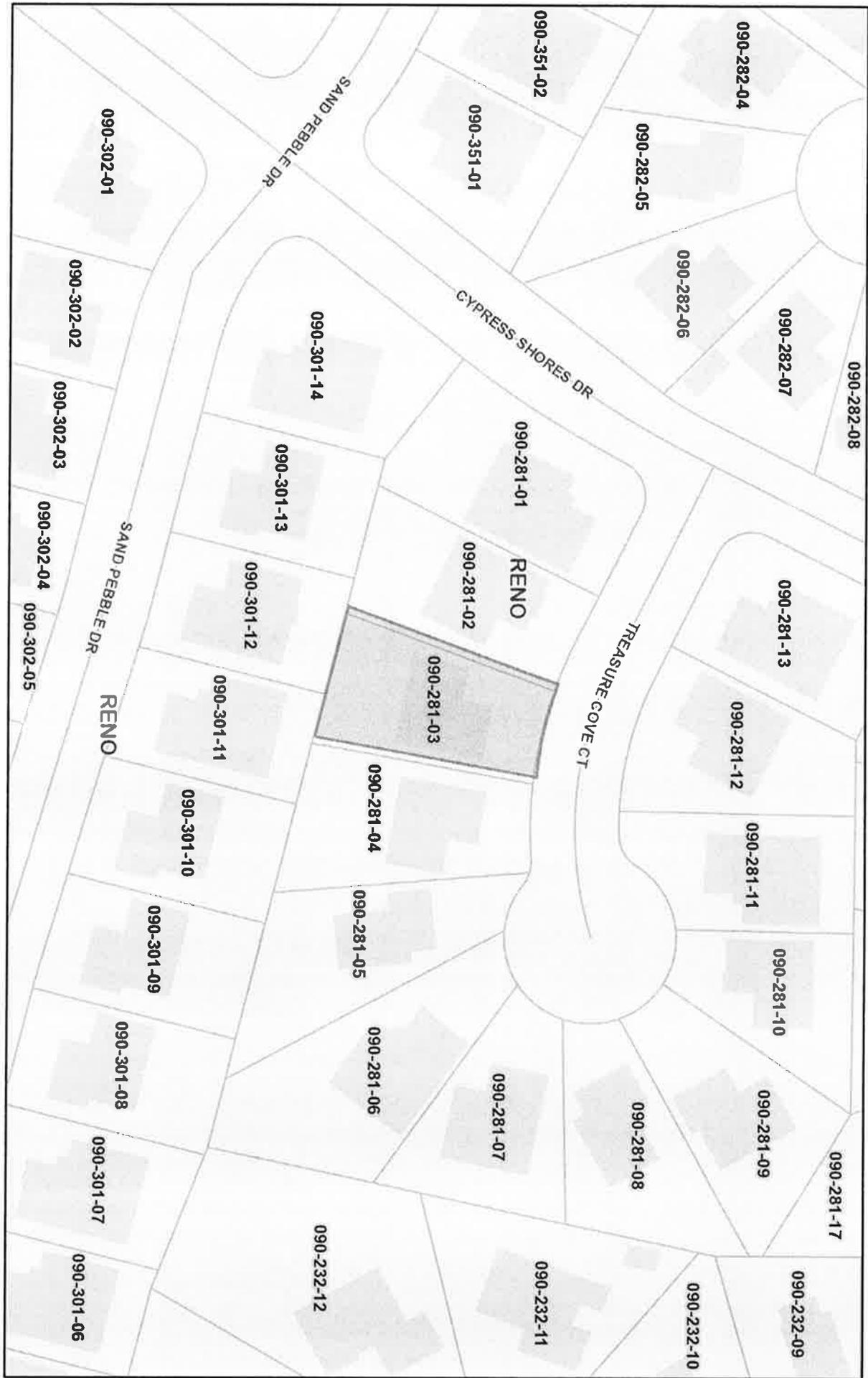
APN



This information for illustrative purposes only. Not be used for boundary resolution or location and not intended to be used for measurement, calculation, or delineation.

Washoe County GIS

090-281-03

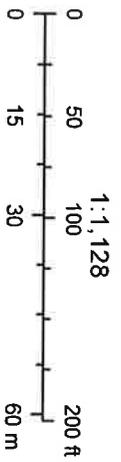


June 13, 2018

polyonLayer

Override 1

APN



Washoe County GIS

This information for illustrative purposes only. Not be used for boundary resolution or location and not intended to be used for measurement, calculation, or delineation.

122-090-29




June 13, 2018

polygonLayer

Override 1

APN

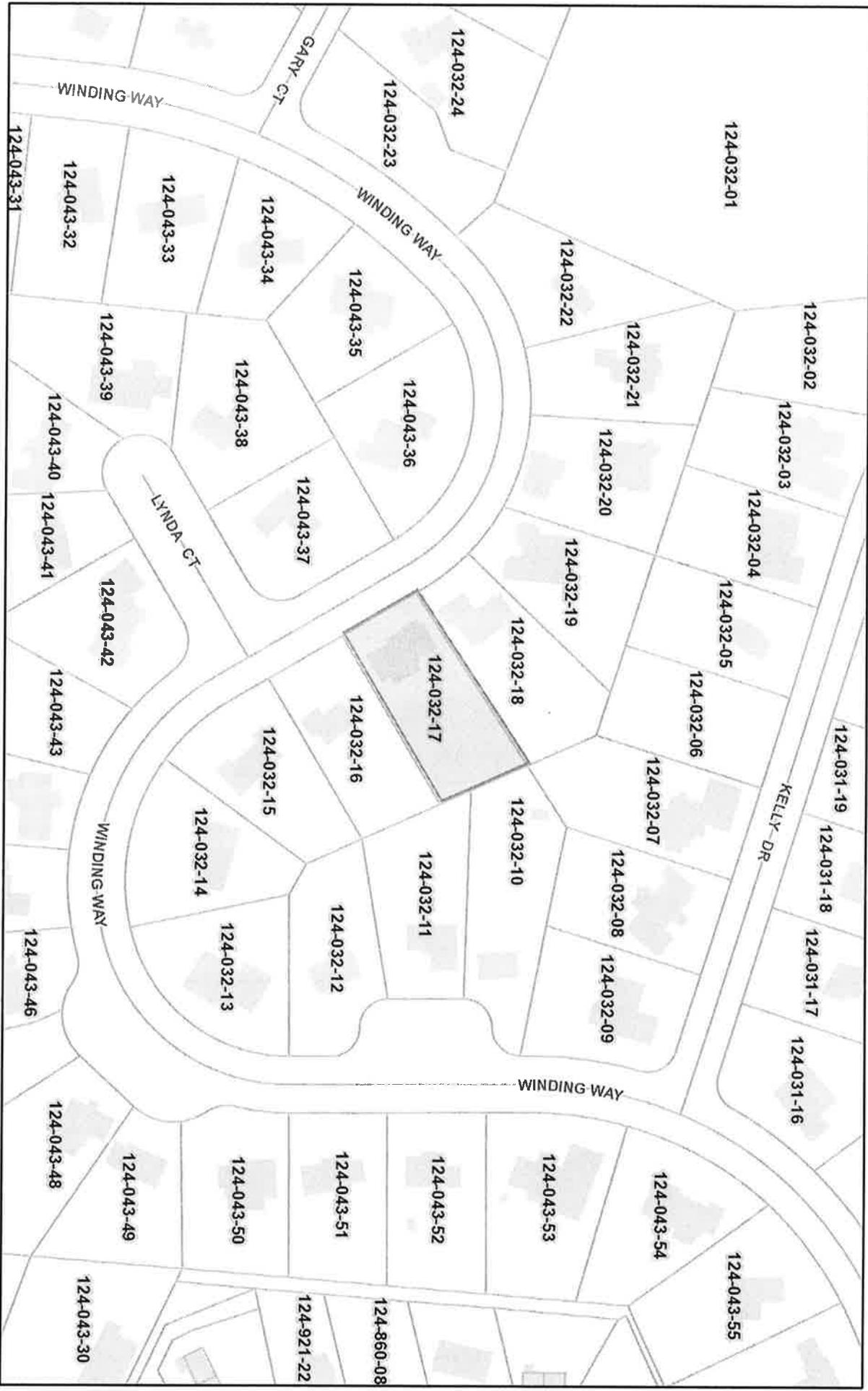


1:564

Washoe County GIS

This information for illustrative purposes only. Not be used for boundary resolution or location and not intended to be used for measurement, calculation, or delineation.

124-032-17




June 13, 2018

polyonLayer


Override 1

APN



This information for illustrative purposes only. Not be used for boundary resolution or location and not intended to be used for measurement, calculation, or delineation.

130-336-02, 130-336-06, 130-336-09

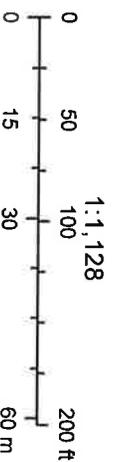


June 13, 2018

polygonLayer


Override 1

APN



Washoe County GIS

130-337-03

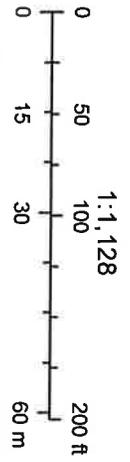


June 25, 2018

polygonLayer

Override 1

APN



Washoe County GIS

This information for illustrative purposes only. Not be used for boundary resolution or location and not intended to be used for measurement, calculation, or delineation.

142-321-62



June 13, 2018

polygonLayer

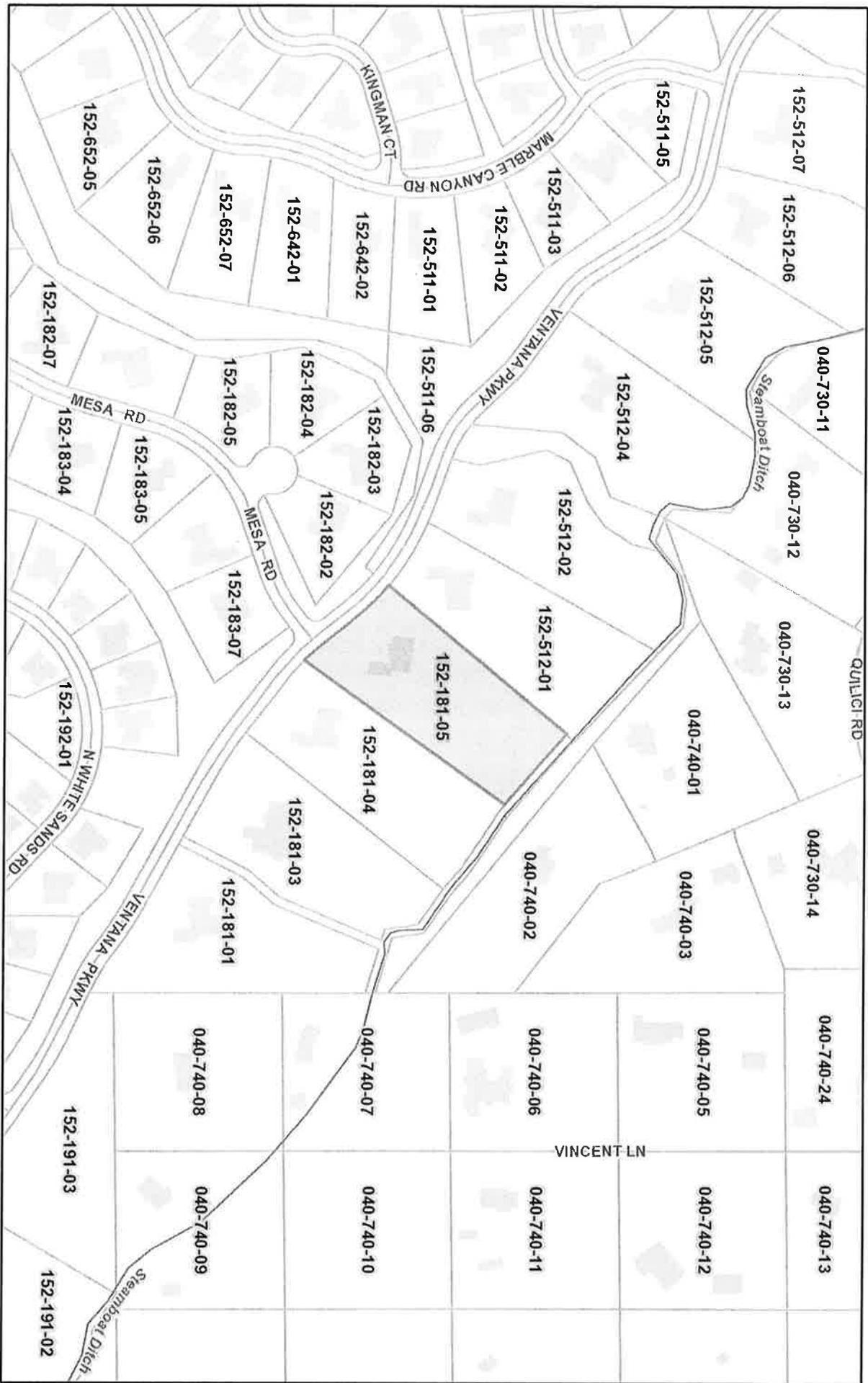
■ Override 1

APN



This information for illustrative purposes only. Not be used for boundary resolution or location and not intended to be used for measurement, calculation, or delineation.

152-181-05

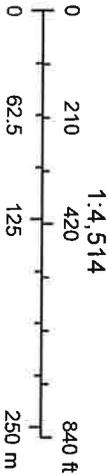


June 13, 2018

polygonLayer

Override 1

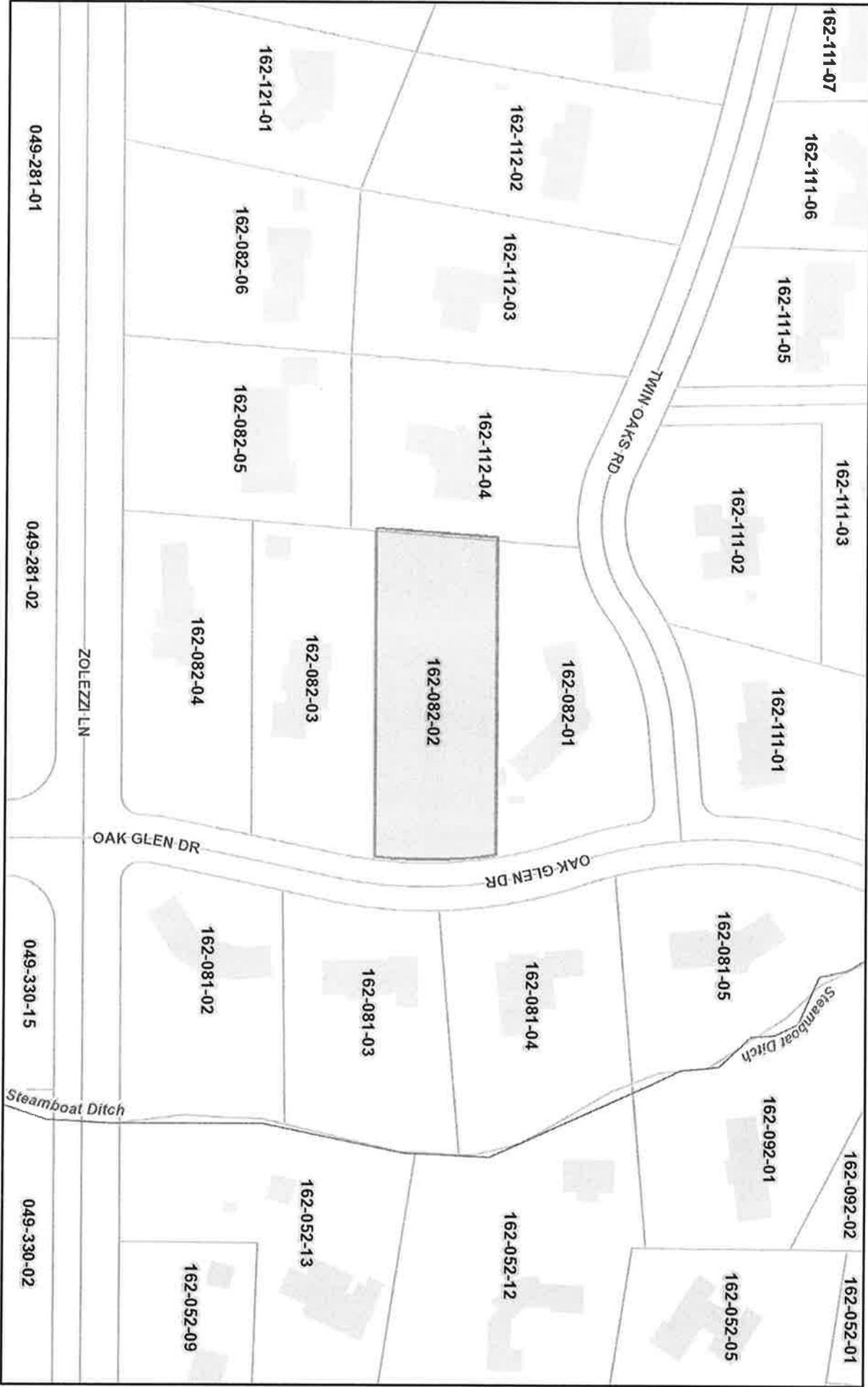
APN



Washoe County GIS

This information for illustrative purposes only. Not be used for boundary resolution or location and not intended to be used for measurement, calculation, or delineation.

162-082-02

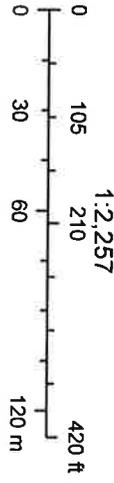


June 13, 2018

polygonLayer

Override 1

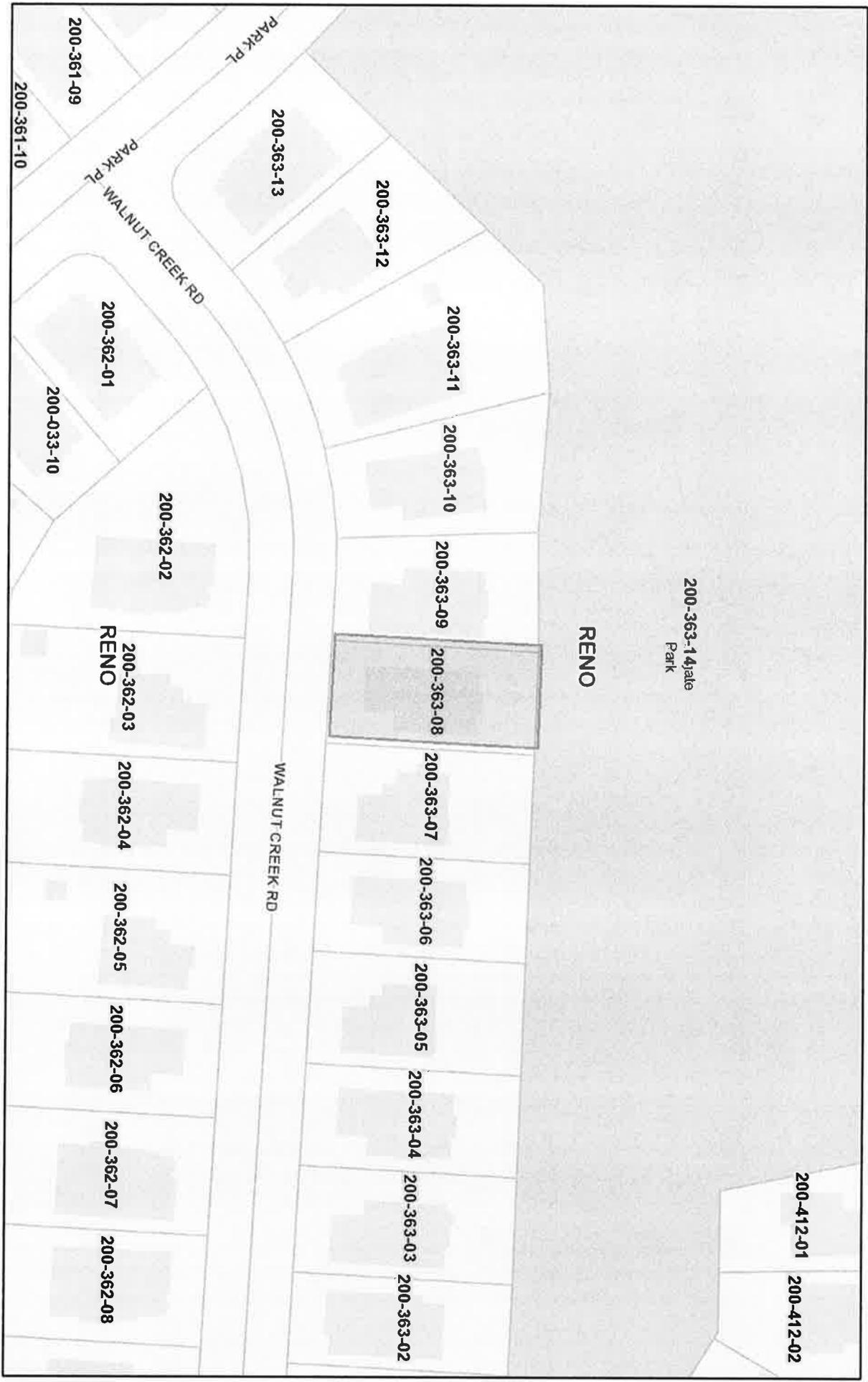
APN



Washoe County GIS

This information for illustrative purposes only. Not be used for boundary resolution or location and not intended to be used for measurement, calculation, or delineation.

200-363-08

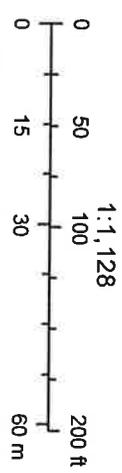


June 13, 2018

polygonLayer

Override 1

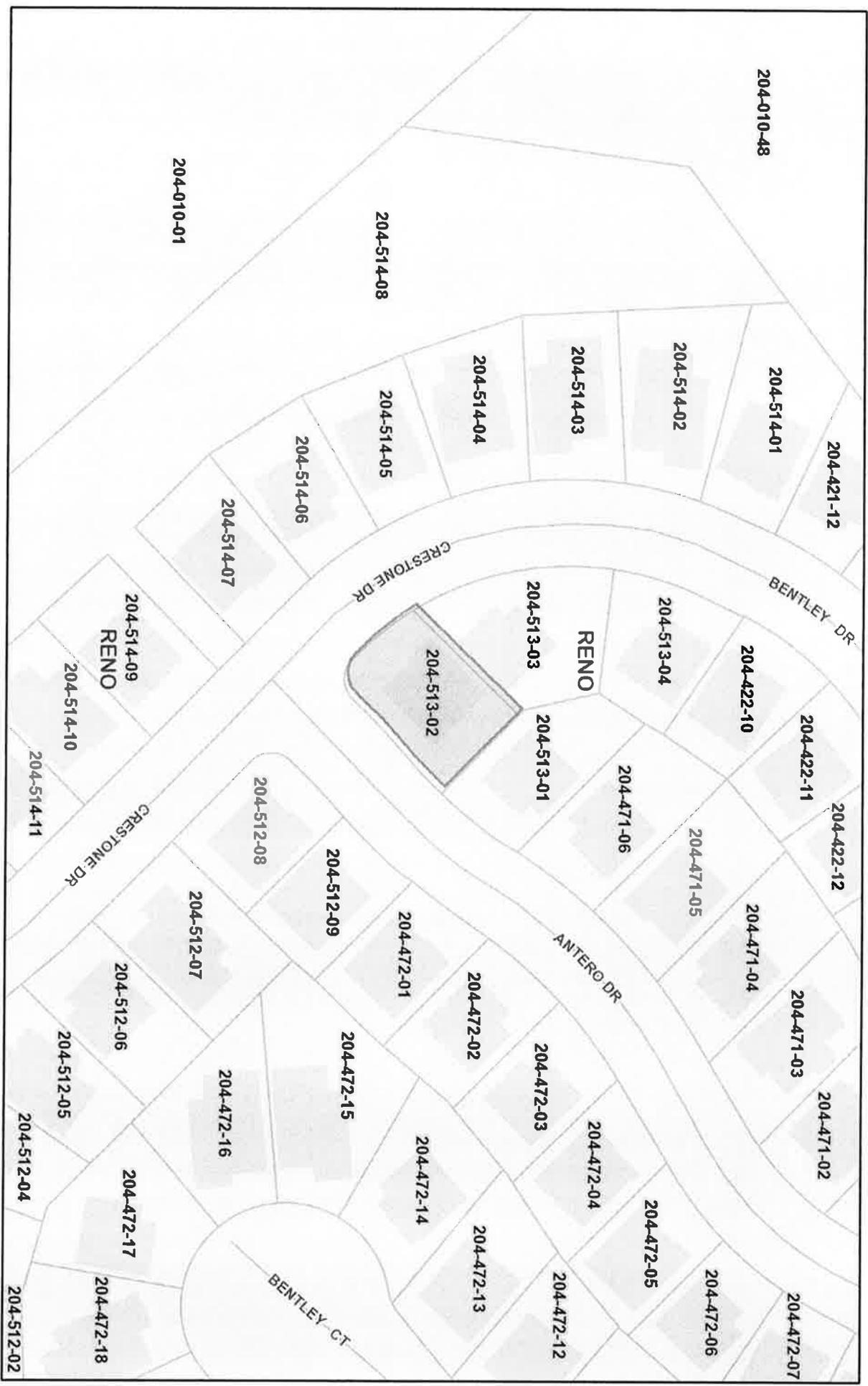
APN



This information for illustrative purposes only. Not be used for boundary resolution or location and not intended to be used for measurement, calculation, or delineation.

Washoe County GIS

204-513-02



June 13, 2018

polygonLayer

Override 1

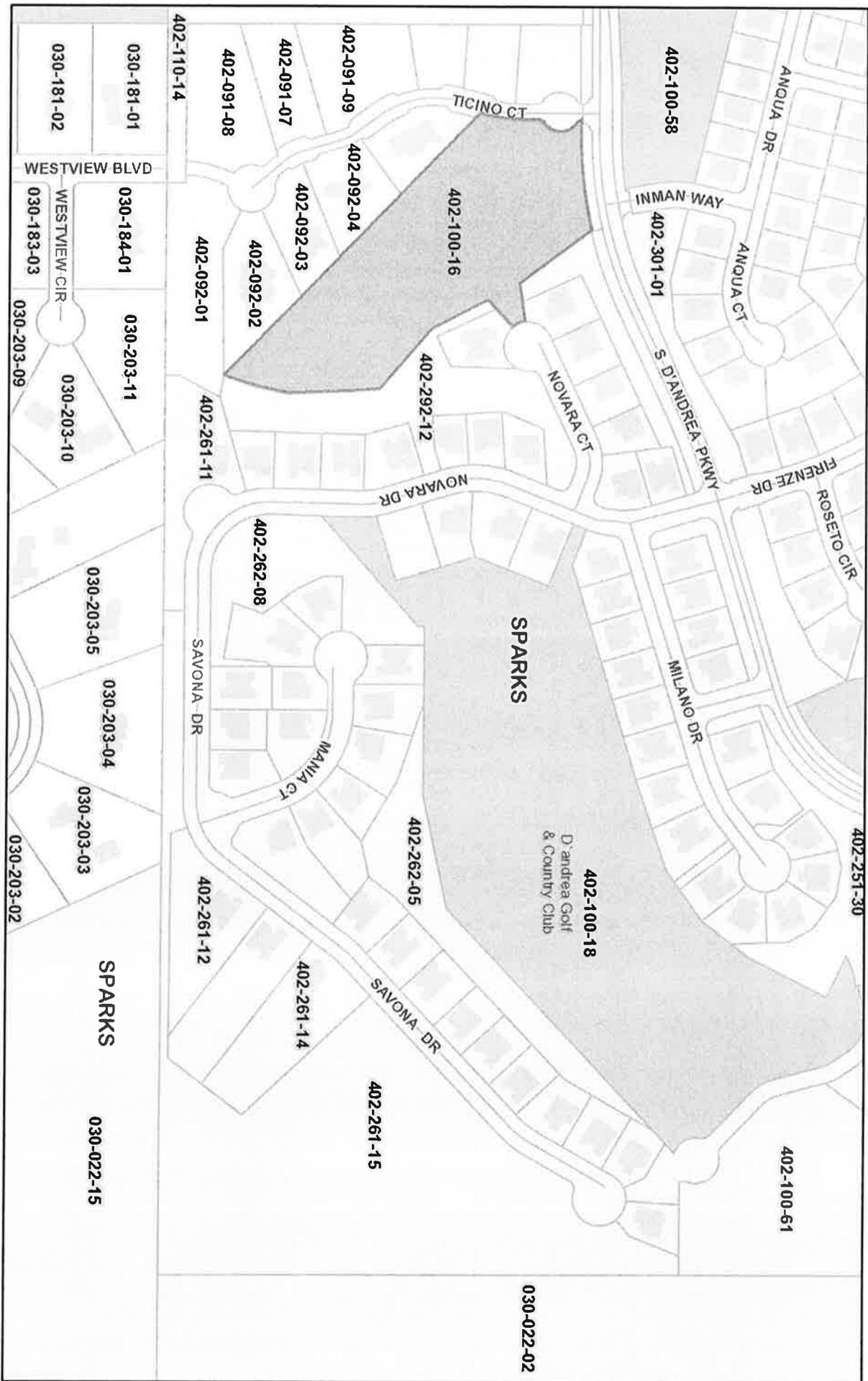
APN



This information for illustrative purposes only. Not be used for boundary resolution or location and not intended to be used for measurement, calculation, or delineation.

Washoe County GIS

402-100-16 & 402-100-18




June 13, 2018

polygonLayer

Override 1

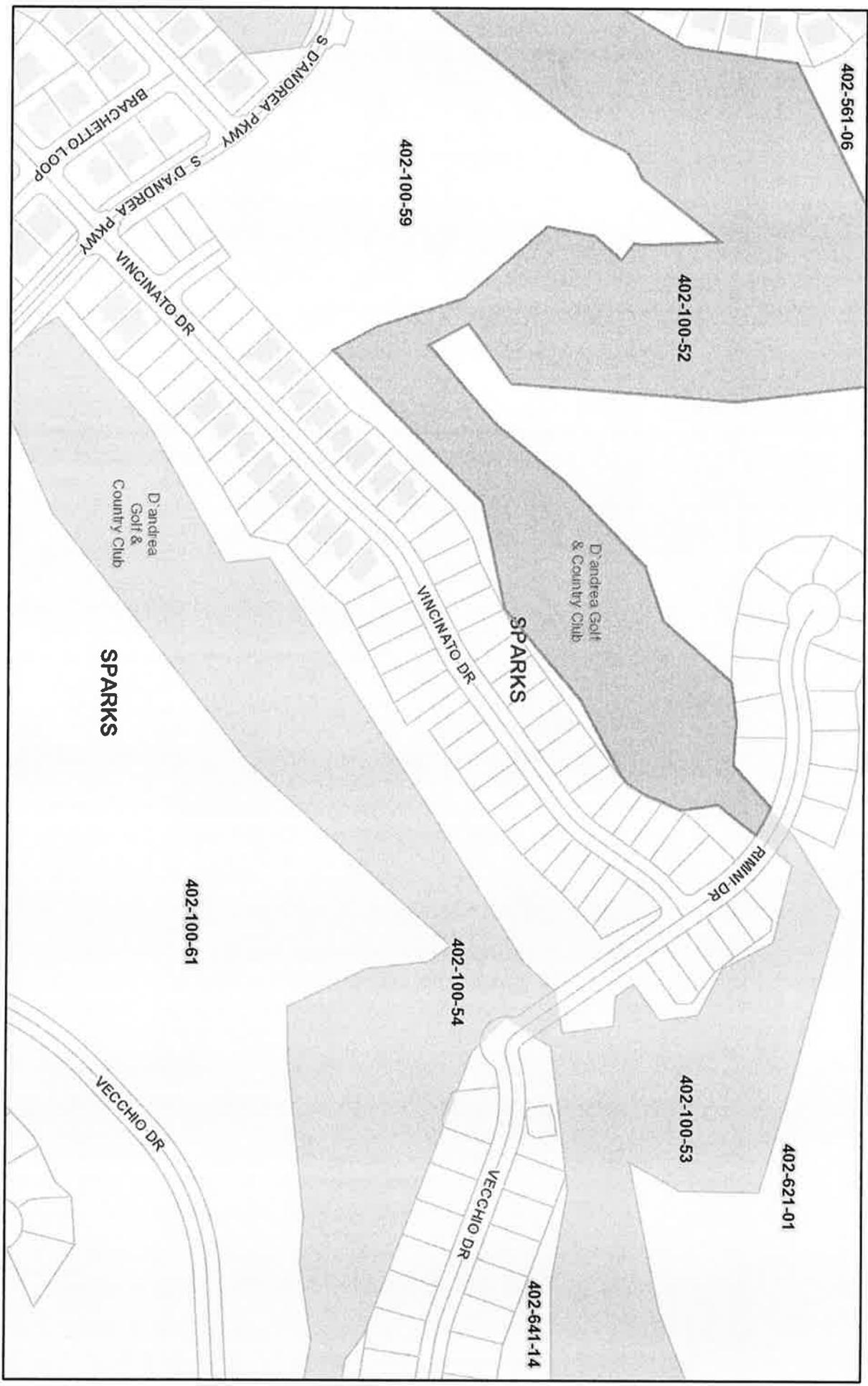
APN



Washoe County GIS

This information for illustrative purposes only. Not be used for boundary resolution or location and not intended to be used for measurement, calculation, or delineation.

402-100-52, 402-100-53 & 402-100-54

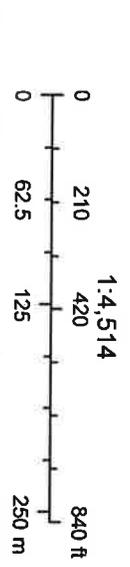


June 13, 2018

polygonLayer

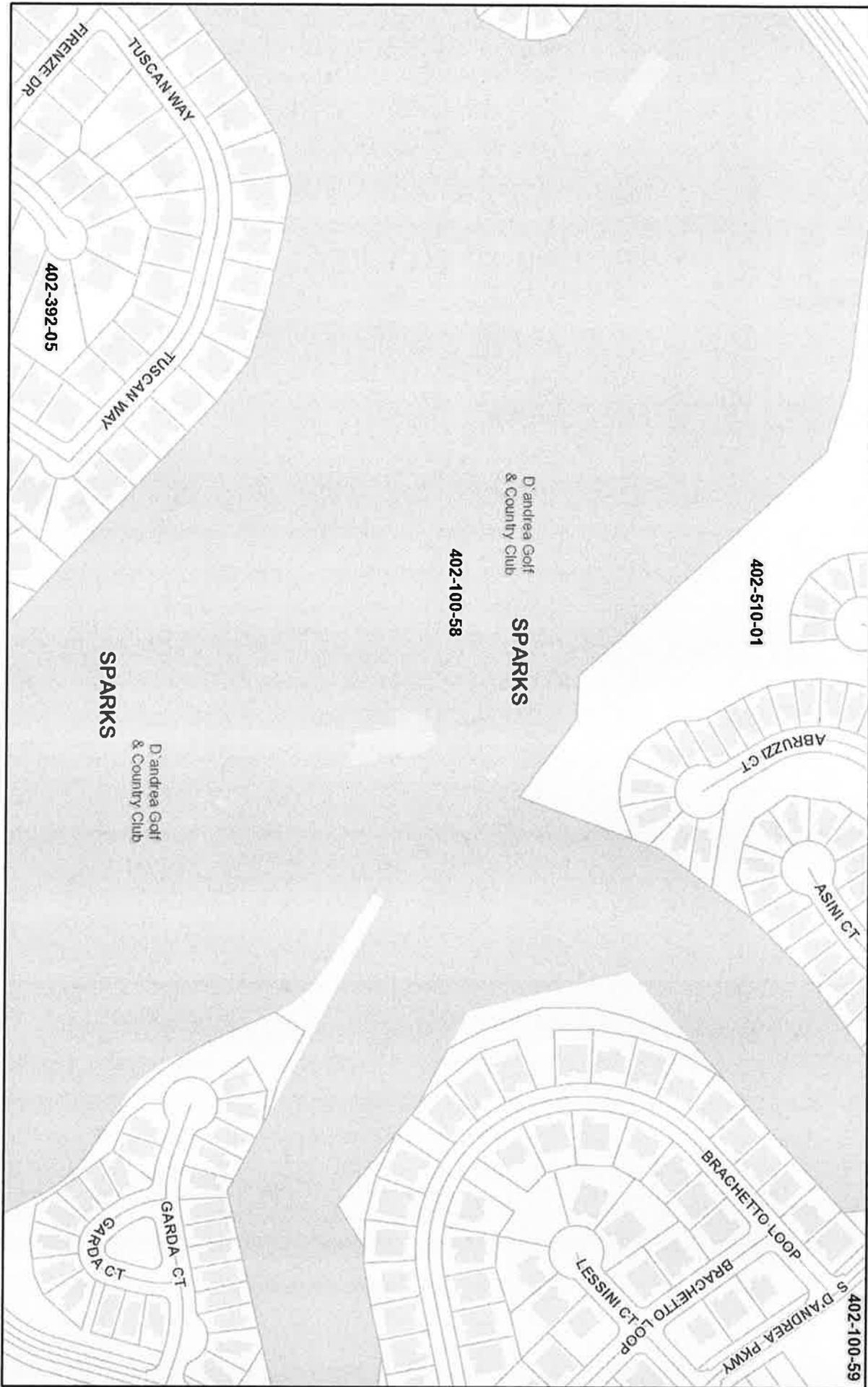
Override 1

APN



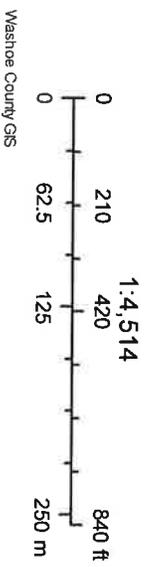
This information for illustrative purposes only. Not be used for boundary resolution or location and not intended to be used for measurement, calculation, or delineation.

402-100-58



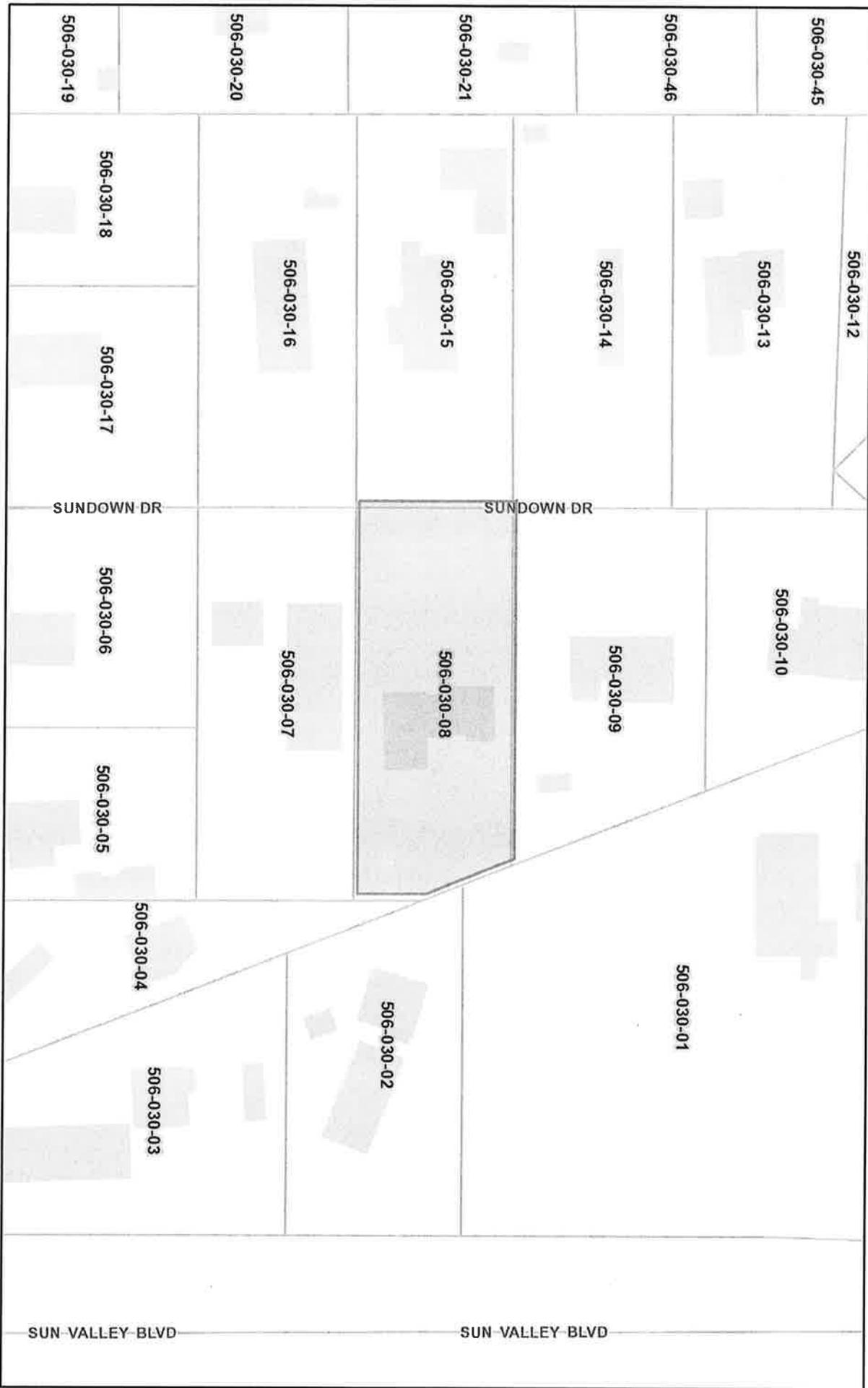
June 13, 2018

APN



This information for illustrative purposes only. Not be used for boundary resolution or location and not intended to be used for measurement, calculation, or delineation.

506-030-08

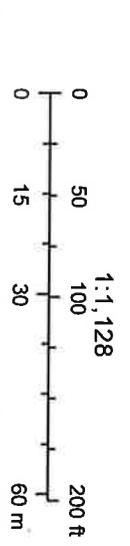


June 13, 2018

polygonLayer

Override 1

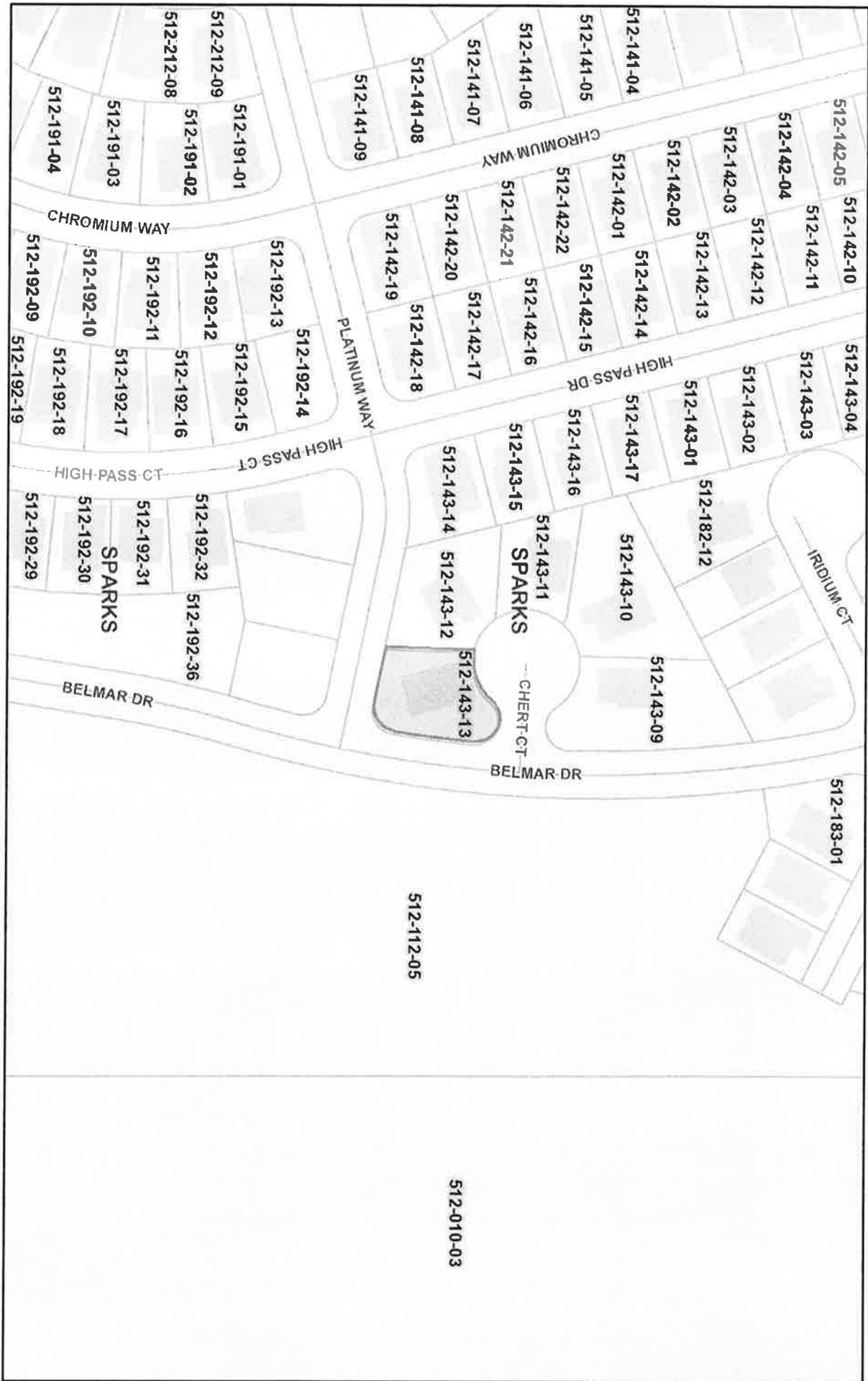
APN



Washoe County GIS

This information for illustrative purposes only. Not be used for boundary resolution or location and not intended to be used for measurement, calculation, or delineation.

512-143-13

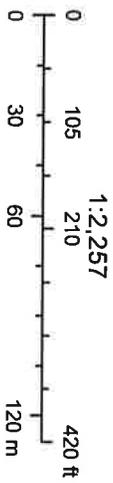


June 13, 2018

polygonLayer

Override 1

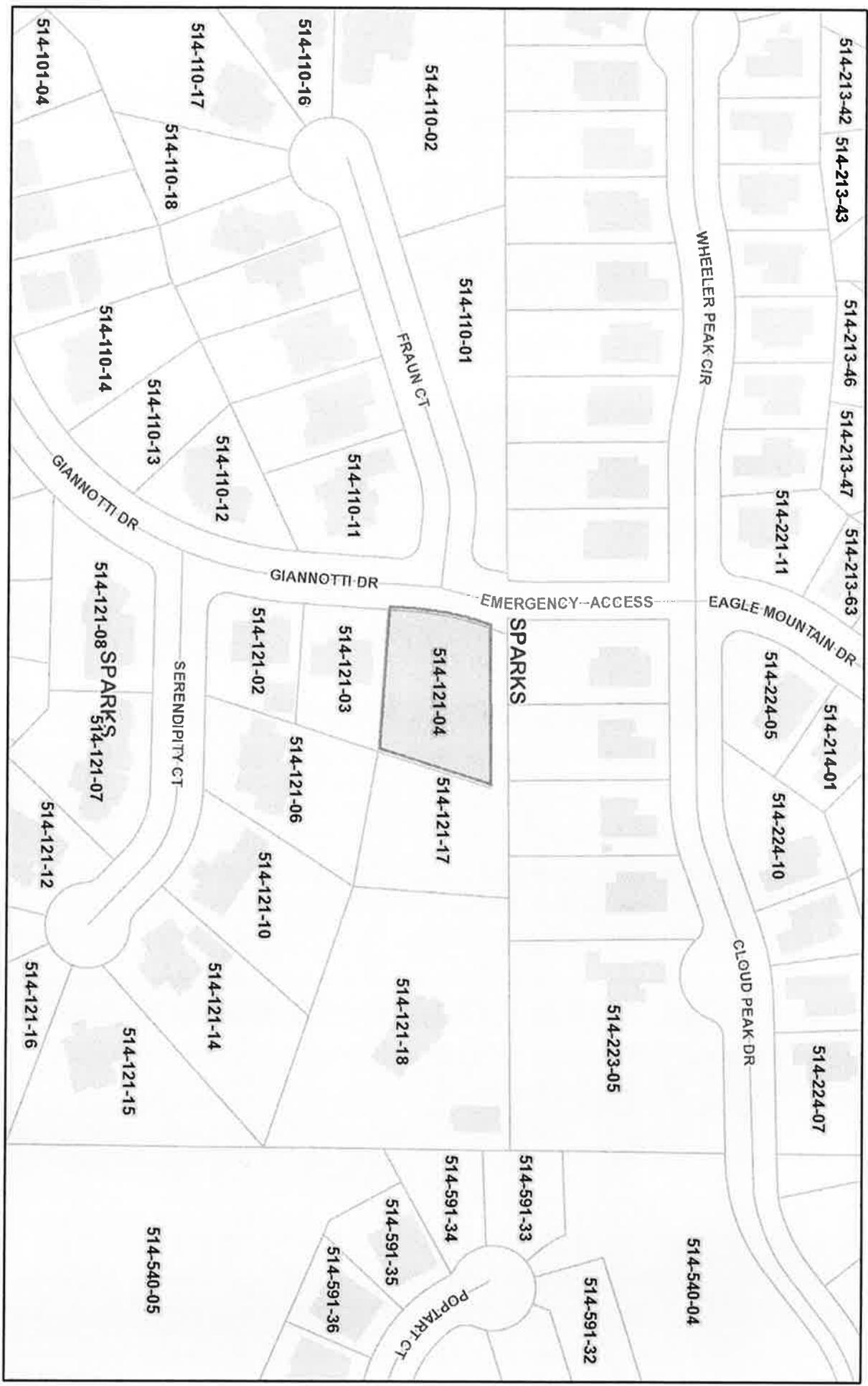
APN



Washoe County GIS

This information for illustrative purposes only. Not be used for boundary resolution or location and not intended to be used for measurement, calculation, or delineation.

514-121-04



June 13, 2018

polygonLayer

Override 1

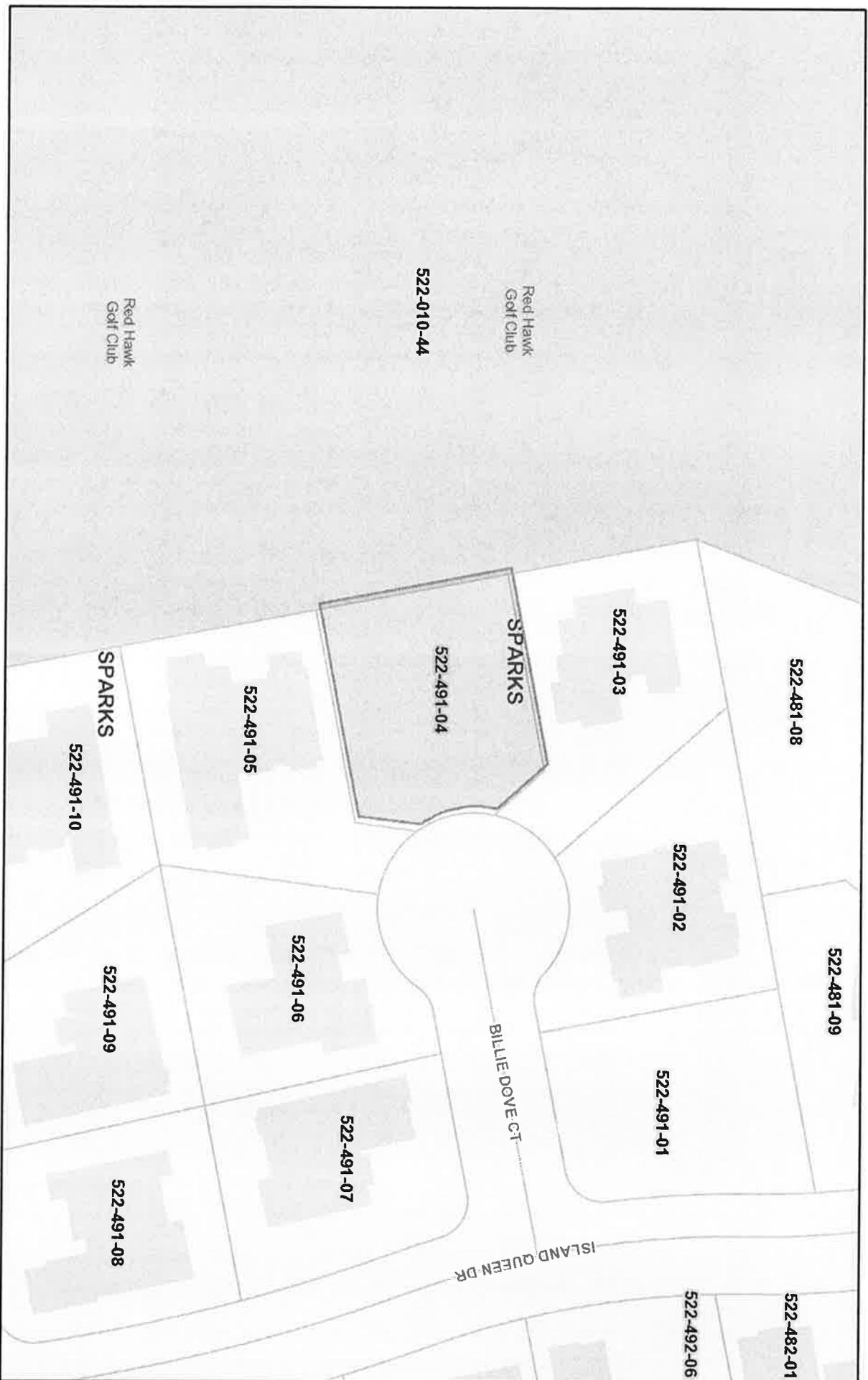
APN



This information for illustrative purposes only. Not be used for boundary resolution or location and not intended to be used for measurement, calculation, or delineation.

Washoe County GIS

522-491-04

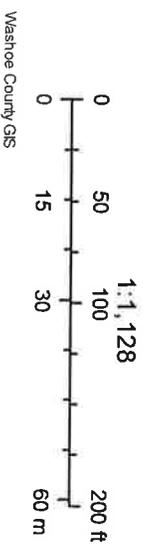


June 13, 2018

polygonLayer

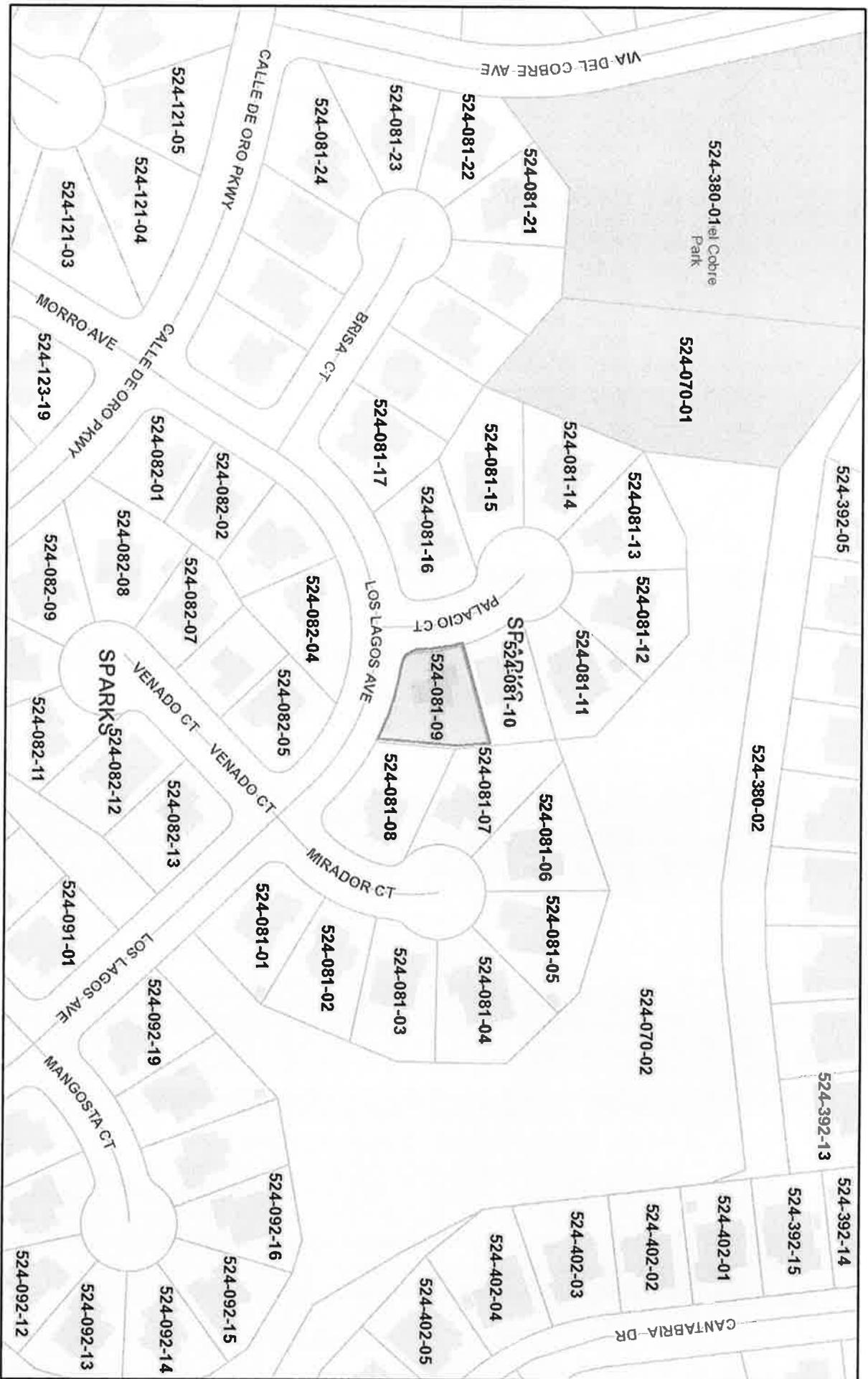
Override 1

APN



This information for illustrative purposes only. Not be used for boundary resolution or location and not intended to be used for measurement, calculation or delineation.

524-081-09



June 13, 2018

polygonLayer

Override 1

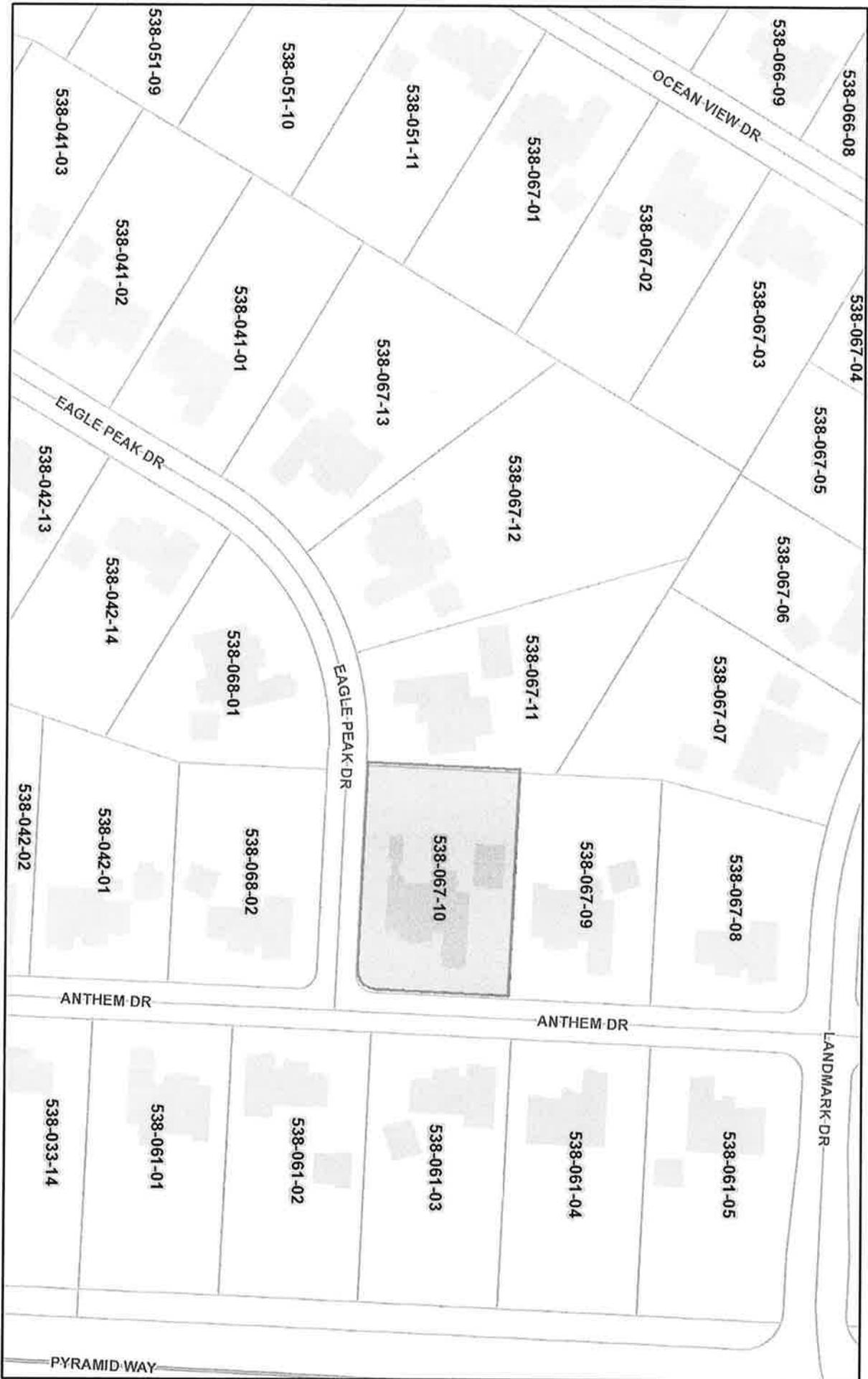
APN



Washoe County GIS

This information for illustrative purposes only. Not be used for boundary resolution or location and not intended to be used for measurement, calculation or delineation.

538-067-10

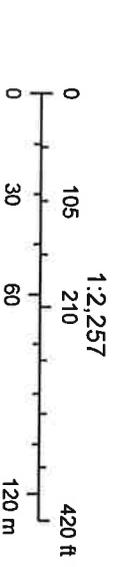


June 13, 2018

polygonLayer

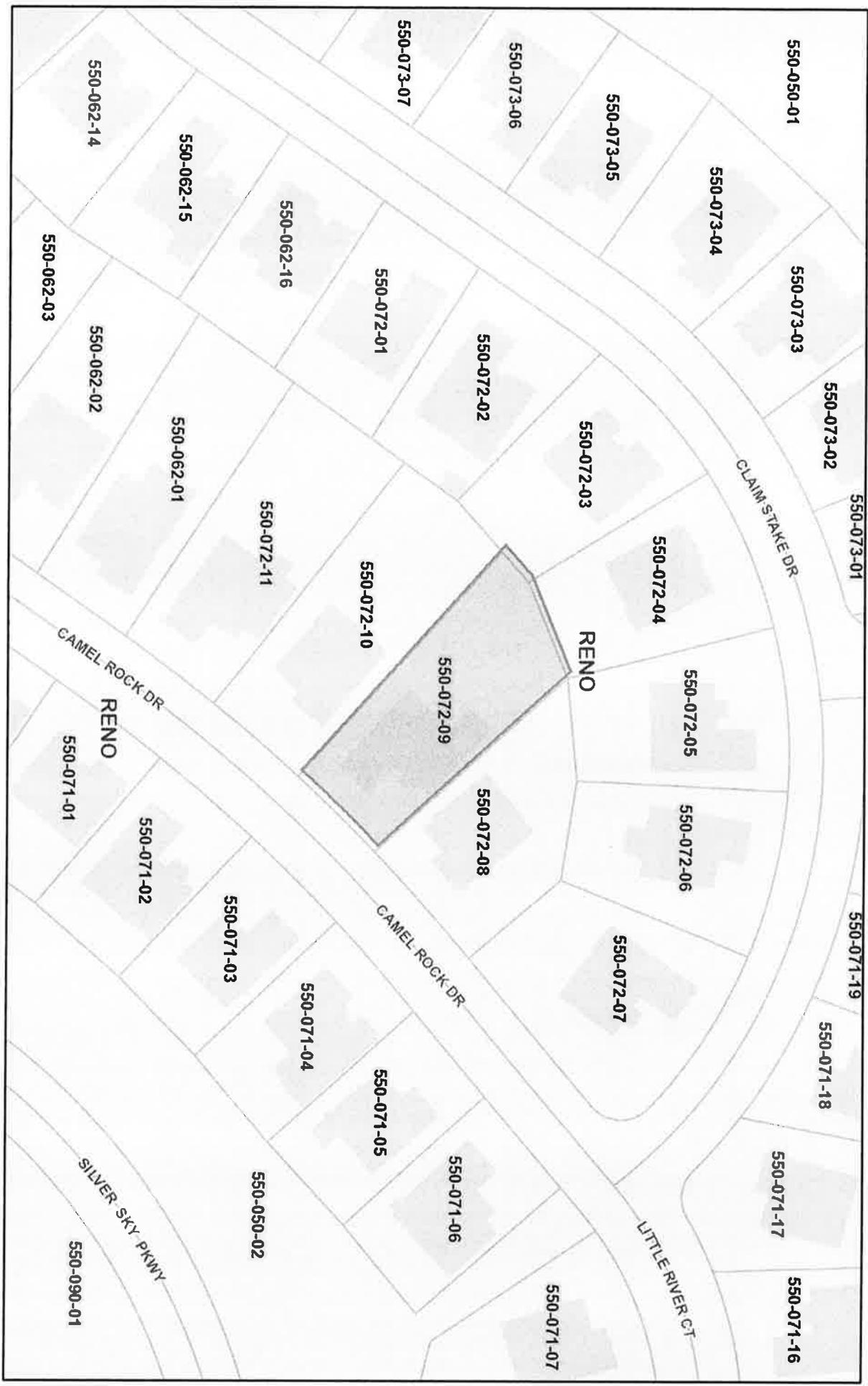
Override 1

APN



This information for illustrative purposes only. Not be used for boundary resolution or location and not intended to be used for measurement, calculation, or delineation.

550-072-09



June 13, 2018

polygonLayer

Override 1

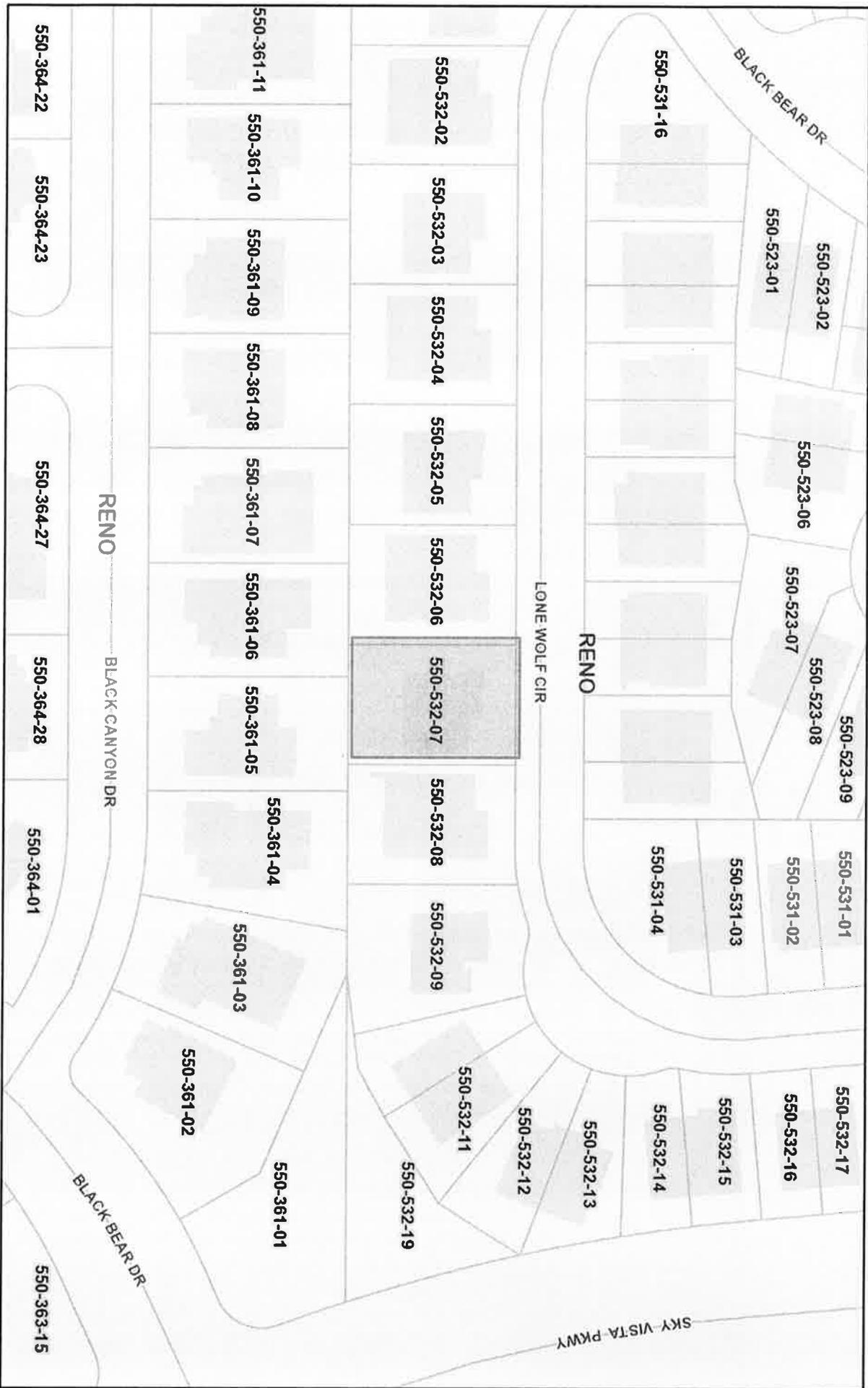
APN



This information for illustrative purposes only. Not be used for boundary resolution or location and not intended to be used for measurement, calculation, or delineation.

Washoe County GIS

550-532-07



June 13, 2018

polygonLayer

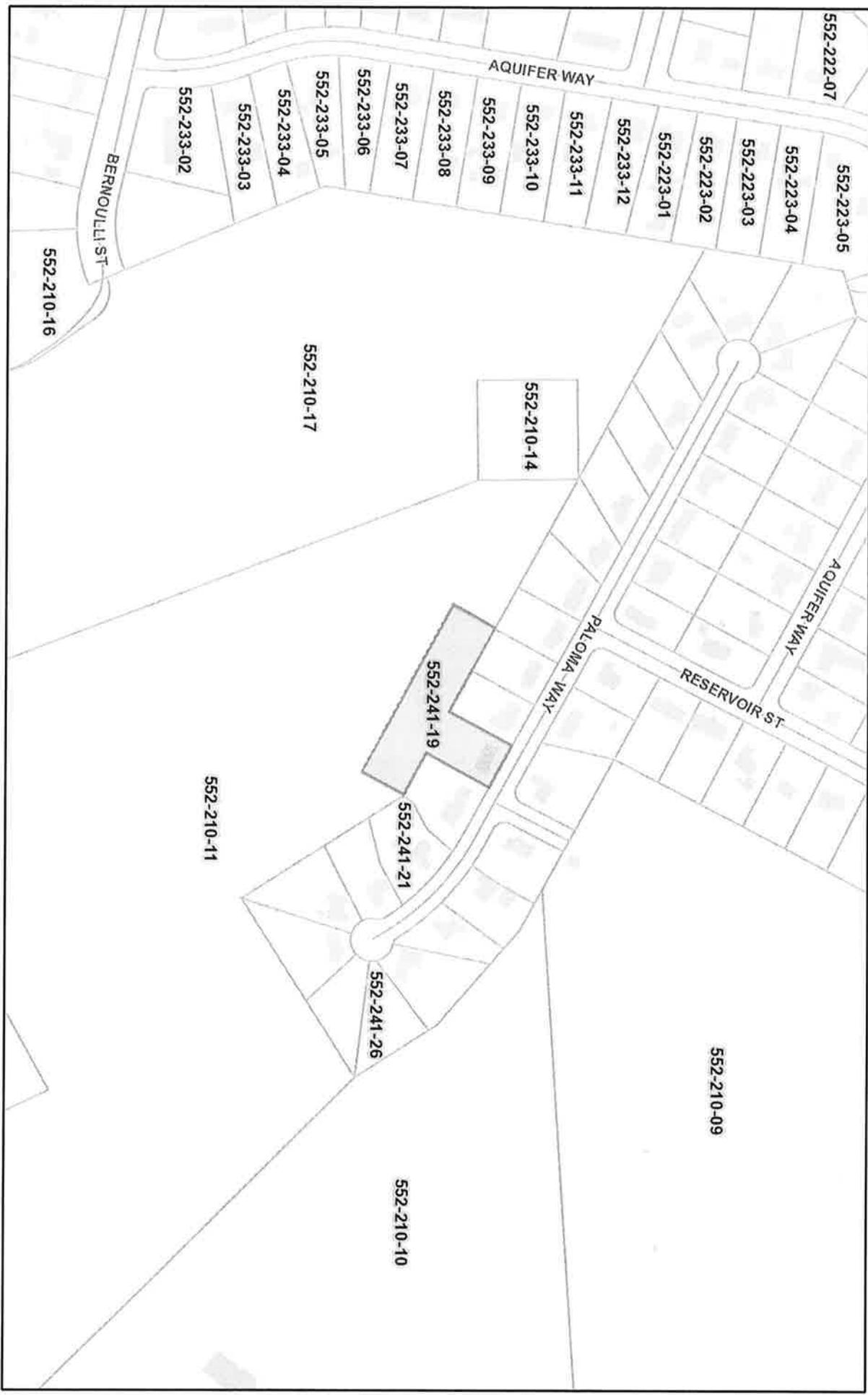
Override 1

APN



Washoe County GIS

552-241-19

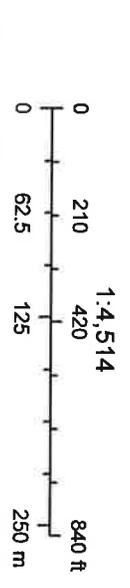


June 13, 2018

polygonLayer

Override 1

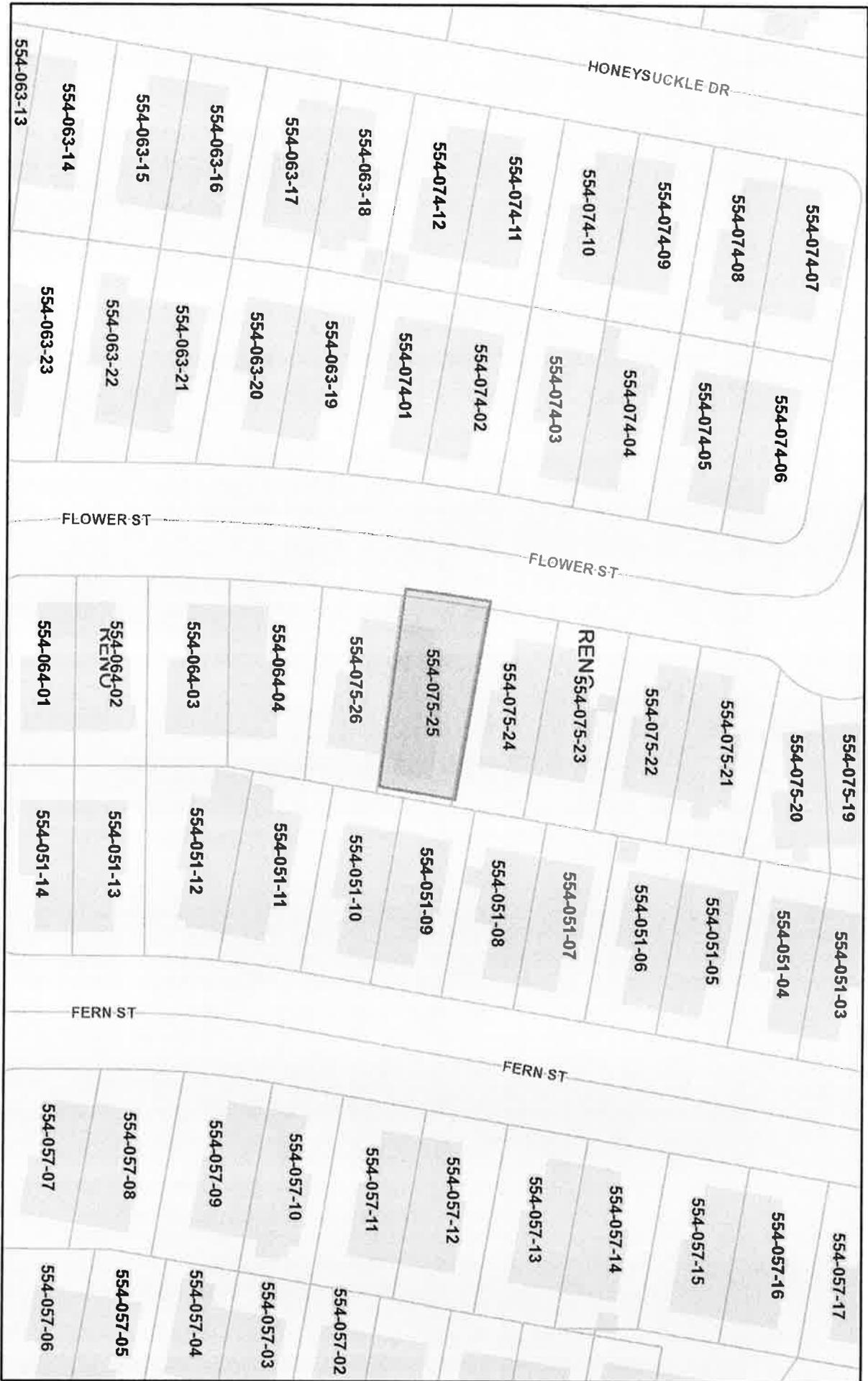
APN



Washoe County GIS

This information for illustrative purposes only. Not be used for boundary resolution or location and not intended to be used for measurement, calculation, or delineation.

554-075-25

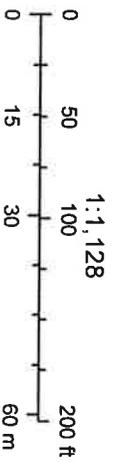


June 13, 2018

polygonLayer

Override 1

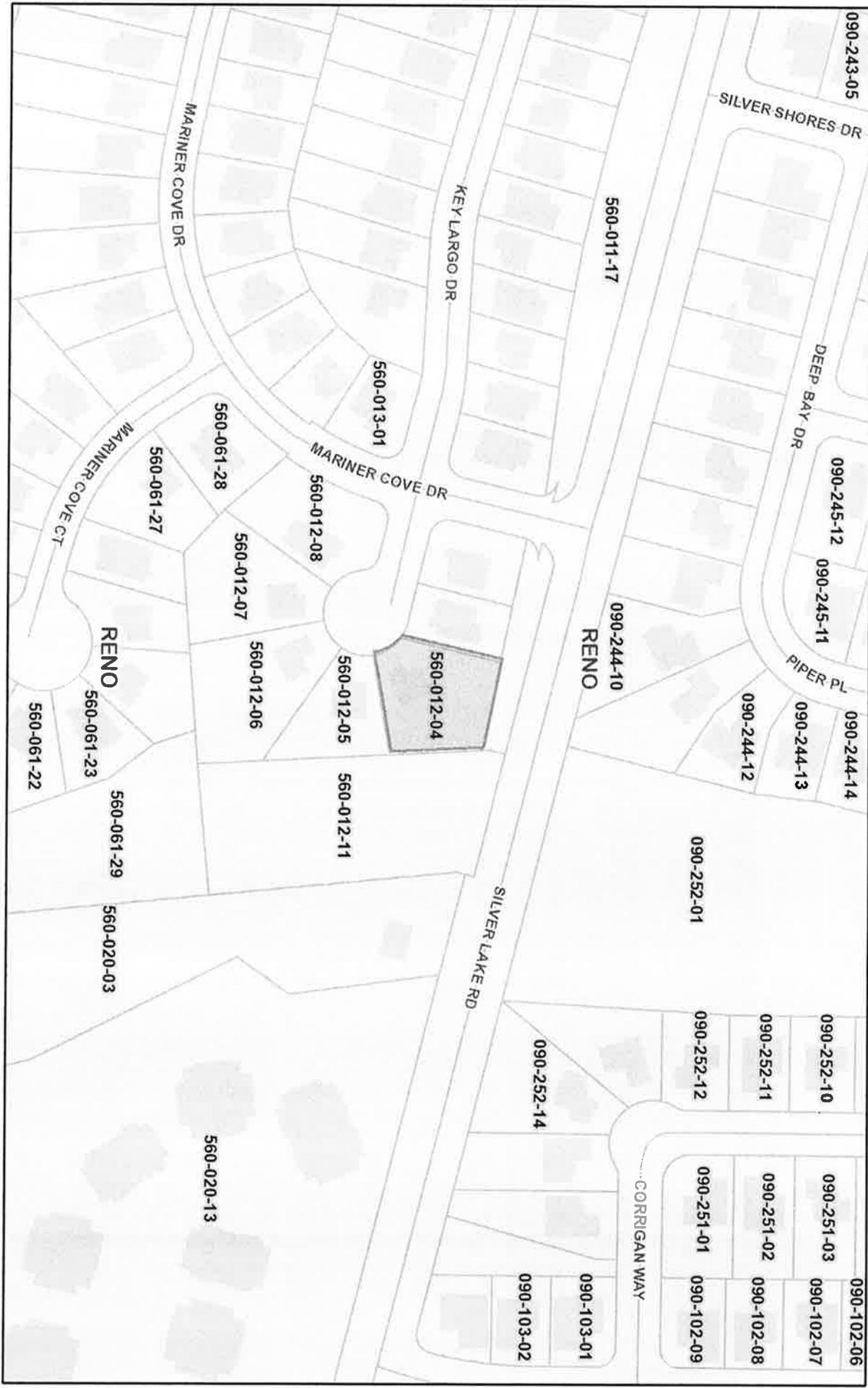
APN



This information for illustrative purposes only. Not be used for boundary resolution or location and not intended to be used for measurement, calculation, or delineation.

Washoe County GIS

560-012-04



June 25, 2018

polygonLayer

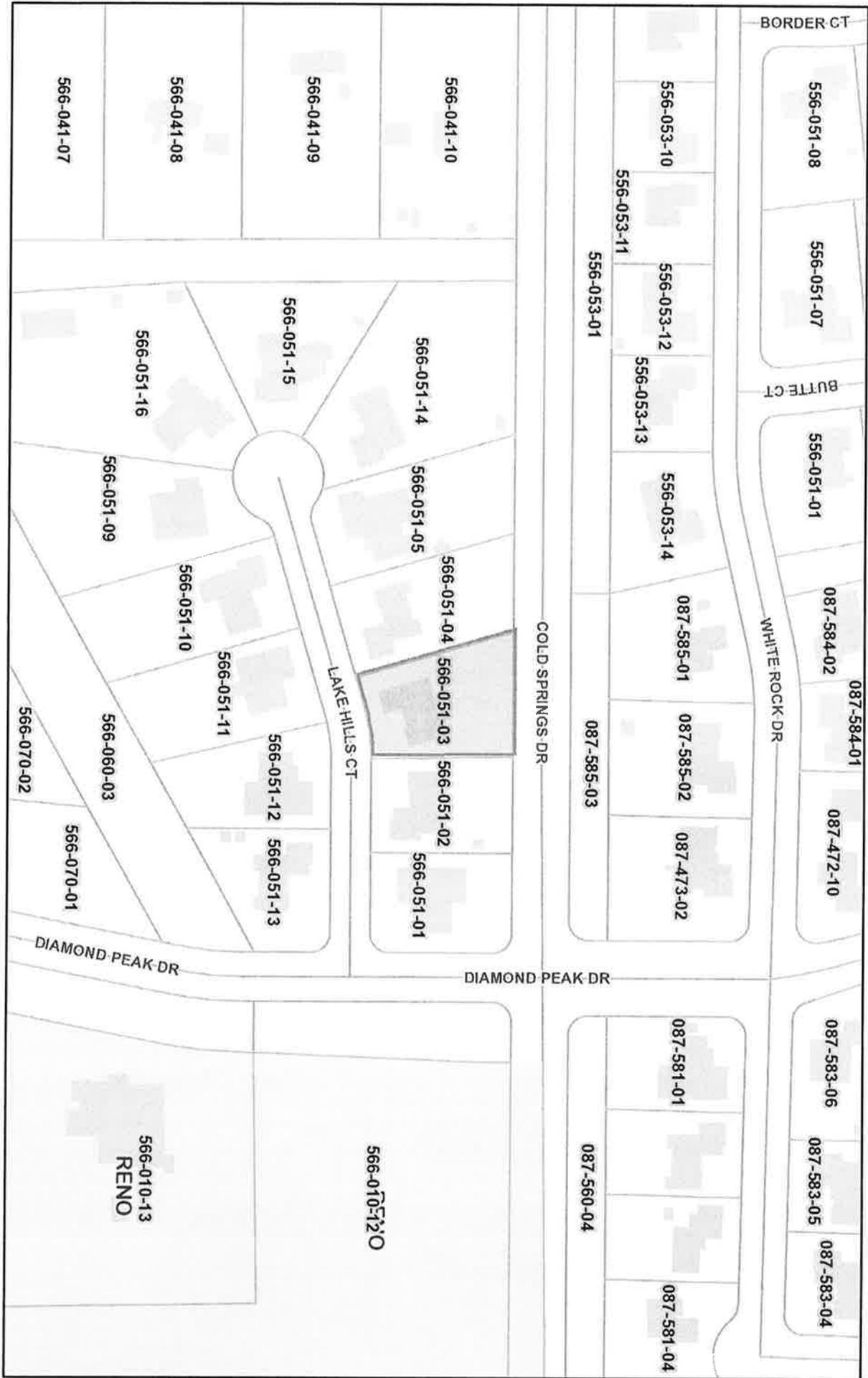
Override 1

APN



This information for illustrative purposes only. Not be used for boundary resolution or location and not intended to be used for measurement, calculation, or delineation.

566-051-03




June 13, 2018

polygonLayer

Override 1

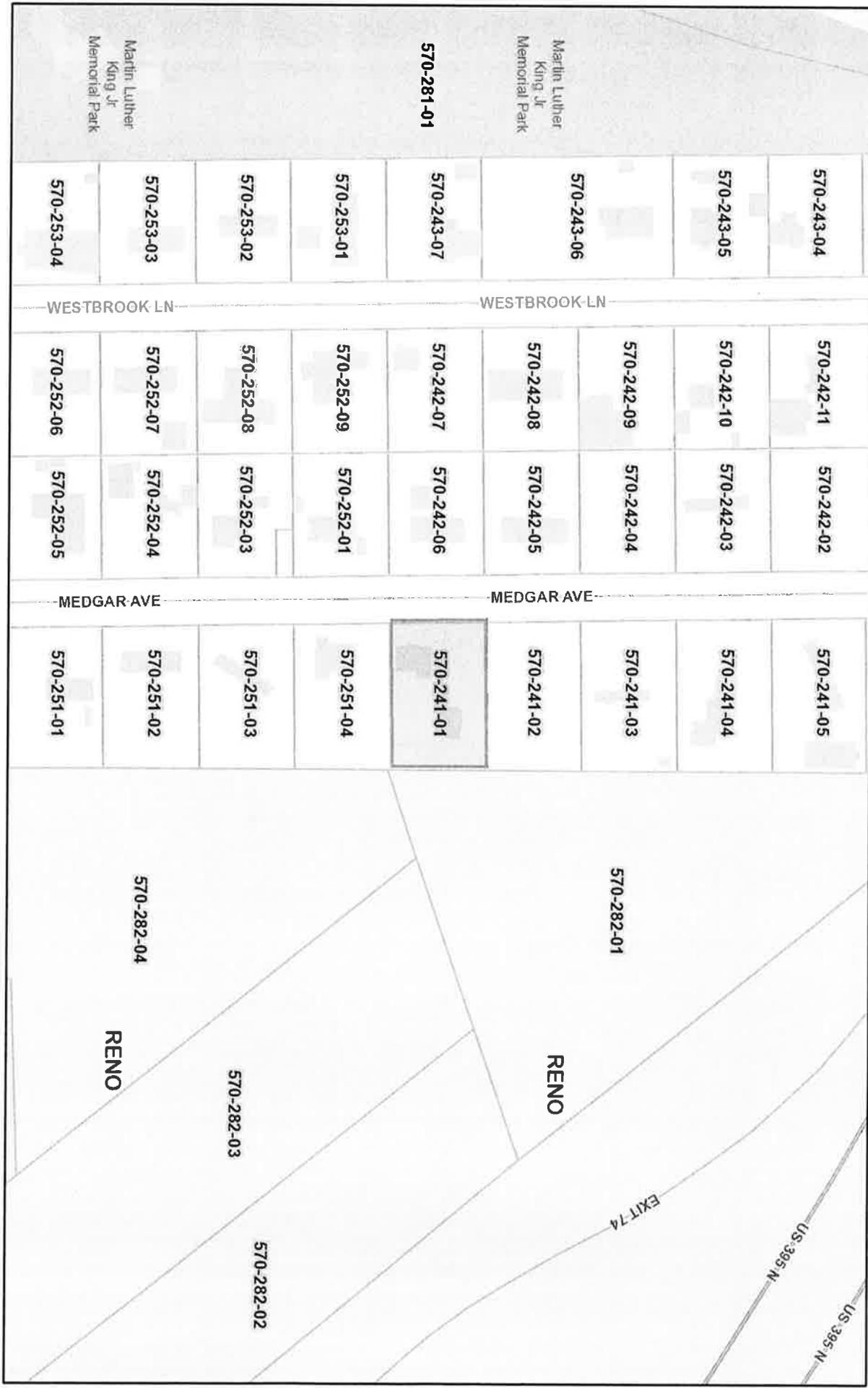
APN



Washoe County GIS

This information for illustrative purposes only. Not be used for boundary resolution or location and not intended to be used for measurement, calculation, or delineation.

570-241-01

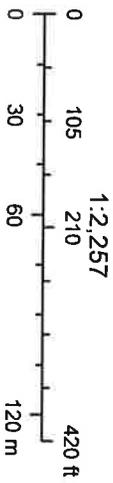


June 25, 2018

polygonLayer

Override 1

APN



Washoe County GIS

This information for illustrative purposes only. Not be used for boundary resolution or location and not intended to be used for measurement, calculation or delineation.